### **Uldaho Law**

## Digital Commons @ Uldaho Law

Idaho Supreme Court Records & Briefs, All

Idaho Supreme Court Records & Briefs

10-19-2017

Valiant Idaho, LLC v. North Idaho Resorts, LLC Clerk's Record v. 67 Dckt. 44583

Follow this and additional works at: https://digitalcommons.law.uidaho.edu/idaho\_supreme\_court\_record\_briefs

### **Recommended Citation**

"Valiant Idaho, LLC v. North Idaho Resorts, LLC Clerk's Record v. 67 Dckt. 44583" (2017). *Idaho Supreme Court Records & Briefs, All.* 7046.

https://digitalcommons.law.uidaho.edu/idaho\_supreme\_court\_record\_briefs/7046

This Court Document is brought to you for free and open access by the Idaho Supreme Court Records & Briefs at Digital Commons @ Uldaho Law. It has been accepted for inclusion in Idaho Supreme Court Records & Briefs, All by an authorized administrator of Digital Commons @ Uldaho Law. For more information, please contact annablaine@uidaho.edu.



IN THE

## **SUPREME COURT**

OF THE

## STATE OF IDAHO

ISC #44583, 44584, 44585 Bonner #CV2009-1810

## Valiant Idaho, LLC

Cross-Claimant/Respondent

VS.

# North Idaho Resorts JV, LLC VP Incorporated

Cross-Defendants/Appellants


### CLERK'S RECORD ON APPEAL

Appealed from the District Court of the First Judicial District of the State of Idaho, in and for the County of Bonner

Richard L. Stacey
Jeff R. Sykes
Chad M. Nicholson
827 East Park Boulevard, Suite 201
Boise, Idaho 83712
Attorneys for Respondents

Gary A. Finney 120 East Lake Street, Suite 317 Sandpoint, Idaho 83864 Attorney for Appellant JV

Daniel M. Keyes Susan P. Weeks 1626 Lincoln Way Coeur d'Alene, Idaho 83814 Attorneys for Appellants VP and North Idaho Resorts



### **VOLUME LXVII**

44583

### TABLE OF CONTENTS

Title Page	Vol. I - 1
Clerk's Record on Appeal.	Vol. I - 2
Table of Contents	Vol. I - 3
Index	Vol. I - 34
ROA Report for Case CV2009-1810 – printed May 10, 2017	Vol. I - 65
Supreme Court Order re: 44583 - Consolidating Appeal nos. 44583, 44584 and 44585 - filed 11/04/2016	5Vol. I - 166
Supreme Court Order re: 44584 - Consolidating Appeal nos. 44583, 44584 and 44585 - filed 11/04/2016	5Vol. I - 168
$Supreme\ Court\ Order\ re:\ 44585\ -\ Consolidating\ Appeal\ nos.\ 44583,\ 44584\ and\ 44585\ -\ filed\ 11/04/2016,\ 11/$	5Vol. I - 170
Complaint – filed 10/13/2009	Vol. I - 172
Acknowledgment of Service of Summons and Complaint (VP Inc.) – filed 04/07/2010	Vol. I - 197
Acknowledgment of Service of Summons and Complaint (North Idaho Resorts, LLC) - filed 04/07/2010	Vol. II - 199
Special Appearance on Behalf of Defendant Pensco Trust Co., Custodian FBO Barney Ng - filed 05/24/2	2010 Vol. II - 201
Answer, Counterclaims, Cross-claims and Third Party Complaint of Defendant ACI Northwest, Inc. – fil - 204	ed 08/09/2010Vol. II
Special Appearance on Behalf of Defendant Mortgage Fund '08, LLC – filed 10/05/2010	Vol. II - 228
Notice of Appearance – filed 10/14/2010	Vol. II - 233
Reply by R.E. Loans, LLC to Cross-claim by ACI Northwest, Inc. – filed 02/04/2011	Vol. II - 237
Affidavit of Service – filed 03/11/2011	Vol. II - 244
R.E. Loans, LLC's Answer to Complaint – filed 04/21/2011	Vol. II - 245
Order Granting Leave for Withdrawal of Attorney – filed 05/18/2011	Vol. II - 260
Substitution of Counsel – filed 08/29/2011	Vol. II - 264
Administrative Order – filed 09/27/2011	Vol. II - 267
Stay Order (R.E. Loans, LLC) - filed 09/29/2011	Vol. II - 275
Stay Order (Mortgage Fund '08, LLC) – filed 09/29/2011	Vol. II - 284
Notice of Appearance – filed 09/29/2011	Vol. II - 290
Assignment of District Court Cases – filed 11/15/2011	Vol. II - 295
Wells Fargo's Motion to Dismiss with Prejudice – filed 01/23/2012	Vol. II - 298

Affidavit of Stanley J. Tharp in Support of Defendant Wells Fargo's Motion to Dismiss with Prejudice – fil	
Order Granting Defendant Wells Fargo's Motion to Dismiss with Prejudice – filed 03/16/2012	Vol. II - 312
R.E. Loans, LLC's Request to Lift the Automatic Stay – filed 06/28/2012	Vol. II - 317
Order Granting R.E. Loans, LLC's Request to Lift Automatic Stay - filed 08/24/2012	Vol. II - 325
Order Dismissing all Claims with Prejudice against Interstate Concrete and Asphalt Company - filed 09/13	/2012Vol. II - 330
R.E. Loans, LLC's Motion to Lift Automatic Stay (Mortgage Fund '08 LLC) – filed 06/26/2013	Vol. II - 336
Memorandum in Support of R.E. Loans, LLC's Motion to Lift Automatic Stay (Mortgage Fund '08 LLC) –	
Affidavit of Richard L. Stacey in Support of R.E. Loans, LLC's Motion to Lift Automatic Stay – filed 06/20 343	6/2013Vol. III -
R.E. Loans, LLC's Motion for Entry of Default (Genesis Golf Builders) – filed 08/12/2013	Vol. III - 362
Affidavit of Richard L. Stacey in Support of R.E. Loans, LLC's Motion for Entry of Default (Genesis Golf 08/12/2013	
Order Granting R.E. Loans, LLC's Motion to Lift Automatic Stay (Mortgage Fund '08 LLC) - filed 08/12/2	2013 Vol. III - 374
R.C. Worst & Company, Inc.'s Motion for Entry of Default (Genesis Golf Builders) - filed 08/14/2013	Vol. III - 378
Default Judgment (Genesis Golf Builders) – filed 08/15/2013	Vol. III - 383
Order for Entry of Default (Genesis Golf Builders) – filed 08/15/2013	Vol. III - 386
Clerk's Entry of Default (Genesis Golf Builders) – filed 08/15/2013	Vol. III - 389
Order for Entry of Default (Genesis Golf Builders, Inc.) – filed 08/29/2013	Vol. III - 392
Clerk's Entry of Default (Genesis Golf Builders, Inc.) – filed 08/29/2013	Vol. III - 397
Default Judgment (Genesis Golf Builders) – filed 08/29/2013	Vol. III - 402
North Idaho Resorts, LLC's Motion for Entry of Default (Genesis Golf Builders) - filed 10/25/2013	Vol. III - 407
Affidavit of Susan P. Weeks in Support of North Idaho Resorts, LLC's Motion for Entry of Default (Genesi filed 10/25/2013	•
Order for Entry of Default (Genesis Golf Builders) – filed 11/01/2013	/ol. III - 423
Default Judgment (Genesis Golf Builders) – filed 11/01/2013	/ol. III - 428
Clerk's Entry of Default (Genesis Golf Builders) – filed 11/01/2013	/ol. III - 433
R.E. Loans, LLC's Motion for Summary Judgment Against Cross-Claimant ACI Northwest, Inc. – filed 04/2438	29/2014 Vol. III -
R.E. Loans, LLC's Memorandum in Support of its Motion for Summary Judgment Against Cross-claimant Inc. – filed 04/29/2014	

ACI Northwest, Inc. – filed 04/29/2014
R.E. Loans, LLC's Motion for Summary Judgment Against Cross-Claimant R.C. Worst & Company, Inc. – filed 04/29/2014
R.E. Loans, LLC's Memorandum in Support of its Motion for Summary Judgment Against Cross-claimant R.C. Worst & Company, Inc. – filed 04/29/2014
Declaration of Richard L. Stacey in Support of R.E. Loans, LLC's Motion for Summary Judgment Against Cross-claimant R.C. Worst & Company, Inc. – filed 04/29/2014
Affidavit of Farley Dakan in Support of R.E. Loans, LLC's Motions for Summary Judgment - filed 04/29/2014Vol. IV - 532
Affidavit of Charles Reeves in Support of R.E. Loans, LLC's Motions for Summary Judgment – filed 04/29/2014Vol. V - 551
Order Dismissing R.C. Worst & Company, and All Claims, Counterclaims, and Cross Claims thereof Pursuant to Oral Offer of Resolution Advanced to the Court on May 28, 2014 – filed 06/02/2014
Notice of Change of Firm Affiliation – filed 07/18/2014
Findings re: R.E. Loans, LLC's Motions for Summary Judgment Against ACI Northwest, Inc. – filed 07/21/2014 Vol. V - 647
Judgment – filed 07/21/2014
Motion to Substitute Valiant Idaho, LLC in Place of R.E. Loans, LLC as the Real Party in Interest – filed 07/21/2014Vol. V - 656
Declaration of Richard L. Stacey in Support of Motion to Substitute Valiant, Idaho LLC in Place of R.E. Loans, LLC as the Real Party in Interest – filed 07/21/2014Vol. V - 674
Order Substituting Valiant Idaho, LLC in Place of R.E. Loans, LLC as the Real Party in Interest – filed 08/07/2014 Vol. V - 667
Motion to Substitute Valiant Idaho, LLC in Place of Wells Fargo Capital Finance, LLC as the Real Party in Interest – filed 08/18/2014
Declaration of Richard L. Stacey in Support of Motion to Substitute Valiant Idaho, LLC in Place of Wells Fargo Capital Finance, LLC as the Real Party in Interest – filed 08/18/2014
Valiant Idaho, LLC's Counterclaim, Cross-claim and Third Party Complaint for Judicial Foreclosure – filed 08/19/2014Vol. VI - 739
Summons on Third Party Complaint brought by Third Party Plaintiff Valiant Idaho, LLC [Pend Oreille Bonner Development Holdings, Inc.] – filed 09/03/2014Vol. VI - 768
Defendant North Idaho Resorts, LLC's Motion to Substitute Valiant Idaho, LLC in Place of Wells Fargo Capital Finance, LLC as the Real Party in Interest – filed 09/04/2014
Valiant Idaho, LLC's Notice of Intent to Take Default – filed 09/10/2014
Order Substituting Valiant Idaho, LLC in Place of Wells Fargo Capital Finance, LLC as the Real Party in Interest – filed 09/12/2014

JV, LLC's Special Appearance Contesting Jurisdiction; and JV, LLC's Answer to Complaint; and JV, LL Valiant Idaho, LLC's Counterclaim, Cross-claim and Third Party Complaint for Judicial Foreclosure; and claim; and JV, LLC's Third Party Complaint – filed 09/15/2014	l JV, LLC's Cross-
Answer to Valiant Idaho, LLC's Counterclaim, Cross-claim and Third Party Complaint for Judicial Forec	
North Idaho Resorts, LLC's Answer to Valiant Idaho, LLC's Counterclaim, Cross-claim and Third Party Judicial Foreclosure – filed 09/19/2014	
Valiant Idaho, LLC's Notice of Intent to Take Default – filed 09/25/2014	Vol. VII - 874
Valiant Idaho, LLC's Motion for Entry of Default Against Cross-defendant T-O Engineers, Inc. – filed 09 879	9/26/2014Vol. VII
Declaration of Jeff R. Sykes in Support of Valiant Idaho, LLC's Motion for Entry of Default Against Crosen Engineers, Inc. – filed 09/26/2014	
Order for Entry of Default Against Cross-defendant T-O Engineers, Inc. – filed 09/26/2014	Vol. VII - 896
Clerk's Entry of Default Against Cross-defendant T-O Engineers, Inc. – filed 09/26/2014	Vol. VII - 900
ACI Northwest, Inc.'s Responsive Pleading to Valiant Idaho, LLC's Counterclaim, Cross-Claim, and Thir for Judicial Foreclosure – filed 09/29/2014	
Acceptance of Service by VP, Incorporated of Valiant Idaho, LLC's Counterclaim, Cross-claim and Third for Judicial Foreclosure – filed 10/03/2014	
Valiant Idaho, LLC's Notice of Intent to Take Default – filed 10/03/2014	Vol. VII - 911
Valiant Idaho, LLC's Motion for Entry of Default Against Third Party Defendant Pend Oreille Bonner De Holdings, Inc. – filed 10/03/2014	*
Declaration of Jeff R. Sykes in Support of Valiant Idaho, LLC's Motion for Entry of Default Against Thir Pend Oreille Bonner Development Holdings, Inc. – filed 10/03/2014	
Motion to Substitute Valiant Idaho, LLC in Place of Mortgage Fund '08 LLC as the Real Party in Interest	
Declaration of Richard L. Stacey in Support of Motion to Substitute Valiant Idaho, LLC in Place of Mortgas the Real Party in Interest – filed 10/06/2014	
Motion to Substitute Valiant Idaho, LLC in Place of Pensco Trust Co, as the Real Party in Interest – filed VIII - 941	10/06/2014 Vol.
Declaration of Richard L. Stacey in Support of Motion to Substitute Valiant Idaho, LLC in Place of Pensc Real Party in Interest – filed 10/06/2014V	
Order Regarding Disqualification of Judge – filed 10/06/2014	/ol. VIII - 953
VP, Incorporated's Motion to Dismiss Third Party Complaint – filed 10/06/2014	/ol. VIII - 959
Order of Reassignment – filed 10/09/2014	/ol. VIII - 963
Affidavit of Service – filed 10/20/2014V	/ol. VIII - 965

10/21/2014
Clerk's Entry of Default Against Third Party Defendant Pend Oreille Bonner Development Holdings, Inc. – filed 10/22/201
Motion for Leave to Amend Answer to Allege a Counterclaim and Cross-claim, and to Serve Third Party Complaint – filed 11/05/2014
Memorandum in Opposition to VP, Incorporated's Motion to Dismiss Third Party Complaint or, in the Alternative, Motion for Leave to Amend Answer to Allege a Counterclaim and Cross-claim, and to Serve Third Party Complaint – filed 11/05/2014
Third Party Defendant Idaho Club Homeowner's Association, Inc.'s Motion and Memorandum to Dismiss Claim Asserted by Third Party Plaintiff JV, LLC – filed 11/07/2014
Third Party Defendant Panhandle Management, Incorporated's Motion and Memorandum to Dismiss ClaimsAsserted by Third Party Plaintiff JV, LLC – filed 11/07/2014
Affidavit of Toby McLaughlin in Support of Third Party Defendant Panhandle Management Incorporated's Motion to Dismiss Claim Asserted by Third Party Plaintiff JV, LLC – filed 11/07/2014
Affidavit of Toby McLaughlin in Support of Third Party Defendant Idaho Club Homeowner's Association Inc.'s Motion to Dismiss Claim Asserted by Third Party Plaintiff JV, LLC – filed 11/07/2014
Defendant VP, Incorporated's Request for Extension of Time to Respond to Valiant Idaho, LLC's Motion for Leave to Amend Answer to Allege a Counterclaim and Cross-claim, and to Serve Third Party – filed 11/12/2014 Vol. X - 1153
VP, Incorporated's Reply on Motion to Dismiss Third Party Complaint and Response to Motion to Amend Pleadings – filed 11/14/2014
Order Granting Valiant Idaho, LLC Leave to Serve its Third Party Complaint - filed 11/19/2014 Vol. X - 1160
Order Granting Valiant Idaho, LLC Leave to Amend Answer to Allege a Counterclaim and Cross-Claim – filed 11/19/2014  Vol. X - 1164
Order Substituting Valiant Idaho, LLC in Place of Pensco Trust Co. as the Real Party in Interest – filed 11/19/2014Vol. X - 1168
Order Substituting Valiant Idaho, LLC in Place of Mortgage Fund '08 LLC as the Real Party in Interest – filed 11/19/2014
Order Denying VP, Incorporated's Motion to Dismiss Third Party Complaint – filed 11/19/2014 Vol. X - 1174
Stipulation to Entry of Judgment Against Pend Oreille Bonner Development, LLC – filed 11/19/2014 Vol. X - 1178
Stipulation to Entry of Judgment Against Charles W. Reeves and Anna B. Reeves – filed 11/19/2014 Vol. X - 1200
Stipulation to Entry of Judgment Against Pend Oreille Bonner Development Holdings, Inc. – filed 11/19/2014 Vol. X - 1221
Complaint for Judicial Foreclosure – filed 11/19/2014
Order Settling Trial and Pretrial Order – filed 11/20/2014
Order on Stipulation to Entry of Judgment Against Pend Oreille Bonner Development Holdings, Inc. – filed 11/20/2014Vol. XI - 1276

Order on Stipulation to Entry of Judgment Against Pend Oreille Bonner Development, LLC – filed 11/20/2014Vol. XI - 1296
Order on Stipulation to Entry of Judgment Against Charles W. Reeves and Ann B. Reeves – filed 11/20/2014 Vol. XI - 1317
Valiant Idaho, LLC's Motion for Leave to Amend Third Party Complaint to Join an Additional Party – filed 11/24/2014
Memorandum in Support of Valiant Idaho, LLC's Motion for Leave to Amend Third Party Complaint to Join an Additional Party – filed 11/24/2014
Cross-defendant, VP, Incorporated's Request for Extension of Time to Answer or Otherwise Plead to Valiant, LLC's Amended Answer to Allege a Counter-Claim and Cross-Claim and to Serve Third Party – filed 12/01/2014Vol. XI - 1377
Order Granting Cross-defendant, VP, Incorporated's Request for Extension of Time to Answer or Otherwise Plead to Valiant, LLC's Amended Answer to Allege a Counter-Claim and Cross-Claim and to Serve Third Party – filed 12/03/2014 Vol. XI - 1379
Valiant Idaho, LLC's Motion for Entry of Default Against Counter-Defendant Genesis Golf Builders, Inc. – filed 12/08/2014
Declaration of Richard L. Stacey in Support of Valiant Idaho, LLC's Motion for Entry of Default Against Counter-Defendant Genesis Golf Builders, Inc. – filed 12/08/2014
Valiant Idaho, LLC's Motion for Entry of Default Against Third Party Defendant Amy Korengut – filed 12/08/2014 Vol. XI - 1394
Declaration of Richard L. Stacey in Support of Valiant Idaho, LLC's Motion for Entry of Default Against Third Party  Defendant Amy Korengut – filed 12/08/2014
Affidavit of Non-Military Service in Support of Motion for Entry of Default of Amy Korengut – filed 12/08/2014Vol. XI - 1409
Valiant Idaho, LLC's Motion for Entry of Default Against Third Party Defendant Independent Mortgage Ltd. Co. – filed 12/08/2014
Declaration of Richard L. Stacey in Support of Valiant Idaho, LLC's Motion for Entry of Default Against Third Party  Defendant Independent Mortgage Ltd. Co. – filed 12/08/2014
Valiant Idaho, LLC's Motion for Entry of Default Against Third Party Defendant C.E. Kramer Crane & Contracting, Inc. – filed 12/08/2014
Declaration of Richard L. Stacey in Support of Valiant Idaho, LLC's Motion for Entry of Default Against Third Party Defendant C.E. Kramer Crane & Contracting, Inc. – filed 12/08/2014
Valiant Idaho, LLC's Motion for Entry of Default Against Third Party Defendant Netta Source, LLC – filed 12/08/2014Vol. XII - 1444
Declaration of Richard L. Stacey in Support of Valiant Idaho, LLC's Motion for Entry of Default Against Third Party Defendant Netta Source, LLC – filed 12/08/2014
Valiant Idaho, LLC's Motion for Entry of Default Against Third Party Defendant Montaheno Investments, LLC – filed 12/08/2014
Declaration of Richard L. Stacey in Support of Valiant Idaho, LLC's Motion for Entry of Default Against Third Party  Defendant Montaheno Investments, LLC – filed 12/08/2014

12/08/2014
Declaration of Richard L. Stacey in Support of Valiant Idaho, LLC's Motion for Entry of Default Against Third Party Defendant Russ Capital Group, LLC – filed 12/08/2014
Valiant Idaho, LLC's Notice of Intent to Take Default – filed 12/08/2014
Order for Entry of Default Against Amy Korengut – filed 12/10/2014
Clerk's Entry of Default Against Amy Korengut – filed 12/10/2014
Order for Entry of Default Against Montaheno Investments, LLC - filed 12/10/2014
Clerk's Entry of Default Against Montaheno Investments, LLC - filed 12/10/2014
Order for Entry of Default Against Genesis Golf Builders, Inc. – filed 12/10/2014
Clerk's Entry of Default Against Genesis Golf Builders, Inc filed 12/10/2014
Order for Entry of Default Against C.E. Kramer Crane & Contracting, Inc filed 12/10/2014 Vol. XII - 1515
Clerk's Entry of Default Against C.E. Kramer Crane & Contracting, Inc filed 12/10/2014 Vol. XII - 1518
Order of Entry of Default Against Russ Capital Group, LLC – filed 12/10/2014
Clerk's Entry of Default Against Russ Capital Group, LLC - filed 12/10/2014
Order for Entry of Default Against Netta Source, LLC - filed 12/10/2014
Clerk's Entry of Default Against Netta Source, LLC - filed 12/10/2014
VP, Incorporated's Answer to Valiant Idaho, LLC's Counterclaim, Cross-claim and Third-party Complaint for Judicial Foreclosure – filed 12/11/2014
Valiant Idaho, LLC's Reply to: (1) JV LLC's Answer to Valiant Idaho, LLC's Counterclaim, Cross-claim and Third-party Complaint for Judicial Foreclosure; and (2) JV LLC's Cross-claim and Third Party Complaint – filed 12/15/2014Vol. XII - 1541
Stipulation to Entry of Judgment Against First American Title Company of Idaho - filed 12/17/2014 Vol. XIII - 1555
Order on Stipulation to Entry of Judgment Against First American Title Company of Idaho – filed 12/17/2014 Vol. XIII - 1576
Valiant Idaho, LLC's Motion for Entry of Default Against Third Party Defendant Timberline Investments, LLC – filed 12/22/2014
Declaration of Richard L. Stacey in Support of Valiant Idaho, LLC's Motion for Entry of Default Against Third Party  Defendant Timberline Investments, LLC – filed 12/22/2014Vol. XIII - 1601
Stipulation to Entry of Judgment Against Dan S. Jacobson; Sage Holdings, LLC; and Steven G. Lazar – filed 01/02/2015 Vol. XIII - 1611
Order for Entry of Default Against Independent Mortgage Ltd. Co. – filed 01/06/2015Vol. XIII - 1633
Clerk's Entry of Default Against Independent Mortgage Ltd. Co filed 01/06/2015Vol. XIII - 1636

Order for Entry of Default Against Timberline Investments, LLC - filed 01/06/2015	Vol. XIII - 1639
Clerk's Entry of Default Against Timberline Investments, LLC – filed 01/06/2015	Vol. XIII - 1642
Order on Stipulation to Entry of Judgment Against Dan S. Jacobson, Sage Holdings LLC and Steven 01/06/2015	
Stipulation for Settlement and Dismissal of JV, LLC's Third Party Complaint Against Idaho Club Ho Inc. – filed 01/09/2015	
Stipulation to Entry of Judgment Against Idaho Club Homeowner's Association, Inc. – filed 01/12/20	15Vol. XIII - 1673
Judgment (Dismissal of JV, LLC's Third Party Complaint Against Idaho Club Homeowner's Associa 01/15/2015	
Order on Stipulation to Entry of Judgment Against Idaho Club Homeowner's Association, Inc. – filed 1700	01/15/2015 Vol. XIV -
Valiant Idaho, LLC's Motion for Summary Judgment Against JV, LLC; North Idaho Resorts, LLC; ar filed 01/20/2015	
Memorandum in Support of Valiant Idaho, LLC's Motion for Summary Judgment Against JV, LLC; NLC; and VP, Incorporated – filed 01/20/2015	
Declaration of Jeff R. Sykes in Support of Valiant Idaho, LLC's Motion for Summary Judgment Again Idaho Resorts, LLC; and VP, Incorporated – filed 01/20/2015	
Declaration of Jeff R. Sykes in Support of Valiant Idaho, LLC's Motion for Summary Judgment Again Idaho Resorts, LLC; and VP, Incorporated (Continued) – filed 01/20/2015	
Affidavit of Charles W. Reeves – filed 01/20/2015	Vol. XVII - 1912
Affidavit of Charles W. Reeves (Continued) – filed 01/20/2015	Vol. XVIII - 2039
Notice of Hearing on Valiant Idaho, LLC's Motion for Summary Judgment Against JV, LLC; North Io VP, Incorporated – filed 01/20/2015	
JV, LLC's Memorandum in Opposition to Valiant Idaho, LLC's Motion for Summary Judgment – file - 2076	d 02/02/2015 Vol. XIX
JV, LLC's Memorandum in Opposition to Valiant Idaho, LLC's Motion for Summary Judgment (Cont 02/02/2015	
JV's Affidavit of James W. Berry Opposing Valiant's Motion for Summary Judgment – filed 02/02/20	15Vol. XX - 2323
JV, LLC's Motion to Vacate Valiant's Hearing Date of February 18, 2015 on its Motion for Summary Continuance and Request for Hearing on Short Notice – filed 02/02/2015	
Valiant Idaho, LLC's Motion for Entry of Default Against Third Party Defendant Bar K, Inc. – filed 02 2337	2/02/2015Vol. XX -
Declaration of Jeff R. Sykes in Support of Valiant Idaho, LLC's Motion for Entry of Default Against T Bar K, Inc. – filed 02/02/2015	<u> </u>
Order for Entry of Default Against Bar K, Inc filed 02/03/2015	.Vol. XXI - 2353
Clerk's Entry of Default Against Bar K, Inc filed 02/03/2015	.Vol. XXI - 2356

TABLE OF CONTENTS

Defendants North Idaho Resorts, LLC and VP Incorporated's Memorandum in Opposition to Valiant for Summary Judgment – filed 02/04/2015	
Request for Judicial Notice – filed 02/04/2015	Vol. XXI - 2372
Declaration of Richard Villelli in Opposition to Valiant Idaho, LLC's Motion for Summary Judgment VP, Incorporated – filed 02/04/2015	
Stipulation to Entry of Judgment Against Mountain West Bank – filed 02/04/2015	Vol. XXI - 2452
Order on Stipulation to Entry of Judgment Against Mountain West Bank - filed 02/06/2015	. Vol. XXII - 2473
Amended Notice of Hearing on Valiant Idaho, LLC's Motion for Summary Judgment Against JV, LL – filed 02/13/2015	
Judgment (Pucci Construction, Inc.) – filed 02/18/2015	Vol. XXII - 2499
Judgment (ACI Northwest, Inc.) – filed 02/18/2015	Vol. XXII - 2502
JV, LLC's First Supplemental Memorandum in Opposition to Valiant Idaho, LLC's Motion for Summ 02/27/2015	
Defendants North Idaho Resorts, LLC and VP, Incorporated's Motion for Enlargement of Time to File Responses to Discovery Requests Propounded by Valiant Idaho, LLC – filed 03/02/2015	
Memorandum in Reply to JV, LLC's Memorandum in Opposition to Valiant Idaho, LLC's Motion for filed 03/11/2015	• •
Supplemental Declaration of Jeff R. Sykes in Support of Memorandum in Reply to JV, LLC's Memora Valiant Idaho, LLC's Motion for Summary Judgment – filed 03/11/2015	
Memorandum in Reply to North Idaho Resorts, LLC and VP, Incorporated's Memorandum in Opposit LLC's Motion for Summary Judgment – filed 03/11/2015	
Order Granting Defendants North Idaho Resorts, LLC and VP, Incorporated's Motion for Enlargement Answers and Responses to Discovery Requests Propounded by Valiant Idaho, LLC – filed 03/12/2015	
Memorandum Decision & Order Granting Valiant Idaho, LLC's Motion for Summary Judgment Agair Idaho Resorts, LLC; and VP, Incorporated – filed 04/14/2015	
JV, LLC's Motion to Alter, Amend and to Reconsider the Court's Memorandum Decision and Order F Request for Oral Argument Time/Date for a Hearing; Not Yet to be Set – filed 04/28/2015	
Motion for Reconsideration and Clarification – filed 04/29/2015	Vol. XXII - 2596
Defendants North Idaho Resorts, LLC and VP, Incorporated's Motion for Enlargement of Time to File Support of Motion for Reconsideration and Clarification – filed 05/11/2015	
Valiant Idaho, LLC's Motion for Entry of Final Judgment – filed 05/20/2015	Vol. XXII - 2600
Memorandum in Support of Valiant Idaho, LLC's Motion for Entry of Final Judgment – filed 05/20/20 2605	15 Vol. XXII -
Declaration of Jeff R. Sykes in Support of Valiant Idaho, LLC's Motion for Entry of Final Judgment –	filed 05/20/2015

Vol. XXIII - 2612

Declaration of C. Dean Shafer in Support of Valiant Idaho, LLC's Motion for Entry of Final Judgment – filed 05/20/2015 Vol. XXIII - 2627
Valiant Idaho, LLC's Motion for Entry of Default Against Third Party Defendants Frederick J. Grant and Christine Grant – filed 05/22/2015
Declaration of Jeff R. Sykes in Support of Valiant Idaho, LLC's Motion for Entry of Default Against Third Party Defendants Frederick J. Grant and Christine Grant – filed 05/22/2015
Declaration of Pamela Lemieux in Support of Valiant Idaho, LLC's Motion for Entry of Default Against Third Party Defendants Frederick J. Grant and Christine Grant – filed 05/22/2015
Defendants North Idaho Resorts, LLC and VP Incorporated's Second Motion for Enlargement of Time to File Memorandum in Support of Motion for Reconsideration and Clarification – filed 05/26/2015
Order for Entry of Default Against Third Party Defendants Frederick J. Grant and Christine Grant – filed 05/29/2015 Vol. XXIV - 2773
Clerk's Entry of Default Against Third Party Defendants Frederick J. Grant and Christine Grant – filed 05/29/2015 Vol. XXIV - 2777
Renewed Motion for Reconsideration and Clarification – filed 06/16/2015
Memorandum in Support of Renewed Motion for Reconsideration and Clarification – filed 06/16/2015Vol. XXIV - 2783
Memorandum Decision and Order Granting Motion for Entry of Final Judgment – filed 06/23/2015 Vol. XXIV - 2791
Defendants North Idaho Resorts, LLC and VP, Incorporated's Motion for Enlargement of Time to File Reply to Plaintiff's Opposition to North Idaho Resorts, LLC and VP, Inc.'s Renewed Motion for Reconsideration and Clarification – filed 07/06/2015
Memorandum in Opposition to North Idaho Resorts, LLC and VP, Inc.'s Renewed Motion for Reconsideration and Clarification – filed 07/06/2015
Memorandum in Opposition to JV, LLC's Motion to Alter, Amend and to Reconsider the Court's Memorandum Decision and Order Filed 04/14/2015 – filed 07/06/2015
Reply Memorandum in Support of Renewed Motion for Reconsideration and Clarification – filed 07/07/2015 Vol. XXIV - 2837
Objection to Proposed Final Judgment – filed 07/07/2015
JV, LLC's Objection to Entry of Final Judgment – as Drafted by Valiant; and Request for a Hearing – filed 07/07/2015Vol. XXIV - 2847
Memorandum Decision and Order re: 1) JV, LLC; North Idaho Resorts, LLC; and VP, Incorporated's Motions to Reconsider 2) Valiant's Request for Entry of Proposed Final Judgment and Decree of Foreclosure and Sale – filed 07/21/2015 Vol. XXIV - 2856
Valiant Idaho, LLC's Motion for an Order of Sale of Real Property – filed 07/22/2015
Memorandum in Support of Valiant Idaho, LLC's Motion for an Order of Sale of Real Property – filed 07/22/2015 Vol. XXV - 2912
Declaration of C. Dean Shafer in Support of Valiant Idaho, LLC's Motion for an Order of Sale of Real Property – filed

Declaration of Charles W. Reeves in Support of Valiant Idaho, LLC's Motion for an Order of Sale of 07/22/2015	
JV, LLC's Motion to Alter, Amend, and Reconsider the Court's Memorandum Decision and Order r Reconsider, and JV, LLC's Motion for Partial Summary Judgment for Affirmative Relief Concernin Deed and as to Valiant's Redemption Deed; and Request for Hearing – filed 07/30/2015	g JV, LLC's Redemption
Objection to Motion for an Order of Sale of Real Property – filed 08/04/2015	Vol. XXV - 2981
Declaration of Richard Villelli in Opposition to Valiant Idaho, LLC's Motion for Order of Sale – file - 2987	ed 08/04/2015Vol. XXV
Decree of Foreclosure – filed 08/05/2015	Vol. XXVI - 3075
Judgment – filed 08/05/2015	Vol. XXVI - 3082
JV, LLC's Defendants Trial Exhibit – filed 08/11/2015	. Vol. XXVI - 3088
JV, LLC's Motion to Reconsider, Alter, and Amend the Judgment [Rule 11 (b) and Rule 52 (b)]; and filed 08/18/2015	
North Idaho Resorts, LLC and VP, Inc.'s Motion to Reconsider and Motion to Alter and Amend Judg	<del>-</del>
North Idaho Resorts, LLC and VP, Inc.'s Memorandum in Support of Motion to Reconsider and Mot Judgment – filed 08/19/2015	
Affidavit of Susan P. Weeks in Support of North Idaho Resorts, LLC and VP, Inc.'s Motion to Record Alter and Amend Judgment – filed 08/19/2015	
Valiant Idaho, LLC's Motion to Amend Decree of Foreclosure – filed 08/19/2015	Vol. XXVII - 3240
Memorandum in Support of Valiant Idaho, LLC's Motion to Amend Decree of Foreclosure – filed 08 3244	3/19/2015 Vol. XXVII -
Valiant Idaho, LLC's Motion to Alter, Amend and/or Reconsider the Order of Sale of Real Property - XXVII - 3249	- filed 08/19/2015Vol.
Memorandum in Support of Valiant Idaho, LLC's Motion to Alter, Amend and/or Reconsider the Orc Property – filed 08/19/2015	
Declaration of Chad M. Nicholson in Support of Valiant Idaho, LLC's Motion to Alter, Amend and/o of Sale of Real Property – filed 08/19/2015	
Declaration of Charles W. Reeves in Support of Valiant Idaho, LLC's Motion to Alter, Amend and/or of Sale of Real Property – filed 08/19/2015	
Declaration of C. Dean Shafer in Support of Valiant Idaho, LLC's Motion to Alter, Amend and/or Re- Sale of Real Property – filed 08/19/2015V	
Notice of Hearing on Valiant Idaho, LLC's Motion to Alter, Amend and/or Reconsider the Order of S filed 08/19/2015	
Notice of Special Appearance – filed 08/21/2015V	ol. XXVIII - 3334
VP Incorporated's Answer to JV, LLC's Cross-Claim – filed 08/21/2015 V	ol. XXVIII - 3337

Stipulation for Settlement and for Judgment as Between Defendant VP, Inc. and North Idaho Resorts and the Defendant JV, LLC – filed 08/24/2015
Memorandum in Opposition to JV, LLC's Motion to Alter, Amend and to Reconsider filed 08/18/2015 – filed 08/25/2015
Memorandum in Opposition to JV, LLC's Motion to Alter, Amend and to Reconsider the Court's Memorandum Decision and Order dated July 21, 2015 – filed 08/26/2015
JV's Supplemental Motion to Alter, Amend, Set Aside the Judgment, Based on Valiant's Motions to Change the Order of Sale and Change the Decree of Foreclosure Pursuant to Rules 11 (b); 52 (b) and Rule 60 and Notice of Hearing – filed 08/26/2015
Affidavit of James Berry on Behalf of JV, LLC – filed 08/26/2015
North Idaho Resorts, LLC and VP, Inc.'s Memorandum in Opposition to Valiant Idaho's Motion to Amend Degree of Foreclosure and Motion to Alter, Amend and/or Reconsider the Order of Sale of Real Property – filed 08/26/2015 Vol. XXIX - 3413
Declaration of Richard Villelli in Opposition to Valiant Idaho, LLC's Motion to Alter, Amend and/or Reconsider the Order of Sale – filed 08/26/2015
Errata to Declaration of Richard Villelli in Opposition to Valiant Idaho, LLC's Motion to Alter, Amend and/or Reconsider the Order of Sale – filed 08/27/2015
JV's Reply to Valiant's Memorandum in Opposition to JV's Motion filed on 07/21/2015, and Motions to Strike – filed 08/31/2015
Order Setting Trial and Pretrial Order – filed 09/03/2015
Memorandum Decision and Order Granting in Part Reconsideration of the July 21, 2015 Memorandum Decision & Order – filed 09/04/2015
JV, LLC's Request for Clerk's Minutes and Reporter's Typed Transcript of Entire Proceeding Including the District Court's Remarks and Rulings in Open Court on September 2, 2015 – filed 09/08/2015
Valiant Idaho, LLC's Objection to JV, LLC's Proposed Judgment Submitted 09/10/2015 (As Between Defendants JV, LLC and North Idaho Resorts, LLC/VP Incorporated) – filed 09/16/2015
Notice re: Proposed Judgment (as Between Defendant VP, Inc. and North Idaho Resorts and the Defendant JV, LLC) – filed 09/17/2015
Order Vacating Decree of Foreclosure Entered on August 5, 2015 – filed 09/17/2015
Order Vacating Judgment Entered on August 5, 2015 – filed 09/17/2015
Subpoena Duces Tecum to First American Tile Company – filed 09/18/2015
Second Subpoena Duces Tecum to First American Title Company – filed 09/18/2015
Valiant Idaho, LLC's Third Motion for Summary Judgment – filed 09/25/2015
Memorandum in Support of Valiant Idaho, LLC's Third Motion for Summary Judgment – filed 09/25/2015 Vol. XXXI - 3627
Declaration of Barney Ng in Support of Valiant Idaho, LLC's Third Motion for Summary Judgment – filed 09/25/2015Vol. XXXI - 3658

XXXI - 3658

Valiant Idaho, LLC's Objections and Opposition to North Idaho Resorts, LLC and VP, Incorporated and Motion to Alter and Amend Judgment – filed 10/01/2015	
Affidavit of Service (Sandpoint Title Insurance) – filed 10/05/2015	Vol. XXXI - 3727
Affidavit of Service (First American Title) – filed 10/05/2015	Vol. XXXI - 3729
Affidavit of Service (Second on First American Title) – filed 10/05/2015	Vol. XXXI - 3731
Valiant Idaho, LLC's Motion to Strike Inadmissible Evidence – filed 10/09/2015	Vol. XXXI - 3733
Memorandum in Support of Valiant Idaho, LLC's Motion to Strike Inadmissible Evidence – filed 10 3737	/09/2015 Vol. XXXI -
Defendants North Idaho Resorts, LLC and VP, Incorporated's Motion for Enlargement of Time to Fi Opposition to North Idaho Resorts, LLC and VP, Inc.'s Renewed Motion for Reconsideration and Cl 10/13/2015	arification - filed
JV, LLC's Objection and Memorandum in Opposition to Valiant Idaho, LLC's Third Motion for Sun LLC's Motion to Strike Valiant's Third Motion for Summary Judgment and Notice of Hearing for Opp.m. – filed 10/13/20152015	ctober 23, 2015 at 1:30
Affidavit of James Berry on Behalf of JV, LLC in Opposition to Valiant Idaho, LLC's Third Motion – filed 10/13/2015	
Declaration of Susan P. Weeks in Opposition to Valiant's Third Motion for Summary Judgment – file XXXII - 3791	ed 10/13/2015 Vol.
Defendants North Idaho Resorts, LLC and VP Incorporated's Memorandum in Opposition to Valiant Motion for Summary Judgment – filed 10/13/2015	
Defendants North Idaho Resorts and VP, Incorporated's Motion for Judicial Notice of Barney Ng – fi XXXII - 3823	led 10/13/2015Vol.
Declaration of Richard Villelli in Opposition to Valiant Idaho, LLC's Third Motion for Summary Jud North Idaho Resorts, LLC; and VP, Incorporated – filed 10/14/2015	
Motion to Strike Memoranda and Declarations/Affidavits in Opposition to Valiant Idaho, LLC's Third Judgment or, in the Alternative, Motion for Extension of Time to File Reply Memoranda – filed 10/16 3864	d Motion for Summary 5/2015Vol. XXXII -
Declaration of Chad M. Nicholson dated October 16, 2015 – filed 10/16/2015	Vol. XXXII - 3870
Defendants North Idaho Resorts, LLC and VP, Incorporated's Memorandum in Opposition to Valiant Strike Inadmissible Evidence – filed 10/16/2015	
JV, LLC's Response to Valiant's Motion to Strike Inadmissible Evidence – filed 10/19/2015 V	ol. XXXIII - 3884
Memorandum in Reply to Defendant JV, LLC's Opposition to Valiant Idaho, LLC's Third Motion for filed 10/20/2015	
Memorandum in Opposition to Defendant JV, LLC's Motion to Vacate Valiant's Hearing on October 10/20/2015	
Declaration of Barney Ng in Support of Valiant Idaho, LLC's Reply to North Idaho Resorts, LLC's an	

Motion to Shorten Time to Have Heard Valiant Idaho, LLC's Second Motion to Strike Inadmissible Evidence – filed 10/20/2015
Declaration of Chad M. Nicholson dated October 20, 2015 - filed 10/20/2015
Memorandum in Reply to North Idaho Resorts, Inc. and VP, Incorporated's Opposition to Valiant, Idaho, LLC's Third Motion for Summary Judgment – filed 10/20/2015
Valiant Idaho, LLC's Second Motion to Strike Inadmissible Evidence – filed 10/20/2015 Vol. XXXIII - 3940
Memorandum in Support of Valiant Idaho, LLC's Second Motion to Strike Inadmissible Evidence – filed 10/20/2015 Vol. XXXIII - 3945
Amended Notice of Trial – filed 10/21/2015
Reply to JV, LLC's Response to Valiant Idaho, LLC's Motion to Strike Inadmissible Evidence – filed 10/21/2015 Vol. XXXIII - 3955
Reply to Defendants North Idaho Resorts, LLC's and VP, Incorporated's Memorandum in Opposition to Valiant Idaho, LLC's Motion to Strike Inadmissible Evidence – filed 10/21/2015
JV, LLC's Response to Valiant's Most Recent "Filings" and JV, LLC's Objection Thereto – filed 10/21/2015 Vol. XXXIII - 3972
North Idaho Resorts, LLC and VP, Inc.'s Reply Memorandum in Support of Motion to Reconsider and Motion to Alter and Amend Judgment – filed 10/22/2015
Motion for Enlargement of Time to File North Idaho Resorts, LLC and VP, Inc.'s Reply Memorandum in Support of Motion to Reconsider and Motion to Alter and Amend Judgment – filed 10/22/2015
Errata to Declaration of Susan P. Weeks in Opposition to Valiant's Third Motion for Summary Judgment – filed 10/22/2015
Defendants North Idaho Resorts, LLC and VP, Incorporated's Memorandum in Opposition to Valiant Idaho, LLC's Second Motion to Strike Inadmissible Evidence – filed 10/22/2015
Defendants North Idaho Resorts, LLC and VP, Incorporated's Motion to Strike the Declarations of Barney Ng and Chad M. Nicholson – filed 10/22/2015
Defendants North Idaho Resorts, LLC and VP, Incorporated's Memorandum in Support of Motion to Strike the Declarations of Barney Ng and Chad M. Nicholson – filed 10/22/2015
Memorandum Decision & Order re: Motions Heard on October 23, 2015 - filed 10/30/2015 Vol. XXXIII - 4000
VP, Inc.'s Expert Witness Disclosure – filed 11/27/2015
VP, Inc.'s Lay Witness Disclosure – filed 11/27/2015
VP, Inc.'s Supplemental Expert Witness Disclosure – filed 12/04/2015
Valiant Idaho, LLC's Motion In Limine re: North Idaho Resorts, LLC and VP, Inc. – filed 12/15/2015 Vol. XXXIV - 4032
Valiant Idaho, LLC's Motion In Limine re: JV, LLC - filed 12/15/2015
Memorandum in Support of Valiant Idaho, LLC's Motion <i>In Limine</i> re: North Idaho Resorts, LLC and VP, Inc. – filed 12/15/2015

filed 12/15/2015
Memorandum in Support of Valiant Idaho, LLC's Motion In Limine re: JV, LLC - filed 12/15/2015 Vol. XXXV - 4051
Declaration of Richard L. Stacey in Support of Valiant Idaho, LLC's Motions In Limine – filed 12/15/2015 Vol. XXXV - 4057
JV, LLC's Amended Exhibit List and Documents – filed 12/22/2015
VP, Inc.'s and North Idaho Resorts, LLC's Response to Valiant's Motion <i>In Limine</i> – filed 12/22/2015 Vol. XXXV - 4221
JV, LLC's Objection to Valiant's Motion In Limine – filed 12/23/2015
Reply Memorandum in Support of Valiant Idaho, LLC's Motion <i>In Limine</i> re: North Idaho Resorts, LLC and VP, Inc. – filed 12/28/2015
Reply Memorandum in Support of Valiant Idaho, LLC's Motion In Limine re: JV, LLC – filed 12/28/2015Vol. XXXV - 4253
Declaration of Chad M. Nicholson in Support of Valiant Idaho, LLC's Reply Memoranda re: Motions In Limine – filed 12/28/2015
Order re: Valiant Idaho LLC's Motions In Limine – filed 12/29/2015
VP, Inc.'s Amended Supplemental Expert Witness Disclosure – filed 01/08/2016
VP, Inc.'s Amended Supplemental Expert Witness Disclosure – filed 01/11/2016
VP, Inc.'s Exhibit List – filed 01/14/2016
Valiant Idaho, LLC's Identification of Trial Exhibits – filed 01/14/2016
Valiant Idaho, LLC's Identification of Trial Witnesses – filed 01/14/2016
VP, Inc.'s Amended Exhibit List – filed 01/15/2016
Valiant Idaho, LLC's Trial Brief – filed 01/21/2016
JV, LLC's Trial Memorandum – filed 01/22/2016
JV, LLC's Second Amended Exhibit List and Documents – filed 01/22/2016
Valiant Idaho, LLC's Trial Brief – filed 01/25/2016
JV, LLC's Third Amended Exhibit List and Documents – filed 01/26/2016
VP, Inc.'s Motion to Amend Answer to Assert an Affirmative Defense – filed 01/27/2016Vol. XXXVII - 4413
JV, LLC's Fourth Amended Exhibit List and Documents – filed 03/11/2016Vol. XXXVII - 4418
Valiant Idaho, LLC's Closing Argument – filed 03/14/2016
Declaration of William Haberman in Support of Valiant Idaho, LLC's Closing Argument – filed 03/14/2016 Vol. XXXVII - 4471
JV, LLC's Motion to Strike the Declaration of William Haberman – filed 04/18/2016Vol. XXXVII - 4476 TABLE OF CONTENTS

VP Inc.'s Motion to Strike the Declaration of William Haberman – filed 04/21/2016	Vol. XXXVII - 4482
Memorandum in Support of VP, Inc.'s Motion to Strike the Declaration of William Haberman – XXXVII - 4484	filed 04/21/2016 . Vol.
Order Denying Motions to Strike – filed 04/27/2016	Vol. XXXVII - 4487
JV, LLC's Post Trial Memorandum and Argument – filed 05/12/2016	Vol. XXXVII - 4489
VP's Closing Argument – filed 05/12/2016	Vol. XXXVII - 4535
Valiant Idaho, LLC's Response and Rebuttal to VP, Inc.'s Closing Argument – filed 05/26/2016	Vol. XXXVIII - 4551
Valiant Idaho, LLC's Response and Objections to JV, LLC's Post-trial Memorandum and Argur	ment – filed 05/26/2016 Vol. XXXVII - 4574
Memorandum Decision and Order re: Court Trial held on January 28 and 29, and March 16 and	
Judgment – filed 06/22/2016	Vol. XXXVII - 4619
Judgment (Continued) – filed 06/22/2016	Vol. XXXIX - 4693
Judgment (Continued) – filed 06/22/2016	Vol. XL - 4806
Decree of Foreclosure – filed 06/22/2016	Vol. XL - 4910
Decree of Foreclosure (Continued) – filed 06/22/2016	Vol. XLI - 4940
Valiant Idaho, LLC's Motion for an Order of Sale of Real Property - filed 06/22/2016	Vol. XLI - 4985
Memorandum in Support of Valiant Idaho, LLC's Motion for Order of Sale of Real Property – fi	iled 06/22/2016Vol. XLI -
Objection to Valiant Idaho's Second Motion for an Order of Sale of Real Property – filed 06/29/2	2016 Vol. XLI - 5015
Valiant Idaho, LLC's Memorandum of Costs and Attorney's Fees – filed 07/06/2016	Vol. XLI - 5019
Declaration of Richard L. Stacey in Support of Valiant Idaho, LLC's Memorandum of Costs and 07/06/2016	
Declaration of Richard L. Stacey in Support of Valiant Idaho, LLC's Memorandum of Costs and 07/06/2016	
Order Requiring Submissions – filed 07/14/2016	Vol. XLIII - 5264
Order Vacating Judgment – filed 07/14/2016	Vol. XLIII - 5266
Order Vacating Decree of Foreclosure entered on June 22, 2016 – filed 07/14/2016	Vol. XLIII - 5268
Order re: Sale of Real Property – filed 07/14/2016	Vol. XLIII - 5270
JV, LLC's Proposed Judgment and Decree of Foreclosure and JV, LLC's Request for Additional filed 07/15/2016	
Order re: Proposed Judgment and Proposed Decree of Foreclosure – filed 07/18/2016	Vol. XLIII - 5303

JV, LLC's Objection and Motion to Disallow Valiant's Memorandum of Fees and Costs - filed 07/18	/2016 Vol. XLIV - 530
Decree of Foreclosure – filed 07/20/2016	Vol. XLIV - 5317
Decree of Foreclosure (Continued) – filed 07/20/2016	Vol. XLV - 5413
VP, Inc.'s Opposition to Valiant Idaho's Memorandum of Costs and Attorney Fees - filed 07/20/2016	Vol. XLV - 5503
JV, LLC's Motion to Alter, Amend and Reconsider re: 1. Memorandum Decision and Order 2. Judgm Foreclosure 4. Order of Sale, and JV, LLC's Memorandum in Support and Request for Hearing – filed - 5521	
Order Denying JV, LLC's Request for Oral Argument - filed 08/03/2016	Vol. XLV - 5540
VP, Inc.'s Motion for a New Trial – filed 08/03/2016	.Vol. XLV - 5542
VP, Inc.'s Motion for New Trial – filed 08/03/2016	.Vol. XLV - 5544
Memorandum in Support of VP, Inc.'s Motion for New Trial – filed 08/03/2016	.Vol. XLV - 5546
Declaration of Weeks in Support of VP, Inc.'s Motion for New Trial – filed 08/03/2016	Vol. XLVI - 5550
VP, Inc.'s Motion to Alter, Amend, and Reconsider the Decree of Foreclosure and Judgment – filed 08 5553	3/03/2016 Vol. XLVI -
Memorandum in Support of VP, Inc.'s Motion to Alter, Amend, and Reconsider the Decree of Foreclo filed 08/04/2016	•
Order Denying VP, Inc.'s Request for Oral Argument on Motion to Alter, Amend and Reconsider – fil XLVI - 5575	ed 08/04/2016Vol.
Valiant Idaho, LLC's Memorandum in Opposition to VP, Inc.'s Motion for a New Trial – filed 08/10/2	2016 Vol. XLVI - 5577
Valiant Idaho, LLC's Memorandum in Opposition to JV, LLC's Motion to Alter, Amend, and Reconsi Memorandum Decision and Order; (2) Judgment; (3) Decree of Foreclosure; and (4) Order of Sale – fi XLVI - 5584	
Declaration of Richard Stacey in Support of Valiant Idaho, LLC's Memorandum Responses to VP, Inc Objections and Motions to Disallow Memorandum of Costs and Attorney's Fees – filed 08/10/2016	
Valiant Idaho, LLC's Memorandum in Opposition to VP, Inc.'s Motion to Alter, Amend and Reconsid Foreclosure and Judgment – filed 08/10/2016	
Motion for Sanctions Under IC 12-123 and IRCP 11 – filed 08/10/2016	Vol. XLVI - 5682
Declaration of Richard Stacey in Support of Valiant Idaho, LLC's Motion for Sanctions Under IC 12-1 08/10/2016	
Declaration of Jeff R. Sykes in Support of Valiant Idaho, LLC's Memorandum in Opposition to VP, In Trial – filed 08/10/2016	
Valiant Idaho, LLC's Memorandum in Opposition to JV, LLC's Objection and Motion to Disallow Me and Attorney's Fees – filed 08/11/2016V	
Valiant Idaho, LLC's Memorandum in Response to VP, Inc.'s Objection and Motion to Disallow Mem Attorney's Fees – filed 08/11/2016V	

Valiant Idaho, LLC's Memorandum in Support of Motion for Sanctions Under IC 12-123 and IRCP	
Reply Memorandum to Valiant's Opposition to Motion for New Trial – filed 08/15/2016	Vol. XLVII - 5787
Memorandum Decision and Order Denying JV, LLC's and VP, Incorporated's Motions to Alter, Ame filed 08/16/2016	
Memorandum Decision and Order Denying JV, LLC's and VP, Incorporated's Motions to Alter, Ame (Continued) – filed 08/16/2016	
Memorandum Decision Order Awarding Costs and Attorney's Fees to Valiant Idaho, LLC – filed 08/5829	22/2016 Vol. XLVIII -
Judgment re: Costs and Attorneys' Fees – filed 08/22/2016	/ol. XLVIII - 5844
JV, LLC's Response, Objection and Opposition to Plaintiff's Motion for Sanctions - filed 08/24/2016	5Vol. XLVIII - 5847
Declaration of Daniel M. Keyes in Support of VP and NIR's Opposition to Valiant Idaho's Motion for 08/24/2016	
Defendant VP, Inc.'s and NIR, LLC's Memorandum in Opposition to Valiant Idaho, LLC's Motion for 08/24/2016	
Memorandum Decision Order Denying VP, Inc.'s Motion for New Trial – filed 08/25/2016V	ol. XLVIII - 5906
JV, LLC's Correction to its Response, Objection and Opposition to Plaintiff's Motion for Sanctions – XLVIII - 5920	filed 08/25/2016 Vol.
Memorandum Decision Order Denying Valiant Idaho, LLC's Motion for Sanctions – filed 08/29/2016	5Vol. XLVIII - 5925
Notice of Appeal (NIR) – filed 09/09/2016	Vol. IL - 5941
Notice of Appeal (NIR) (Continued) – filed 09/09/2016	Vol. L - 6041
Notice of Appeal by JV, LLC – filed 09/20/2016	Vol. LI - 6137
Notice of Appeal by JV, LLC (Continued) – filed 09/20/2016	Vol. LII - 6267
Writ of Execution – filed 09/21/2016	Vol. LII - 6318
Writ of Execution (Continued) – filed 09/21/2016	Vol. LIII - 6396
Sheriff's Service on Writ of Execution – filed 09/21/2016	Vol. LIII - 6507
Notice of Levy Under Writ of Execution – filed 09/21/2016	Vol. LIII - 6508
Notice of Sheriff's Sale – filed 09/21/2016	. Vol. LIV - 6531
Valiant Idaho, LLC's Motion for Relief from Automatic Stay - filed 09/21/2016	Vol. LIV - 6562
Memorandum in Support of Valiant Idaho, LLC's Motion for Relief from Automatic Stay - filed 09/2	1/2016 Vol. LIV - 6566
Declaration of Richard L. Stacey in Support of Valiant Idaho, LLC's Motion for Relief from Automati	•

Notice of Denial of Oral Argument for Valiant Idaho, LLC's Motion for Relief from Automatic Stay -	
Valiant Idaho, LLC's Request for Additional Transcript and Record on Appeal – filed 09/23/2016	Vol. LIV - 6581
JV, LLC's Objection to Valiant's Motion for Relief from Automatic Stay and Memorandum in Suppor	
VP, Inc. and NIR, LLC's Memorandum in Opposition to Valiant Idaho, LLC's Motion for Relief from 09/28/2016	
Memorandum in Reply to: (1) JV, LLC's Objection; and (2) VP, Inc. and North Idaho Resorts, LLC's Idaho, LLC's Motion for Relief from Automatic Stay – filed 09/29/2016	
Application and Declaration of Richard L. Stacey for Writ of Execution - filed 10/05/2016	Vol. LIV - 6608
Writ of Execution – filed 10/05/2016	Vol. LIV - 6611
Writ of Execution (Continued) – filed 10/05/2016	Vol. LV - 6667
Writ of Execution (Continued) – filed 10/05/2016	. Vol. LVI - 6801
Application and Declaration of Richard L. Stacey for Writ of Execution Against North Idaho Resorts, l	
Writ of Execution Against North Idaho Resorts, LLC – filed 10/06/2016	. Vol. LVI - 6806
Application and Declaration of Richard L. Stacey for Writ of Execution Against JV, LLC – filed 10/06 6812	/2016 Vol. LVI -
Writ of Execution Against JV, LLC – filed 10/06/2016	. Vol. LVI - 6814
Application and Declaration of Richard L. Stacey for Writ of Execution Against VP, Incorporated – file - 6820	ed 10/06/2016Vol. LVI
Writ of Execution Against VP, Incorporated – filed 10/06/2016	. Vol. LVI - 6822
Notice of Appeal (VP, Inc.) – filed 10/06/2016	Vol. LVI - 6828
Notice of Appeal (VP, Inc.) (Continued) – filed 10/06/2016	Vol. LVII - 6932
Notice of Amended Appeal (NIR, LLC) – filed 10/06/2016	Vol. LVII - 7031
Notice of Amended Appeal (NIR, LLC) (Continued) – filed 10/06/2016	/ol. LVIII - 7071
Notice of Amended Appeal (NIR, LLC) (Continued) – filed 10/06/2016	Vol. LIX - 7212
Memorandum Decision and Order Granting Valiant Idaho, LLC's Motion for Relief from Automatic St	-
Valiant Idaho, LLC's Request for Additional Transcript and Record on Appeal - filed 10/07/2016	Vol. LIX - 7238
Application and Declaration of Richard L. Stacey for Writ of Execution Against JV, LLC for Boundary 10/13/2016	<del>-</del>
Writ of Execution Against JV, LLC for Boundary County – filed 10/13/2016	Vol. LIX - 7255

Application and Declaration of Richard L. Stacey for Writ of Execution Against North Idaho Resorts, L. County – filed 10/13/2016	•
Writ of Execution Against North Idaho Resorts, LLC for Boundary County - filed 10/13/2016	Vol. LIX - 7260
Application and Declaration of Richard L. Stacey for Writ of Execution Against VP, Incorporated for B filed 10/13/2016	•
Writ of Execution Against VP, Incorporated for Boundary County - filed 10/13/2016	Vol. LIX - 7265
Valiant Idaho, LLC's Request for Additional Transcript and Record on Appeal - filed 10/20/2016	Vol. LIX - 7268
Valiant Idaho, LLC's Amended Request for Additional Transcript and Record on Appeal – filed 10/20/2	2016Vol. I - 7279
Notice of Levy (268811) – filed 10/31/2016	Vol. LIX - 7283
Writ of Execution Against VP, Incorporated for Boundary County (268811) - filed 10/31/2016	Vol. LIX - 7285
Notice of Sheriff's Sale (268812) – filed 10/31/2016	Vol. LIX - 7288
Notice of Levy (268813) – filed 10/31/2016	Vol. LIX - 7291
Writ of Execution Against North Idaho Resorts, LLC for Boundary County (268813) - filed 10/31/2016 7294	Vol. LIX -
Notice of Sheriff's Sale (268814) – filed 10/31/2016	Vol. LIX - 7297
Notice of Levy (268815) – filed 10/31/2016	Vol. LIX - 7300
Writ of Execution Against JV, LLC for Boundary County (268815) - filed 10/31/2016	Vol. LIX - 7303
Notice of Sheriff's Sale (268816) – filed 10/31/2016	Vol. LIX - 7306
Cash Bond posted by JV, LLC \$21,154.60 – posted 11/02/2016	Vol. LIX - 7309
JV, LLC's Motion and Application for Stay of Execution Upon Posting a Cash Deposit by JV, LLC [IA]	
JV, LLC's Third Party Claim (Idaho Code 11-203) – filed 11/02/2016	.Vol. LX - 7341
Notice of Hearing – filed 11/03/2016	.Vol. LX - 7357
Valiant Idaho, LLC's Motion Contesting JV, LLC's Third Party Claim; and Opposition to JV, LLC's Me Execution – filed 11/03/2016	
Memorandum in Support of Valiant Idaho, LLC's Motion Contesting JV, LLC's Third Party Claim; and LLC's Motion for Stay of Execution – filed 11/03/2016	
Motion to Shorten Time to Have Heard Valiant Idaho, LLC's (1) Motion Contesting JV, LLC's Third Pa Opposition to JV, LLC's Motion for Stay of Execution; and (2) Motion for Sanctions under IC 12-123 at 11/03/2016	nd IRCP 11 - filed
Order Shortening Time to Have Heard Valiant Idaho, LLC's (1) Motion Contesting JV, LLC's Third Par Opposition to JV, LLC's Motion for Stay of Execution; and (2) Motion for Sanctions under IC 12-123 at 11/03/2016	nd IRCP 11 - filed
Valiant Idaho, LLC's Motion for Sanctions Under IC 12-123 and IRCP 11 – filed 11/03/2016	Vol. LX - 7375

Valiant Idaho, LLC's Memorandum in Support of Motion for Sanctions Under IC 12-123 and II	
Supplemental Memorandum in Support of Valiant Idaho, LLC's Motion Contesting JV, LLC's Opposition to JV, LLC's Motion for Stay of Execution – filed 11/04/2016	
Declaration of Sally Mitchell in Support of Supplemental Memorandum Supporting Valiant Idal JV, LLC's Third Party Claim; and Opposition to JV, LLC's Motion for Stay of Execution – filed	
Order re: JV, LLC's Third Party Claim and Motion for Stay of Execution - filed 11/04/2016	Vol. LX - 7399
Memorandum Decision Order Granting Valiant Idaho, LLC's Motion for Sanctions – filed 11/14	4/2016 . Vol. LX - 7402
Sheriff's Certificate on Return of Service, Writ of Execution (NIR) – filed 11/18/2016	Vol. LX - 7411
Writ of Execution Against North Idaho Resorts, LLC for Boundary County - filed 11/18/2016	Vol. LX - 7413
Sheriff's Certificate on Return of Service, Writ of Execution (VP, Inc.)- filed 11/18/2016	Vol. LX - 7424
Writ of Execution Against VP, Incorporated for Boundary County – filed 11/18/2016	Vol. LX - 7426
Withdrawal of Application for Stay - filed 11/22/2016	Vol. LX - 7436
Valiant Idaho, LLC's Memorandum of Costs and Attorneys' Fees Against JV, LLC - filed 11/25	5/2016Vol. LX - 7438
Declaration of Richard L. Stacey in Support of Valiant Idaho, LLC's Memorandum of Costs and LLC – filed 11/25/2016	
JV's Objection, and Motion to Disallow Valiant's Memorandum of Attorney Costs and Fees – fi. 7447	led 12/02/2016 Vol. LX -
Order Imposing Rule 11 Sanctions – filed 12/06/2016	Vol. LX - 7458
Judgment re: Rule 11 Sanctions – filed 12/06/2016	Vol. LX - 7462
Writ of Execution – filed 12/22/2016	Vol. LXI - 7464
Writ of Execution (Continued) – filed 12/22/2016	Vol. LXII - 7594
Notice of Levy Under Writ of Execution – filed 12/22/2016	Vol. LXII - 7657
Sheriff's Return on Sale – filed 12/22/2016	Vol. LXII - 7680
Sheriff's Return on Writ of Execution – filed 12/22/2016	Vol. LXII - 7714
Notice of Sheriff's Sale – filed 12/22/2016	Vol. LXIII - 7715
Sheriff's Certificate of Sale (Idaho Club – Parcel 1) – filed 12/22/2016	Vol. LXII - 7747
Sheriff's Certificate of Sale (Idaho Club - Parcel 2) - filed 12/22/2016	Vol. LXII - 7750
Sheriff's Certificate of Sale (Idaho Club - Parcel 5) - filed 12/22/2016	Vol. LXII - 7754
Sheriff's Certificate of Sale (Idaho Club - Parcel 8) - filed 12/22/2016	Vol. LXII - 7761
Sheriff's Certificate of Sale (Idaho Club – Parcel 9) – filed 12/22/2016	Vol. LXII - 7764

Sheriff's Certificate of Sale (Idaho Club – Parcel 10) – filed 12/22/2016	. Vol. LXII - 7767
Sheriff's Certificate of Sale (Idaho Club - Parcel 11) - filed 12/22/2016	. Vol. LXII - 7770
Sheriff's Certificate of Sale (Idaho Club - Parcel 12) - filed 12/22/2016	. Vol. LXII - 7773
Sheriff's Certificate of Sale (Idaho Club – Parcel 13) – filed 12/22/2016	. Vol. LXII - 7776
Sheriff's Certificate of Sale (Idaho Club – Parcel 14) – filed 12/22/2016	. Vol. LXII - 7779
Sheriff's Certificate of Sale (Idaho Club – Parcel 15) – filed 12/22/2016	. Vol. LXII - 7782
Sheriff's Certificate of Sale (Idaho Club – Parcel 16) – filed 12/22/2016	. Vol. LXII - 7785
Sheriff's Certificate of Sale (Idaho Club – Parcel 17) – filed 12/22/2016	. Vol. LXII - 7788
Sheriff's Certificate of Sale (Idaho Club – Parcel 19) – filed 12/22/2016	. Vol. LXII - 7791
Sheriff's Certificate of Sale (Idaho Club – Parcel 20) – filed 12/22/2016	. Vol. LXII - 7795
Sheriff's Certificate of Sale (Idaho Club – Parcel 21) – filed 12/22/2016	Vol. LXII - 7798
Sheriff's Certificate of Sale (Idaho Club – Parcel 22) – filed 12/22/2016	Vol. LXII - 7801
Sheriff's Certificate of Sale (Idaho Club – Parcel 23) – filed 12/22/2016	Vol. LXII - 7804
Sheriff's Certificate of Sale (Idaho Club – Parcel 24) – filed 12/22/2016	Vol. LXII - 7807
Sheriff's Certificate of Sale (Idaho Club – Parcel 25) – filed 12/22/2016	Vol. LXII - 7810
Sheriff's Certificate of Sale (Idaho Club – Parcel 26) – filed 12/22/2016	Vol. LXII - 7813
Sheriff's Certificate of Sale (Idaho Club – Parcel 27) – filed 12/22/2016	Vol. LXII - 7816
Sheriff's Certificate of Sale (Idaho Club – Parcel 28) – filed 12/22/2016	Vol. LXII - 7819
Sheriff's Certificate of Sale (Idaho Club – Parcel 29) – filed 12/22/2016	Vol. LXII - 7822
Sheriff's Certificate of Sale (Idaho Club – Parcel 30) – filed 12/22/2016	Vol. LXII - 7825
Sheriff's Certificate of Sale (Idaho Club – Parcel 31) – filed 12/22/2016	Vol. LXII - 7828
Sheriff's Certificate of Sale (Idaho Club – Parcel 32) – filed 12/22/2016	Vol. LXII - 7831
Sheriff's Certificate of Sale (Idaho Club – Parcel 33) – filed 12/22/2016	Vol. LXII - 7834
Sheriff's Certificate of Sale (Idaho Club – Parcel 34) – filed 12/22/2016	Vol. LXII - 7837
Sheriff's Certificate of Sale (Idaho Club – Parcel 35) – filed 12/22/2016	Vol. LXII - 7840
Sheriff's Certificate of Sale (Idaho Club – Parcel 36) – filed 12/22/2016	Vol. LXII - 7843
Sheriff's Certificate of Sale (Idaho Club – Parcel 37) – filed 12/22/2016	Vol. LXII - 7846
Sheriff's Certificate of Sale (Idaho Club – Parcel 38) – filed 12/22/2016	Vol. LXII - 7849
Sheriff's Certificate of Sale (Idaho Club – Parcel 39) – filed 12/22/2016	Vol. LXIV - 7852

Sheriff's Certificate of Sale (Idaho Club - Parcel 40) - filed 12/22/2016	Vol. LXIV - 7855
Sheriff's Certificate of Sale (Idaho Club – Parcel 41) – filed 12/22/2016	Vol. LXIV - 7858
Sheriff's Certificate of Sale (Idaho Club – Parcel 42) – filed 12/22/2016	Vol. LXIV - 7861
Sheriff's Certificate of Sale (Idaho Club – Parcel 43) – filed 12/22/2016	Vol. LXIV - 7864
Sheriff's Certificate of Sale (Idaho Club - Parcel 44) - filed 12/22/2016	Vol. LXIV - 7867
Sheriff's Certificate of Sale (Idaho Club – Parcel 45) – filed 12/22/2016	Vol. LXIV - 7870
Sheriff's Certificate of Sale (Idaho Club - Parcel 46) - filed 12/22/2016	Vol. LXIV - 7873
Sheriff's Certificate of Sale (Idaho Club – Parcel 47) – filed 12/22/2016	Vol. LXIV - 7876
Sheriff's Certificate of Sale (Idaho Club – Parcel 48) – filed 12/22/2016	Vol. LXIV - 7879
Sheriff's Certificate of Sale (Idaho Club – Parcel 49) – filed 12/22/2016	Vol. LXIV - 7881
Sheriff's Certificate of Sale (Idaho Club – Parcel 50) – filed 12/22/2016	Vol. LXIV - 7884
Sheriff's Certificate of Sale (Idaho Club – Parcel 51) – filed 12/22/2016	Vol. LXIV - 7887
Sheriff's Certificate of Sale (Idaho Club – Parcel 52) – filed 12/22/2016	Vol. LXIV - 7890
Sheriff's Certificate of Sale (Idaho Club – Parcel 53) – filed 12/22/2016	Vol. LXIV - 7893
Sheriff's Certificate of Sale (Idaho Club – Parcel 54) – filed 12/22/2016	Vol. LXIV - 7896
Sheriff's Certificate of Sale (Idaho Club – Parcel 55) – filed 12/22/2016	Vol. LXIV - 7899
Sheriff's Certificate of Sale (Idaho Club – Parcel 56) – filed 12/22/2016	Vol. LXIV - 7902
Sheriff's Certificate of Sale (Idaho Club – Parcel 57) – filed 12/22/2016	. Vol. LXIV - 7905
Sheriff's Certificate of Sale (Idaho Club – Parcel 58) – filed 12/22/2016	. Vol. LXIV - 7908
Sheriff's Certificate of Sale (Idaho Club – Parcel 59) – filed 12/22/2016	. Vol. LXIV - 7911
Sheriff's Certificate of Sale (Idaho Club – Parcel 60) – filed 12/22/2016	. Vol. LXIV - 7914
Sheriff's Certificate of Sale (Idaho Club – Parcel 61) – filed 12/22/2016	. Vol. LXIV - 7917
Sheriff's Certificate of Sale (Idaho Club – Parcel 62) – filed 12/22/2016	. Vol. LXIV - 7920
Sheriff's Certificate of Sale (Idaho Club – Parcel 63) – filed 12/22/2016	. Vol. LXIV - 7923
Sheriff's Certificate of Sale (Idaho Club – Parcel 64) – filed 12/22/2016	. Vol. LXIV - 7926
Sheriff's Certificate of Sale (Idaho Club – Parcel 65) – filed 12/22/2016	. Vol. LXIV - 7929
Sheriff's Certificate of Sale (Idaho Club – Parcel 66) – filed 12/22/2016	. Vol. LXIV - 7932
Sheriff's Certificate of Sale (Idaho Club – Parcel 67) – filed 12/22/2016	Vol. LXIV - 7935
Sheriff's Certificate of Sale (Idaho Club – Parcel 68) – filed 12/22/2016  TABLE OF CONTENTS	Vol. LXIV - 7938

Sheriff's Certificate of Sale (Idaho Club - Parcel 69) - filed 12/22/2016
Sheriff's Certificate of Sale (Idaho Club - Parcel 70) - filed 12/22/2016
Sheriff's Certificate of Sale (Idaho Club – Parcel 71) – filed 12/22/2016
Sheriff's Certificate of Sale (Idaho Club – Parcel 72) – filed 12/22/2016
Sheriff's Certificate of Sale (Idaho Club – Parcel 73) – filed 12/22/2016
Sheriff's Certificate of Sale (Idaho Club – Parcel 74) – filed 12/22/2016
Sheriff's Certificate of Sale (Idaho Club - Parcel 75) - filed 12/22/2016
Sheriff's Certificate of Sale (Idaho Club – Parcel 76) – filed 12/22/2016
Sheriff's Certificate of Sale (Idaho Club – Parcel 77) – filed 12/22/2016
Sheriff's Certificate of Sale (Idaho Club – Parcel 78) – filed 12/22/2016
Sheriff's Certificate of Sale (Idaho Club – Parcel 79) – filed 12/22/2016
Sheriff's Certificate of Sale (Idaho Club – Parcel 80) – filed 12/22/2016
Sheriff's Certificate of Sale (Idaho Club – Parcel 81) – filed 12/22/2016
Sheriff's Certificate of Sale (Idaho Club – Parcel 82) – filed 12/22/2016
Sheriff's Certificate of Sale (Idaho Club – Parcel 83) – filed 12/22/2016
Sheriff's Certificate of Sale (Idaho Club – Parcel 84) – filed 12/22/2016
Sheriff's Certificate of Sale (Idaho Club – Parcel 85) – filed 12/22/2016
Sheriff's Certificate of Sale (Idaho Club – Parcel 86) – filed 12/22/2016
Sheriff's Certificate of Sale (Idaho Club – Parcel 87) – filed 12/22/2016
Sheriff's Certificate of Sale (Idaho Club – Parcel 88) – filed 12/22/2016
Sheriff's Certificate of Sale (Idaho Club – Parcel 89) – filed 12/22/2016
Sheriff's Certificate of Sale (Idaho Club – Parcel 90) – filed 12/22/2016
Sheriff's Certificate of Sale (Idaho Club – Parcel 91) – filed 12/22/2016
Sheriff's Certificate of Sale (Idaho Club – Parcel 92) – filed 12/22/2016
Sheriff's Certificate of Sale (Idaho Club – Parcel 93) – filed 12/22/2016
Sheriff's Certificate of Sale (Idaho Club – Parcel 94) – filed 12/22/2016
Sheriff's Certificate of Sale (Idaho Club – Parcel 95) – filed 12/22/2016
Sheriff's Certificate of Sale (Idaho Club – Parcel 96) – filed 12/22/2016
Sheriff's Certificate of Sale (Idaho Club – Parcel 97) – filed 12/22/2016

Sheriff's Certificate of Sale (Idaho Club – Parcel 98) – filed 12/22/2016	Vol. LXV - 8033
Sheriff's Certificate of Sale (Idaho Club – Parcel 99) – filed 12/22/2016	Vol. LXV - 8036
Sheriff's Certificate of Sale (Idaho Club – Parcel 100) – filed 12/22/2016	Vol. LXV - 8039
Sheriff's Certificate of Sale (Idaho Club – Parcel 101) – filed 12/22/2016	Vol. LXV - 8042
Sheriff's Certificate of Sale (Idaho Club – Parcel 102) – filed 12/22/2016	Vol. LXV - 8045
Sheriff's Certificate of Sale (Idaho Club – Parcel 103) – filed 12/22/2016	Vol. LXV - 8048
Sheriff's Certificate of Sale (Idaho Club – Parcel 104) – filed 12/22/2016	Vol. LXV - 8051
Sheriff's Certificate of Sale (Idaho Club – Parcel 105) – filed 12/22/2016	Vol. LXV - 8054
Sheriff's Certificate of Sale (Idaho Club – Parcel 106) – filed 12/22/2016	Vol. LXV - 8057
Sheriff's Certificate of Sale (Idaho Club – Parcel 107) – filed 12/22/2016	Vol. LXV - 8060
Sheriff's Certificate of Sale (Idaho Club – Parcel 108) – filed 12/22/2016	Vol. LXV - 8063
Sheriff's Certificate of Sale (Idaho Club – Parcel 109) – filed 12/22/2016	Vol. LXV - 8066
Sheriff's Certificate of Sale (Idaho Club – Parcel 110) – filed 12/22/2016	Vol. LXV - 8069
Sheriff's Certificate of Sale (Idaho Club – Parcel 111) – filed 12/22/2016	Vol. LXV - 8072
Sheriff's Certificate of Sale (Idaho Club – Parcel 112) – filed 12/22/2016	Vol. LXV - 8075
Sheriff's Certificate of Sale (Idaho Club – Parcel 113) – filed 12/22/2016	Vol. LXV - 8078
Sheriff's Certificate of Sale (Idaho Club - Parcel 114) - filed 12/22/2016	Vol. LXV - 8081
Sheriff's Certificate of Sale (Idaho Club – Parcel 115) – filed 12/22/2016	Vol. LXV - 8084
Sheriff's Certificate of Sale (Idaho Club - Parcel 116) - filed 12/22/2016	Vol. LXV - 8087
Sheriff's Certificate of Sale (Idaho Club – Parcel 117) – filed 12/22/2016	Vol. LXV - 8090
Sheriff's Certificate of Sale (Idaho Club – Parcel 118) – filed 12/22/2016	Vol. LXV - 8093
Sheriff's Certificate of Sale (Idaho Club – Parcel 119) – filed 12/22/2016	Vol. LXV – 8097
Sheriff's Certificate of Sale (Idaho Club – Parcel 120) – filed 12/22/2016	Vol. LXV - 8100
Sheriff's Certificate of Sale (Idaho Club – Parcel 122) – filed 12/22/2016	Vol. LXV - 8103
Sheriff's Certificate of Sale (Idaho Club – Parcel 123) – filed 12/22/2016	Vol. LXV - 8106
Sheriff's Certificate of Sale (Idaho Club – Parcel 124) – filed 12/22/2016	Vol. LXV - 8109
Sheriff's Certificate of Sale (Idaho Club – Parcel 125) – filed 12/22/2016	Vol. LXV - 8112
Sheriff's Certificate of Sale (Idaho Club – Parcel 126) – filed 12/22/2016	Vol. LXV - 8115
Sheriff's Certificate of Sale (Idaho Club – Parcel 127) – filed 12/22/2016	Vol. LXV - 8118

Sheriff's Certificate of Sale (Idaho Club – Parcel 128) – filed 12/22/2016	Vol. LXV - 8121
Sheriff's Certificate of Sale (Idaho Club – Parcel 129) – filed 12/22/2016	. Vol. LXVI - 8124
Sheriff's Certificate of Sale (Idaho Club – Parcel 130) – filed 12/22/2016	Vol. LXVI - 8127
Sheriff's Certificate of Sale (Idaho Club – Parcel 131) – filed 12/22/2016	Vol. LXVI - 8130
Sheriff's Certificate of Sale (Idaho Club – Parcel 132) – filed 12/22/2016	Vol. LXVI - 8133
Sheriff's Certificate of Sale (Idaho Club – Parcel 133) – filed 12/22/2016	Vol. LXVI - 8136
Sheriff's Certificate of Sale (Idaho Club – Parcel 134) – filed 12/22/2016	Vol. LXVI - 8139
Sheriff's Certificate of Sale (Idaho Club – Parcel 135) – filed 12/22/2016	Vol. LXVI - 8142
Sheriff's Certificate of Sale (Idaho Club – Parcel 136) – filed 12/22/2016	Vol. LXVI - 8145
Sheriff's Certificate of Sale (Idaho Club – Parcel 137) – filed 12/22/2016	. Vol. LXVI - 8148
Sheriff's Certificate of Sale (Idaho Club – Parcel 138) – filed 12/22/2016	Vol. LXVI - 8151
Sheriff's Certificate of Sale (Idaho Club – Parcel 139) – filed 12/22/2016	Vol. LXVI - 8154
Sheriff's Certificate of Sale (Idaho Club – Parcel 140) – filed 12/22/2016	Vol. LXVI - 8157
Sheriff's Certificate of Sale (Idaho Club – Parcel 141) – filed 12/22/2016	Vol. LXVI - 8160
Sheriff's Certificate of Sale (Idaho Club – Parcel 142) – filed 12/22/2016	Vol. LXVI - 8163
Sheriff's Certificate of Sale (Idaho Club – Parcel 143) – filed 12/22/2016	Vol. LXVI - 8166
Sheriff's Certificate of Sale (Idaho Club – Parcel 144) – filed 12/22/2016	Vol. LXVI - 8169
Sheriff's Certificate of Sale (Idaho Club – Parcel 145) – filed 12/22/2016	Vol. LXVI - 8172
Sheriff's Certificate of Sale (Idaho Club – Parcel 146) – filed 12/22/2016	Vol. LXVI - 8175
Sheriff's Certificate of Sale (Idaho Club – Parcel 147) – filed 12/22/2016	Vol. LXVI - 8178
Sheriff's Certificate of Sale (Idaho Club – Parcel 148) – filed 12/22/2016	Vol. LXVI - 8181
Sheriff's Certificate of Sale (Idaho Club – Parcel 149) – filed 12/22/2016	Vol. LXVI - 8184
Sheriff's Certificate of Sale (Idaho Club – Parcel 150) – filed 12/22/2016	Vol. LXVI - 8187
Sheriff's Certificate of Sale (Idaho Club – Parcel 151) – filed 12/22/2016	Vol. LXVI - 8190
Sheriff's Certificate of Sale (Idaho Club – Parcel 152) – filed 12/22/2016	Vol. LXVI - 8193
Sheriff's Certificate of Sale (Idaho Club – Parcel 153) – filed 12/22/2016	Vol. LXVI - 8196
Sheriff's Certificate of Sale (Idaho Club – Parcel 154) – filed 12/22/2016	Vol. LXVI - 8199
Sheriff's Certificate of Sale (Idaho Club – Parcel 155) – filed 12/22/2016	Vol. LXVI - 8202
Sheriff's Certificate of Sale (Idaho Club – Parcel 156) – filed 12/22/2016	Vol. LXVI - 8205

Sheriff's Certificate of Sale (Idaho Club – Parcel 157) – filed 12/22/2016	. Vol. LXVI - 8208
Sheriff's Certificate of Sale (Idaho Club – Parcel 158) – filed 12/22/2016	Vol. LXVI - 8211
Sheriff's Certificate of Sale (Idaho Club – Parcel 159) – filed 12/22/2016	Vol. LXVI - 8214
Sheriff's Certificate of Sale (Idaho Club – Parcel 163) – filed 12/22/2016	Vol. LXVI - 8219
Sheriff's Certificate of Sale (Idaho Club – Parcel 177) – filed 12/22/2016	Vol. LXVI - 8223
Application and Declaration of Richard L. Stacey for Writ of Execution Against JV, LLC – filed 01/8228	09/2017 Vol. I -
Writ of Execution Against JV, LLC – filed 01/09/2017	Vol. LXVI - 8232
Amended Notice of Appeal by JV, LLC IAR 17 (m), Request for Additional Clerk's Transcripts, and Court Reporter's Transcript – filed 01/13/2017	
Valiant Idaho, LLC's Amended Request for Additional Transcript and Record on Appeal – filed 01/3 - 8254	80/2017 Vol. LXVII
Writ of Execution Against JV, LLC for Boundary County – filed 01/30/2017	Vol. LXVII - 8262
Valiant Idaho, LLC's Motion to Enforce Judgment Under IAR 13 (b)(10) and 13 (b)(13) – filed 02/08 - 8268	8/2017 Vol. LXVII
Memorandum in Support of Valiant Idaho, LLC's Motion to Enforce Judgment Under IAR 13 (b)(10 02/08/2017	
Declaration of Richard L. Stacey in Support of Valiant Idaho, LLC's Motion to Enforce Judgment Ur 13 (b)(13) – filed 02/08/2017	• • • •
Declaration of Richard L. Stacey in Support of Valiant Idaho, LLC's Motion to Enforce Judgment Ur. 13 (b)(13) (Continued) – filed 02/08/2017	
Declaration of Richard L. Stacey in Support of Valiant Idaho, LLC's Motion to Enforce Judgment Un 13 (b)(13) (Continued) – filed 02/08/2017	
Declaration of Richard L. Stacey in Support of Valiant Idaho, LLC's Motion to Enforce Judgment Un 13 (b)(13) (Continued) – filed 02/08/2017	
JV, LLC's Motion and Application for Stay of Execution Upon Posting a Cash Deposit by JV, LLC [1 02/14/2017	
Errata to JV, LLC's Motion and Application for Stay of Execution Upon Posting a Cash Deposit by J – filed 02/15/2017	
Valiant Idaho, LLC's Notice of Non-Objection to JV, LLC's Motion and Application for Stay of Exec Cash Deposit, and Errata Thereto – filed 02/16/2017	
VP, Inc.'s Memorandum in Opposition to Valiant Idaho, LLC's Motion to Enforce Judgment – filed 0 8746	2/17/2017 Vol. LXX -
Declaration of Richard Villelli in Opposition to Valiant Idaho, LLC's Motion to Enforce Judgment – LXX - 8756	filed 02/17/2017 Vol.

Declaration of Richard Villelli in Opposition to Valiant Idaho, LLC's Motion to Enforce Judgment (Continued) – filed 02/17/2017
Declaration of Daniel Keyes in Support of Opposition to Valiant Idaho, LLC's Motion to Enforce Judgment – filed 02/17/2017
Order re: JV, LLC's Motion and Application for Stay of Execution Upon Posting a Cash Deposit – filed 02/21/2017 Vol. LXXI - 8822
Memorandum in Reply to VP, Inc.'s Opposition to Valiant Idaho, LLC's Motion to Enforce Judgment Under IAR 13 (b)(10) and 13 (b)(13) – filed 02/22/2017
Declaration of Richard L. Stacey in Support of Memorandum in Reply to VP, Inc.'s Opposition to Valiant Idaho, LLC's Motion to Enforce Judgment Under IAR 13 (b)(10) and 13 (b)(13) – Faxed copy filed 02/22/2017 Vol. LXXI - 8841
Declaration of Richard L. Stacey in Support of Memorandum in Reply to VP, Inc.'s Opposition to Valiant Idaho, LLC's Motion to Enforce Judgment Under IAR 13 (b)(10) and 13 (b)(13) – Original filed 02/23/2017 Vol. LXXI - 8845
Declaration of Richard L. Stacey in Support of Memorandum in Reply to VP, Inc.'s Opposition to Valiant Idaho, LLC's Motion to Enforce Judgment Under IAR 13 (b)(10) and 13 (b)(13) (Continued) – Original filed 02/23/2017 Vol. LXXII - 8908
Declaration of Richard L. Stacey in Support of Memorandum in Reply to VP, Inc.'s Opposition to Valiant Idaho, LLC's Motion to Enforce Judgment Under IAR 13 (b)(10) and 13 (b)(13) (Continued) – Original filed 02/23/2017 Vol. LXXIII - 9044
Declaration of Richard L. Stacey in Support of Memorandum in Reply to VP, Inc.'s Opposition to Valiant Idaho, LLC's Motion to Enforce Judgment Under IAR 13 (b)(10) and 13 (b)(13) (Continued) – Original filed 02/23/2017 Vol. LXXIV - 9180
Declaration of Richard L. Stacey in Support of Memorandum in Reply to VP, Inc.'s Opposition to Valiant Idaho, LLC's Motion to Enforce Judgment Under IAR 13 (b)(10) and 13 (b)(13) (Continued) – Original filed 02/23/2017 Vol. LXXV - 9318
Memorandum in Reply to VP, Inc.'s Opposition to Valiant Idaho, LLC's Motion to Enforce Judgment Under IAR 13 (b)(10) and 13 (b)(13) – filed 02/23/2017
Memorandum Decision and Order Granting Valiant Idaho, LLC's Motion to Enforce Judgment – filed 03/06/2017 Vol. LXXV - 9341
Writ of Assistance – filed 03/06/2017
Motion for Order Allowing Use and Access of Parcels 1 and 2 and Application for Stay of Enforcement of Order Granting Valiant Idaho, LLC's Motion to Enforce Judgment – filed 03/07/2017
Memorandum in Support of Motion for Order Allowing Use and Access of Parcels 1 and 2 and Application for Stay of Enforcement of Order Granting Valiant Idaho, LLC's Motion to Enforce Judgment – filed 03/07/2017 Vol. LXXV - 9388
Declaration of Richard Villelli in Support of Motion for Order Allowing Use and Access of Parcels 1 and 2 and Application for Stay of Enforcement of Order Granting Valiant Idaho, LLC's Motion to Enforce Judgment – filed 03/07/2017 . Vol. LXXV - 9394
Valiant Idaho, LLC's Motion to Clarify Court's Memorandum Decision and Order Granting Valiant Idaho, LLC's Motion to Enforce Judgment – filed 03/20/2017
Memorandum in Support of Valiant Idaho, LLC's Motion to Clarify Court's Memorandum Decision and Order Granting Valiant Idaho, LLC's Motion to Enforce Judgment – filed 03/20/2017

Idaho, LLC's Motion to Enforce Judgment – filed 03/20/2017	
Order Requesting Response Brief from Valiant Idaho, LLC – filed 03/27/2017	. Vol. LXXV - 9413
Valiant Idaho, LLC's Notice of Hearing on VP, Incorporated's Motion for Order Allowing Use and 2, etc. – filed 03/28/2017	
Valiant Idaho, LLC's Application for an Extension to Respond to VP, Incorporated's Motion for Ordacess of Parcels 1 and 2, and Application for Stay of Enforcement of Order Granting Motion to En 03/28/2017	force Judgment - filed
Order on Valiant Idaho, LLC's Application for an Extension to Respond to VP, Incorporated's Motivuse and Access of Parcels 1 and 2 – filed 03/28/2017	
VP, Inc.'s Memorandum in Opposition to Valiant Idaho, LLC's Motion to Clarify Court's Memoran and Granting Valiant Idaho, LLC's Motion to Enforce Judgment – filed 03/29/2017	
Valiant Idaho, LLC's Memorandum in Reply to VP, Incorporated's Opposition to Motion to Clarify Decision and Order Granting Valiant Idaho, LLC's Motion to Enforce Judgment – filed 04/03/2017	
Sheriff's Certificate on Return of Service, Writ of Execution – filed 04/06/2017	Vol. LXXV - 9446
Writ of Execution Against JV, LLC – filed 04/06/2017	Vol. LXXVI - 9448
Notice to Counsel – filed 04/06/2017	Vol. LXXVI - 9453
Declaration of William Haberman in Support of Valiant Idaho, LLC's Memorandum in Opposition to Motion for Order Allowing Use and Access of Parcels 1 and 2, and Application for Stay of Enforcer Motion to Enforce Judgment – filed 04/11/2017	ent of Order Granting
Declaration of William Haberman in Support of Valiant Idaho, LLC's Memorandum in Opposition to Motion for Order Allowing Use and Access of Parcels 1 and 2, and Application for Stay of Enforcem Motion to Enforce Judgment – filed 04/11/2017	ent of Order Granting
Declaration of Steven B. Cordes, P.E., in Support of Valiant Idaho, LLC's Memorandum in Opposition for Order Allowing Use and Access of Parcels 1 and 2, and Application for Stay of Enforcem Motion to Enforce Judgment – filed 04/11/2017	ent of Order Granting
Writ of Assistance – filed 04/11/2017 V	ol. LXXVII - 9635
Declaration of Jason Davis, Bonner County Deputy Sheriff – filed 04/11/2017 V	ol. LXXVII - 9662
Valiant Idaho, LLC's Memorandum in Opposition to VP, Incorporated's Motion for Order Allowing Parcels 1 and 2, and Application for Stay of Enforcement of Order Granting Motion to Enforce Judgr Vol. LXXVII - 9665	
Valiant Idaho, LLC's Motion for a Temporary Restraining Order and Preliminary Injunction Against 04/13/2017	
Valiant Idaho, LLC's Memorandum in Support of Motion for a Temporary Restraining Order and Pre Against VP, Incorporated – filed 04/13/2017	
Declaration of Richard L. Stacey in Support of Valiant Idaho, LLC's Motion for a Temporary Restrai Preliminary Injunction Against VP, Incorporated – filed 04/13/2017	

Declaration of William Haberman in Support of Valiant Idaho, LLC's Motion for a Temporary Restraining Order and Preliminary Injunction Against VP, Incorporated – filed 04/13/2017
Order on Valiant Idaho, LLC's Motion for a Temporary Restraining Order Against VP, Incorporated – filed 04/13/2017 Vol. LXXVII - 9707
Valiant Idaho, LLC's Notice of Depost – filed 04/13/2017
Motion to Dissolve Temporary Restraining Order – filed 04/13/2017
Memorandum in Support of Motion to Dissolve Temporary Restraining Order - filed 04/14/2017. Vol. LXXVIII - 9716
Motion to Enlarge Time to Respond to VP, Incorporated's Motion to Dissolve Temporary Restraining Order – filed 04/17/2017
Declaration of Chad M. Nicholson in Support of Valiant Idaho, LLC's Motion to Enlarge Time to Respond to VP, Incorporated's Motion to Dissolve Temporary Restraining Order – filed 04/17/2017
Order Granting Motion to Enlarge Time to Respond to VP, Incorporated's Motion to Dissolve Temporary Restraining Order – filed 04/17/2017
Reply Memorandum in Support of Motion for Order Allowing Use and Access of Parcels 1 and 2 and Application for Stay of Enforcement of Order Granting Valiant Idaho, LLC's Motion to Enforce Judgment – filed 04/17/2017 Vol. LXXVIII - 9745
Declaration of Richard Villelli in Support of Reply Memorandum in Support of Motion for Order Allowing Use and Access of Parcels 1 and 2 and Application for Stay of Enforcement of Order Granting Valiant Idaho, LLC's Motion to Enforce Judgment – filed 04/18/2017
Valiant Idaho, LLC's Memorandum in Opposition to VP, Incorporated's Motion to Dissolve Temporary Restraining Order – filed 04/18/2017
Declaration of Richard L. Stacey in Support of Valiant Idaho, LLC's Memorandum in Opposition to VP, Incorporated's Motion to Dissolve Temporary Restraining Order – filed 04/18/2017
Declaration of William Haberman in Support of Valiant Idaho, LLC's Memorandum in Opposition to VP, Incorporated's Motion to Dissolve Temporary Restraining Order – filed 04/18/2017
Order Extending the Temporary Restraining Order Against VP, Incorporated – filed 04/20/2017 Vol. LXXVIII - 9819
Corrected Certificate of Mailing – filed 04/21/2017
Certificate of Mailing – filed 04/21/2017
Objection to Lodged Record and Objection to Certificate of Mailing of Clerk's Record – filed 04/25/2017 Vol. LXXVIII - 9825
Notice of Hearing on North Idaho Resorts, LLC and VP, Inc.'s Objection to Lodged Record and Objection to Certificate of Mailing of Clerk's Record – filed 04/26/2017
Notice of Filing Proposed Order – filed 04/26/2017
Objection to Lodged Record and Objection to Certificate of Mailing of Clerk's Record – filed 04/26/2017 Vol. LXXIX - 9844
Order on Valiant Idaho, LLC's Motion for an Injunction Against VP, Incorporated - filed 04/26/2017 Vol. LXXIX - 9853
Memorandum Decision re: Valiant Idaho, LLC's Motion to Clarify – filed 04/27/2017 Vol. LXXIX - 9861

Order Granting Injunction – filed 04/28/2017	Vol. LXXIX - 9871
Order Granting Appellants VP, Incorporated's and North Idaho Resorts, LLC's Objeto Certificate of Mailing – filed 05/01/2017	
Valiant Idaho, LLC's Notice of Objection to the Consolidated Clerk's Record on Ap 9883	ppeal – filed 05/02/2017 Vol. LXXIX -
Order Granting Respondent Valiant Idaho, LLC's Objection to the Consolidated Cle	
Order Partially Vacating the Court's May 1, 2017 Order Granting NIR's and VP's O 05/03/2017	
JV, LLC's Objection to Clerk's Record and motion to Correct and Make Additions to Vol. LXXIX - 9907	to Clerk's Record – filed 05/04/2017
Order Granting Appellant JV, LLC's Objection to Clerk's Record and Motion to Ma 05/05/2017	
Amended Notice of Appeal – filed 05/25/2017	Vol. LXXIX - 9931
Clerk's Certificate of Record – dated XX/XX/2017	Vol. LXXIX - 9947
Clerk's Certificate of Exhibits – dated 04/28/2017	Vol. LXXIX - 9948
Clerk's Certificate of Service – dated 04/28/2017	Vol. LXXIX - 9955

### INDEX

Acceptance of Service by VP, Incorporated of Valiant Idaho, LLC's Counterclaim, Cross-claim and Third Party Complaint for Judicial Foreclosure – filed 10/03/2014
ACI Northwest, Inc.'s Responsive Pleading to Valiant Idaho, LLC's Counterclaim, Cross-Claim, and Third-Party Complaint for Judicial Foreclosure – filed 09/29/2014
Acknowledgment of Service of Summons and Complaint (North Idaho Resorts, LLC) - filed 04/07/2010 Vol. II - 199
Acknowledgment of Service of Summons and Complaint (VP Inc.) – filed 04/07/2010
Administrative Order – filed 09/27/2011
Affidavit of Charles Reeves in Support of R.E. Loans, LLC's Motions for Summary Judgment – filed 04/29/2014Vol. V - 551
Affidavit of Charles W. Reeves – filed 01/20/2015
Affidavit of Charles W. Reeves (Continued) – filed 01/20/2015
Affidavit of Farley Dakan in Support of R.E. Loans, LLC's Motions for Summary Judgment – filed 04/29/2014. Vol. IV - 532
Affidavit of James Berry on Behalf of JV, LLC - filed 08/26/2015
Affidavit of James Berry on Behalf of JV, LLC in Opposition to Valiant Idaho, LLC's Third Motion for Summary Judgment – filed 10/13/2015
Affidavit of Non-Military Service in Support of Motion for Entry of Default of Amy Korengut – filed 12/08/2014 Vol. XI - 1409
Affidavit of Richard L. Stacey in Support of R.E. Loans, LLC's Motion to Lift Automatic Stay – filed 06/26/2013 Vol. III - 343
Affidavit of Richard L. Stacey in Support of R.E. Loans, LLC's Motion for Entry of Default (Genesis Golf Builders) – filed 08/12/2013
Affidavit of Service – filed 03/11/2011
Affidavit of Service – filed 10/20/2014
Affidavit of Service (First American Title) – filed 10/05/2015
Affidavit of Service (Sandpoint Title Insurance) – filed 10/05/2015
Affidavit of Service (Second on First American Title) – filed 10/05/2015
Affidavit of Stanley J. Tharp in Support of Defendant Wells Fargo's Motion to Dismiss with Prejudice – filed 01/23/2012
Affidavit of Susan P. Weeks in Support of North Idaho Resorts, LLC's Motion for Entry of Default (Genesis Golf Ruilders) - filed 10/25/2013

Affidavit of Susan P. Weeks in Support of North Idaho Resorts, LLC and VP, Inc.'s Motion to Reconsider and Motion to Alter and Amend Judgment – filed 08/19/2015Vol. XXVII - 3133
Affidavit of Toby McLaughlin in Support of Third Party Defendant Panhandle Management Incorporated's Motion to Dismiss Claim Asserted by Third Party Plaintiff JV, LLC – filed 11/07/2014
Affidavit of Toby McLaughlin in Support of Third Party Defendant Idaho Club Homeowner's Association Inc.'s Motion to Dismiss Claim Asserted by Third Party Plaintiff JV, LLC – filed 11/07/2014Vol. IX - 1100
Amended Notice of Appeal – filed 05/25/2017
Amended Notice of Appeal by JV, LLC IAR 17 (m), Request for Additional Clerk's Transcripts, and Request for Additional Court Reporter's Transcript – filed 01/13/2017
Amended Notice of Hearing on Valiant Idaho, LLC's Motion for Summary Judgment Against JV, LLC and VP, Incorporated – filed 02/13/2015
Amended Notice of Trial – filed 10/21/2015
Answer to Valiant Idaho, LLC's Counterclaim, Cross-claim and Third Party Complaint for Judicial Foreclosure – filed 09/15/2014
Answer, Counterclaims, Cross-claims and Third Party Complaint of Defendant ACI Northwest, Inc. – filed 08/09/2010
Application and Declaration of Richard L. Stacey for Writ of Execution – filed 10/05/2016 Vol. LIV - 6608
Application and Declaration of Richard L. Stacey for Writ of Execution Against North Idaho Resorts, LLC – filed 10/06/2016
Application and Declaration of Richard L. Stacey for Writ of Execution Against JV, LLC – filed 10/06/2016 Vol. LVI - 6812
Application and Declaration of Richard L. Stacey for Writ of Execution Against VP, Incorporated – filed 10/06/2016
Application and Declaration of Richard L. Stacey for Writ of Execution Against JV, LLC for Boundary County – filed 10/13/2016
Application and Declaration of Richard L. Stacey for Writ of Execution Against North Idaho Resorts, LLC for Boundary County – filed 10/13/2016
Application and Declaration of Richard L. Stacey for Writ of Execution Against VP, Incorporated for Boundary County - filed 10/13/2016
Application and Declaration of Richard L. Stacey for Writ of Execution Against JV, LLC – filed 01/09/2017 Vol. I - 8228
Assignment of District Court Cases – filed 11/15/2011
Cash Bond posted by JV, LLC \$21,154.60 – posted 11/02/2016
Certificate of Mailing – filed 04/21/2017
Clerk's Certificate of Exhibits – dated 04/28/2017
Clerk's Certificate of Record – dated XX/XX/2017

Clerk's Certificate of Service – dated 04/28/2017	Vol. LXXIX - 9955
Clerk's Entry of Default (Genesis Golf Builders) – filed 08/15/2013	Vol. III - 389
Clerk's Entry of Default (Genesis Golf Builders) – filed 11/01/2013	Vol. III - 433
Clerk's Entry of Default (Genesis Golf Builders, Inc.) - filed 08/29/2013	Vol. III - 397
Clerk's Entry of Default Against Amy Korengut - filed 12/10/2014	Vol. XII - 1498
Clerk's Entry of Default Against Bar K, Inc filed 02/03/2015	Vol. XXI - 2356
Clerk's Entry of Default Against C.E. Kramer Crane & Contracting, Inc filed 12/10/2014	Vol. XII - 1518
Clerk's Entry of Default Against Cross-defendant T-O Engineers, Inc filed 09/26/2014	Vol. VII - 900
Clerk's Entry of Default Against Genesis Golf Builders, Inc filed 12/10/2014	Vol. XII - 1511
Clerk's Entry of Default Against Independent Mortgage Ltd. Co filed 01/06/2015	Vol. XIII - 1636
Clerk's Entry of Default Against Montaheno Investments, LLC - filed 12/10/2014	Vol. XII - 1504
Clerk's Entry of Default Against Netta Source, LLC – filed 12/10/2014	Vol. XII - 1530
Clerk's Entry of Default Against Russ Capital Group, LLC - filed 12/10/2014	Vol. XII - 1524
Clerk's Entry of Default Against Third Party Defendant Pend Oreille Bonner Development Hold	
Clerk's Entry of Default Against Third Party Defendants Frederick J. Grant and Christine Grant XXIV - 2777	- filed 05/29/2015 Vol.
Clerk's Entry of Default Against Timberline Investments, LLC - filed 01/06/2015	Vol. XIII - 1642
Clerk's Record on Appeal	Vol. I - 2
Complaint – filed 10/13/2009	Vol. I - 172
Complaint for Judicial Foreclosure – filed 11/19/2014	Vol. X - 1242
Corrected Certificate of Mailing – filed 04/21/2017	Vol. LXXVIII - 9823
Cross-defendant, VP, Incorporated's Request for Extension of Time to Answer or Otherwise Plea Amended Answer to Allege a Counter-Claim and Cross-Claim and to Serve Third Party – filed 1 1377	
Declaration of Barney Ng in Support of Valiant Idaho, LLC's Reply to North Idaho Resorts, LLC incorporated's Opposition to Valiant, Idaho, LLC's Third Motion for Summary Judgment – filed XXXIII - 3906	
Declaration of Barney Ng in Support of Valiant Idaho, LLC's Third Motion for Summary Judgm	
Declaration of C. Dean Shafer in Support of Valiant Idaho, LLC's Motion for Entry of Final Judg	=

07/22/2015
Declaration of C. Dean Shafer in Support of Valiant Idaho, LLC's Motion to Alter, Amend and/or Reconsider the Order of Sale of Real Property – filed 08/19/2015
Declaration of Chad M. Nicholson dated October 16, 2015 – filed 10/16/2015Vol. XXXII - 3870
Declaration of Chad M. Nicholson dated October 20, 2015 – filed 10/20/2015
Declaration of Chad M. Nicholson in Support of R.E. Loans, LLC's Motion for Summary Judgment Against Cross-claimant ACI Northwest, Inc. – filed 04/29/2014
Declaration of Chad M. Nicholson in Support of Valiant Idaho, LLC's Motion to Alter, Amend and/or Reconsider the Order of Sale of Real Property – filed 08/19/2015
Declaration of Chad M. Nicholson in Support of Valiant Idaho, LLC's Reply Memoranda re: Motions <i>In Limine</i> – filed 12/28/2015
Declaration of Chad M. Nicholson in Support of Valiant Idaho, LLC's Motion to Enlarge Time to Respond to VP, Incorporated's Motion to Dissolve Temporary Restraining Order – filed 04/17/2017
Declaration of Charles W. Reeves in Support of Valiant Idaho, LLC's Motion for an Order of Sale of Real Property – filed 07/22/2015
Declaration of Charles W. Reeves in Support of Valiant Idaho, LLC's Motion to Alter, Amend and/or Reconsider the Order of Sale of Real Property – filed 08/19/2015
Declaration of Daniel Keyes in Support of Opposition to Valiant Idaho, LLC's Motion to Enforce Judgment – filed 02/17/2017
Declaration of Daniel M. Keyes in Support of VP and NIR's Opposition to Valiant Idaho's Motion for Sanctions – filed 08/24/2016
Declaration of Jason Davis, Bonner County Deputy Sheriff – filed 04/11/2017
Declaration of Jeff R. Sykes in Support of Valiant Idaho, LLC's Motion for Entry of Default Against Cross-defendant T-O Engineers, Inc. – filed 09/26/2014
Declaration of Jeff R. Sykes in Support of Valiant Idaho, LLC's Motion for Entry of Default Against Third Party Defendant Pend Oreille Bonner Development Holdings, Inc. – filed 10/03/2014
Declaration of Jeff R. Sykes in Support of Valiant Idaho, LLC's Motion for Summary Judgment Against JV, LLC; North Idaho Resorts, LLC; and VP, Incorporated – filed 01/20/2015
Declaration of Jeff R. Sykes in Support of Valiant Idaho, LLC's Motion for Summary Judgment Against JV, LLC; North Idaho Resorts, LLC; and VP, Incorporated (Continued) – filed 01/20/2015
Declaration of Jeff R. Sykes in Support of Valiant Idaho, LLC's Motion for Entry of Default Against Third Party  Defendant Bar K, Inc. – filed 02/02/2015
Declaration of Jeff R. Sykes in Support of Valiant Idaho, LLC's Motion for Entry of Final Judgment – filed 05/20/2015  Vol. XXIII - 2612
Declaration of Jeff R. Sykes in Support of Valiant Idaho, LLC's Motion for Entry of Default Against Third Party Defendants Frederick J. Grant and Christine Grant – filed 05/22/2015

Declaration of Jeff R. Sykes in Support of Valiant Idaho, LLC's Memorandum in Opposition to VP, Inc.'s Motion for a New Trial – filed 08/10/2016
Declaration of Pamela Lemieux in Support of Valiant Idaho, LLC's Motion for Entry of Default Against Third Party Defendants Frederick J. Grant and Christine Grant – filed 05/22/2015
Declaration of Richard L. Stacey in Support of Memorandum in Reply to VP, Inc.'s Opposition to Valiant Idaho, LLC's Motion to Enforce Judgment Under IAR 13 (b)(10) and 13 (b)(13) – Faxed copy filed 02/22/2017 Vol. LXXI - 8841
Declaration of Richard L. Stacey in Support of Memorandum in Reply to VP, Inc.'s Opposition to Valiant Idaho, LLC's Motion to Enforce Judgment Under IAR 13 (b)(10) and 13 (b)(13) – Original filed 02/23/2017 Vol. LXXI - 8845
Declaration of Richard L. Stacey in Support of Memorandum in Reply to VP, Inc.'s Opposition to Valiant Idaho, LLC's Motion to Enforce Judgment Under IAR 13 (b)(10) and 13 (b)(13) (Continued) – Original filed 02/23/2017 Vol. LXXII - 8908
Declaration of Richard L. Stacey in Support of Memorandum in Reply to VP, Inc.'s Opposition to Valiant Idaho, LLC's Motion to Enforce Judgment Under IAR 13 (b)(10) and 13 (b)(13) (Continued) – Original filed 02/23/2017 Vol. LXXIII - 9044
Declaration of Richard L. Stacey in Support of Memorandum in Reply to VP, Inc.'s Opposition to Valiant Idaho, LLC's Motion to Enforce Judgment Under IAR 13 (b)(10) and 13 (b)(13) (Continued) – Original filed 02/23/2017 Vol. LXXIV - 9180
Declaration of Richard L. Stacey in Support of Memorandum in Reply to VP, Inc.'s Opposition to Valiant Idaho, LLC's Motion to Enforce Judgment Under IAR 13 (b)(10) and 13 (b)(13) (Continued) – Original filed 02/23/2017 Vol. LXXV - 9318
Declaration of Richard L. Stacey in Support of Motion to Substitute Valiant, Idaho LLC in Place of R.E. Loans, LLC as the Real Party in Interest – filed 07/21/2014
Declaration of Richard L. Stacey in Support of Motion to Substitute Valiant Idaho, LLC in Place of Wells Fargo Capital Finance, LLC as the Real Party in Interest – filed 08/18/2014
Declaration of Richard L. Stacey in Support of Motion to Substitute Valiant Idaho, LLC in Place of Mortgage Fund '08 LLC as the Real Party in Interest – filed 10/06/2014
Declaration of Richard L. Stacey in Support of Motion to Substitute Valiant Idaho, LLC in Place of Pensco Trust Co. as the Real Party in Interest – filed 10/06/2014
Declaration of Richard L. Stacey in Support of R.E. Loans, LLC's Motion for Summary Judgment Against Cross-claimant R.C. Worst & Company, Inc. – filed 04/29/2014
Declaration of Richard L. Stacey in Support of Valiant Idaho, LLC's Motion for Entry of Default Against Counter- Defendant Genesis Golf Builders, Inc. – filed 12/08/2014
Declaration of Richard L. Stacey in Support of Valiant Idaho, LLC's Motion for Entry of Default Against Third Party Defendant Amy Korengut – filed 12/08/2014Vol. XI - 1399
Declaration of Richard L. Stacey in Support of Valiant Idaho, LLC's Motion for Entry of Default Against Third Party Defendant Independent Mortgage Ltd. Co. – filed 12/08/2014
Declaration of Richard L. Stacey in Support of Valiant Idaho, LLC's Motion for Entry of Default Against Third Party Defendant C.E. Kramer Crane & Contracting, Inc. – filed 12/08/2014

Declaration of Richard L. Stacey in Support of Valiant Idaho, LLC's Motion for Entry of Default Against Third Party  Defendant Netta Source, LLC – filed 12/08/2014
Declaration of Richard L. Stacey in Support of Valiant Idaho, LLC's Motion for Entry of Default Against Third Party  Defendant Montaheno Investments, LLC – filed 12/08/2014
Declaration of Richard L. Stacey in Support of Valiant Idaho, LLC's Motion for Entry of Default Against Third Party  Defendant Russ Capital Group, LLC – filed 12/08/2014
Declaration of Richard L. Stacey in Support of Valiant Idaho, LLC's Motion for Entry of Default Against Third Party  Defendant Timberline Investments, LLC – filed 12/22/2014
Declaration of Richard L. Stacey in Support of Valiant Idaho, LLC's Motions <i>In Limine</i> – filed 12/15/2015 Vol. XXXV - 4057
Declaration of Richard L. Stacey in Support of Valiant Idaho, LLC's Memorandum of Costs and Attorney's Fees – filed 07/06/2016
Declaration of Richard L. Stacey in Support of Valiant Idaho, LLC's Memorandum of Costs and Attorney's Fees – filed 07/06/2016
Declaration of Richard L. Stacey in Support of Valiant Idaho, LLC's Motion for Relief from Automatic Stay – filed 09/21/2016
Declaration of Richard L. Stacey in Support of Valiant Idaho, LLC's Memorandum of Costs and Attorneys' Fees Against JV, LLC – filed 11/25/2016Vol. LX - 7442
Declaration of Richard L. Stacey in Support of Valiant Idaho, LLC's Motion to Enforce Judgment Under IAR 13 (b)(10) and 13 (b)(13) – filed 02/08/2017
Declaration of Richard L. Stacey in Support of Valiant Idaho, LLC's Motion to Enforce Judgment Under IAR 13 (b)(10) and 13 (b)(13) (Continued) – filed 02/08/2017
Declaration of Richard L. Stacey in Support of Valiant Idaho, LLC's Motion to Enforce Judgment Under IAR 13 (b)(10) and 13 (b)(13) (Continued) – filed 02/08/2017
Declaration of Richard L. Stacey in Support of Valiant Idaho, LLC's Motion to Enforce Judgment Under IAR 13 (b)(10) and 13 (b)(13) (Continued) – filed 02/08/2017
Declaration of Richard L. Stacey in Support of Valiant Idaho, LLC's Motion for a Temporary Restraining Order and Preliminary Injunction Against VP, Incorporated – filed 04/13/2017
Declaration of Richard L. Stacey in Support of Valiant Idaho, LLC's Memorandum in Opposition to VP, Incorporated's Motion to Dissolve Temporary Restraining Order – filed 04/18/2017
Declaration of Richard Stacey in Support of Valiant Idaho, LLC's Memorandum Responses to VP, Inc.'s and JV, LLC's Objections and Motions to Disallow Memorandum of Costs and Attorney's Fees – filed 08/10/2016 Vol. XLVI - 5591
Declaration of Richard Stacey in Support of Valiant Idaho, LLC's Motion for Sanctions Under IC 12-123 and IRCP 11 – filed 08/10/2016
Declaration of Richard Villelli in Opposition to Valiant Idaho, LLC's Motion for Summary Judgment Against JV, LLC and VP, Incorporated – filed 02/04/2015
Declaration of Richard Villelli in Opposition to Valiant Idaho, LLC's Motion for Order of Sale – filed 08/04/2015 Vol.

Declaration of Richard Villelli in Opposition to Valiant Idaho, LLC's Motion to Alter, Amend and/or Reconsider the Order of Sale – filed 08/26/2015
Declaration of Richard Villelli in Opposition to Valiant Idaho, LLC's Third Motion for Summary Judgment Against JV LLC; North Idaho Resorts, LLC; and VP, Incorporated – filed 10/14/2015
Declaration of Richard Villelli in Opposition to Valiant Idaho, LLC's Motion to Enforce Judgment – filed 02/17/2017 Vol. LXX - 8756
Declaration of Richard Villelli in Opposition to Valiant Idaho, LLC's Motion to Enforce Judgment (Continued) – filed 02/17/2017
Declaration of Richard Villelli in Support of Motion for Order Allowing Use and Access of Parcels 1 and 2 and Application for Stay of Enforcement of Order Granting Valiant Idaho, LLC's Motion to Enforce Judgment – filed 03/07/2017
Declaration of Richard Villelli in Support of Reply Memorandum in Support of Motion for Order Allowing Use and Access of Parcels 1 and 2 and Application for Stay of Enforcement of Order Granting Valiant Idaho, LLC's Motion to Enforce Judgment – filed 04/18/2017
Declaration of Sally Mitchell in Support of Supplemental Memorandum Supporting Valiant Idaho, LLC's Motion Contesting JV, LLC's Third Party Claim; and Opposition to JV, LLC's Motion for Stay of Execution – filed 11/04/201
Declaration of Steven B. Cordes, P.E., in Support of Valiant Idaho, LLC's Memorandum in Opposition to VP, incorporated's Motion for Order Allowing Use and Access of Parcels 1 and 2, and Application for Stay of Enforcement of Order Granting Motion to Enforce Judgment – filed 04/11/2017
Declaration of Susan P. Weeks in Opposition to Valiant's Third Motion for Summary Judgment – filed 10/13/2015 Vol XXXII - 3791
Declaration of Weeks in Support of VP, Inc.'s Motion for New Trial – filed 08/03/2016
Declaration of William Haberman in Support of Valiant Idaho, LLC's Closing Argument – filed 03/14/2016Vol
Declaration of William Haberman in Support of Valiant Idaho, LLC's Memorandum in Opposition to VP, incorporated's Motion for Order Allowing Use and Access of Parcels 1 and 2, and Application for Stay of Enforcement of Order Granting Motion to Enforce Judgment – filed 04/11/2017
Declaration of William Haberman in Support of Valiant Idaho, LLC's Memorandum in Opposition to VP, incorporated's Motion for Order Allowing Use and Access of Parcels 1 and 2, and Application for Stay of Enforcement of Order Granting Motion to Enforce Judgment – filed 04/11/2017
Declaration of William Haberman in Support of Valiant Idaho, LLC's Motion for a Temporary Restraining Order and Preliminary Injunction Against VP, Incorporated – filed 04/13/2017
Declaration of William Haberman in Support of Valiant Idaho, LLC's Memorandum in Opposition to VP, ncorporated's Motion to Dissolve Temporary Restraining Order – filed 04/18/2017
Decree of Foreclosure – filed 06/22/2016Vol. XL - 4910
Decree of Foreclosure – filed 07/20/2016
Decree of Foreclosure – filed 08/05/2015
Decree of Foreclosure (Continued) – filed 06/22/2016

Decree of Foreclosure (Continued) – filed 07/20/2016	Vol. XLV - 5413
Default Judgment (Genesis Golf Builders) – filed 08/15/2013	Vol. III - 383
Default Judgment (Genesis Golf Builders) – filed 08/29/2013	Vol. III - 402
Default Judgment (Genesis Golf Builders) – filed 11/01/2013	Vol. III - 428
Defendant North Idaho Resorts, LLC's Motion to Substitute Valiant Idaho, LLC in Place of Well Finance, LLC as the Real Party in Interest – filed 09/04/2014	
Defendant VP, Inc.'s and NIR, LLC's Memorandum in Opposition to Valiant Idaho, LLC's Moti 08/24/2016	
Defendant VP, Incorporated's Request for Extension of Time to Respond to Valiant Idaho, LLC' Amend Answer to Allege a Counterclaim and Cross-claim, and to Serve Third Party – filed 11/12	
Defendants North Idaho Resorts and VP, Incorporated's Motion for Judicial Notice of Barney Ng	
Defendants North Idaho Resorts, LLC and VP Incorporated's Memorandum in Opposition to Val Motion for Summary Judgment – filed 02/04/2015	
Defendants North Idaho Resorts, LLC and VP Incorporated's Memorandum in Opposition to Val Third Motion for Summary Judgment – filed 10/13/2015	
Defendants North Idaho Resorts, LLC and VP Incorporated's Second Motion for Enlargement of Memorandum in Support of Motion for Reconsideration and Clarification – filed 05/26/2015	
Defendants North Idaho Resorts, LLC and VP, Incorporated's Memorandum in Opposition to Val Motion to Strike Inadmissible Evidence – filed 10/16/2015	
Defendants North Idaho Resorts, LLC and VP, Incorporated's Memorandum in Opposition to Val Second Motion to Strike Inadmissible Evidence – filed 10/22/2015	
Defendants North Idaho Resorts, LLC and VP, Incorporated's Memorandum in Support of Motion Declarations of Barney Ng and Chad M. Nicholson – filed 10/22/2015	
Defendants North Idaho Resorts, LLC and VP, Incorporated's Motion for Enlargement of Time to Responses to Discovery Requests Propounded by Valiant Idaho, LLC – filed 03/02/2015	
Defendants North Idaho Resorts, LLC and VP, Incorporated's Motion for Enlargement of Time to Support of Motion for Reconsideration and Clarification – filed 05/11/2015	
Defendants North Idaho Resorts, LLC and VP, Incorporated's Motion for Enlargement of Time to Plaintiff's Opposition to North Idaho Resorts, LLC and VP, Inc.'s Renewed Motion for Reconside Clarification – filed 07/06/2015	eration and
Defendants North Idaho Resorts, LLC and VP, Incorporated's Motion for Enlargement of Time to Plaintiff's Opposition to North Idaho Resorts, LLC and VP, Inc.'s Renewed Motion for Reconside Clarification – filed 10/13/2015	eration and
Defendants North Idaho Resorts, LLC and VP, Incorporated's Motion to Strike the Declarations o M. Nicholson – filed 10/22/2015	
Errata to Declaration of Richard Villelli in Opposition to Valiant Idaho, LLC's Motion to Alter, A Reconsider the Order of Sale – filed 08/27/2015	

Errata to Declaration of Susan P. Weeks in Opposition to Valiant's Third Motion for Summary Judgment – filed 10/22/2015	38
Errata to JV, LLC's Motion and Application for Stay of Execution Upon Posting a Cash Deposit by JV, LLC [IAR 13 (b) 15] – filed 02/15/2017	
Findings re: R.E. Loans, LLC's Motions for Summary Judgment Against ACI Northwest, Inc. – filed $07/21/2014$ . Vo V - 647	ıl.
IndexVol. I - 3	4
Judgment – filed 06/22/2016	9
Judgment – filed 07/21/2014	3
Judgment – filed 08/05/2015	2
Judgment (ACI Northwest, Inc.) – filed 02/18/2015	2
Judgment (Continued) – filed 06/22/2016	6
Judgment (Continued) – filed 06/22/2016	3
Judgment (Dismissal of JV, LLC's Third Party Complaint Against Idaho Club Homeowner's Association, Inc.) – filed 01/15/2015	
Judgment (Pucci Construction, Inc.) – filed 02/18/2015	9
Judgment re: Costs and Attorneys' Fees – filed 08/22/2016	4
Judgment re: Rule 11 Sanctions – filed 12/06/2016	2
JV, LLC's Amended Exhibit List and Documents – filed 12/22/2015	5
IV, LLC's Correction to its Response, Objection and Opposition to Plaintiff's Motion for Sanctions – filed 08/25/2016 Vol. XLVIII - 5920	
JV, LLC's Defendants Trial Exhibit – filed 08/11/2015	3
IV, LLC's First Supplemental Memorandum in Opposition to Valiant Idaho, LLC's Motion for Summary Judgment – filed 02/27/2015	5
IV, LLC's Fourth Amended Exhibit List and Documents – filed 03/11/2016Vol. XXXVII - 4418	}
IV, LLC's Memorandum in Opposition to Valiant Idaho, LLC's Motion for Summary Judgment – filed 02/02/2015 Vol. XIX - 2076	
IV, LLC's Memorandum in Opposition to Valiant Idaho, LLC's Motion for Summary Judgment (Continued) – filed 02/02/2015	)
IV, LLC's Motion and Application for Stay of Execution Upon Posting a Cash Deposit by JV, LLC [IAR 13 (b) 15] – filed 11/02/2016	
IV, LLC's Motion and Application for Stay of Execution Upon Posting a Cash Deposit by JV, LLC [IAR 13 (b) 15] — filed 02/14/2017	)

JV, LLC's Motion to Alter, Amend and Reconsider re: 1. Memorandum Decision and Order 2. Judgment 3. Decree of Foreclosure 4. Order of Sale, and JV, LLC's Memorandum in Support and Request for Hearing – filed 08/02/2016 Vol XLV - 5521
JV, LLC's Motion to Alter, Amend and to Reconsider the Court's Memorandum Decision and Order Filed 04/14/2015 and Request for Oral Argument Time/Date for a Hearing; Not Yet to be Set – filed 04/28/2015 Vol. XXII - 2579
JV, LLC's Motion to Alter, Amend, and Reconsider the Court's Memorandum Decision and Order re: JV, LLC's Motions to Reconsider, and JV, LLC's Motion for Partial Summary Judgment for Affirmative Relief Concerning JV, LLC's Redemption Deed and as to Valiant's Redemption Deed; and Request for Hearing – filed 07/30/2015 Vol. XXV - 2967
JV, LLC's Motion to Reconsider, Alter, and Amend the Judgment [Rule 11 (b) and Rule 52 (b)]; and Request for Hearing – filed 08/18/2015Vol. XXVI - 3095
JV, LLC's Motion to Strike the Declaration of William Haberman – filed 04/18/2016Vol. XXXVII - 4476
JV, LLC's Motion to Vacate Valiant's Hearing Date of February 18, 2015 on its Motion for Summary Judgment, Request for Continuance and Request for Hearing on Short Notice – filed 02/02/2015
JV, LLC's Objection and Memorandum in Opposition to Valiant Idaho, LLC's Third Motion for Summary Judgment and JV, LLC's Motion to Strike Valiant's Third Motion for Summary Judgment and Notice of Hearing for October 23, 2015 at 1:30 p.m. – filed 10/13/20152015
JV, LLC's Objection and Motion to Disallow Valiant's Memorandum of Fees and Costs – filed 07/18/2016 Vol. XLIV - 5306
IV, LLC's Objection to Clerk's Record and motion to Correct and Make Additions to Clerk's Record – filed 05/04/2017  Vol. LXXIX - 9907
IV, LLC's Objection to Entry of Final Judgment – as Drafted by Valiant; and Request for a Hearing – filed 07/07/2015  Vol. XXIV - 2847
IV, LLC's Objection to Valiant's Motion for Relief from Automatic Stay and Memorandum in Support – filed 09/26/2016
IV, LLC's Objection to Valiant's Motion In Limine – filed 12/23/2015
TV, LLC's Post Trial Memorandum and Argument – filed 05/12/2016
IV, LLC's Proposed Judgment and Decree of Foreclosure and JV, LLC's Request for Additional Time of at Least 14  Days – filed 07/15/2016Vol. XLIII - 5274
IV, LLC's Request for Clerk's Minutes and Reporter's Typed Transcript of Entire Proceeding Including the District Court's Remarks and Rulings in Open Court on September 2, 2015 – filed 09/08/2015
IV, LLC's Response to Valiant's Most Recent "Filings" and JV, LLC's Objection Thereto – filed 10/21/2015 Vol. XXXIII - 3972
V, LLC's Response to Valiant's Motion to Strike Inadmissible Evidence – filed 10/19/2015 Vol. XXXIII - 3884
IV, LLC's Response, Objection and Opposition to Plaintiff's Motion for Sanctions – filed 08/24/2016Vol. XLVIII - 5847
W. LLC's Second Amended Exhibit List and Documents - filed 01/22/2016 Vol. YYYVI - 4263

JV, LLC's Special Appearance Contesting Jurisdiction; and JV, LLC's Answer to Complaint; Valiant Idaho, LLC's Counterclaim, Cross-claim and Third Party Complaint for Judicial Forec Cross-claim; and JV, LLC's Third Party Complaint – filed 09/15/2014	closure; and JV, LLC's
JV, LLC's Third Amended Exhibit List and Documents – filed 01/26/2016	Vol. XXXVI - 4404
JV, LLC's Third Party Claim (Idaho Code 11-203) - filed 11/02/2016	Vol. LX - 7341
JV, LLC's Trial Memorandum – filed 01/22/2016	Vol. XXXVI - 4316
JV's Affidavit of James W. Berry Opposing Valiant's Motion for Summary Judgment – filed 0 2323	)2/02/2015Vol. XX -
JV's Objection, and Motion to Disallow Valiant's Memorandum of Attorney Costs and Fees - 7447	filed 12/02/2016 Vol. LX
JV's Reply to Valiant's Memorandum in Opposition to JV's Motion filed on 07/21/2015, and N 08/31/2015	
JV's Supplemental Motion to Alter, Amend, Set Aside the Judgment, Based on Valiant's Motion of Sale and Change the Decree of Foreclosure Pursuant to Rules 11 (b); 52 (b) and Rule 60 and filed 08/26/2015	l Notice of Hearing –
Memorandum Decision & Order Granting Valiant Idaho, LLC's Motion for Summary Judgmer North Idaho Resorts, LLC; and VP, Incorporated – filed 04/14/2015	
Memorandum Decision & Order re: Motions Heard on October 23, 2015 – filed 10/30/2015	Vol. XXXIII - 4000
Memorandum Decision and Order Denying JV, LLC's and VP, Incorporated's Motions to Alternative Hill 18/16/2016	
Memorandum Decision and Order Denying JV, LLC's and VP, Incorporated's Motions to Alter (Continued) – filed 08/16/2016	r, Amend and Reconsider Vol. XLVIII - 5815
Memorandum Decision and Order Granting in Part Reconsideration of the July 21, 2015 Memo Order – filed 09/04/2015	
Memorandum Decision and Order Granting Motion for Entry of Final Judgment – filed 06/23/2 2791	2015 Vol. XXIV -
Memorandum Decision and Order Granting Valiant Idaho, LLC's Motion for Relief from Autor 10/07/2016	<del>_</del>
Memorandum Decision and Order Granting Valiant Idaho, LLC's Motion to Enforce Judgment LXXV - 9341	- filed 03/06/2017 Vol.
Memorandum Decision and Order re: 1) JV, LLC; North Idaho Resorts, LLC; and VP, Incorpor Reconsider 2) Valiant's Request for Entry of Proposed Final Judgment and Decree of Foreclosu 07/21/2015	re and Sale – filed
Memorandum Decision and Order re: Court Trial held on January 28 and 29, and March 16 and 05/27/2016	
Memorandum Decision Order Awarding Costs and Attorney's Fees to Valiant Idaho, LLC – file	ed 08/22/2016 Vol.

Memorandum Decision Order Denying Valiant Idaho, LLC's Motion for Sanctions – filed 08/29/2016Vol. XLVIII - 5925
Memorandum Decision Order Denying VP, Inc.'s Motion for New Trial – filed 08/25/2016Vol. XLVIII - 5906
Memorandum Decision Order Granting Valiant Idaho, LLC's Motion for Sanctions – filed 11/14/2016 . Vol. LX - 7402
Memorandum Decision re: Valiant Idaho, LLC's Motion to Clarify – filed 04/27/2017 Vol. LXXIX - 9861
Memorandum in Opposition to Defendant JV, LLC's Motion to Vacate Valiant's Hearing on October 23, 2015 – filed 10/20/2015
Memorandum in Opposition to JV, LLC's Motion to Alter, Amend and to Reconsider the Court's Memorandum Decision and Order Filed 04/14/2015 – filed 07/06/2015
Memorandum in Opposition to JV, LLC's Motion to Alter, Amend and to Reconsider filed 08/18/2015 – filed 08/25/2015
Memorandum in Opposition to JV, LLC's Motion to Alter, Amend and to Reconsider the Court's Memorandum Decision and Order dated July 21, 2015 – filed 08/26/2015
Memorandum in Opposition to North Idaho Resorts, LLC and VP, Inc.'s Renewed Motion for Reconsideration and Clarification – filed 07/06/2015
Memorandum in Opposition to VP, Incorporated's Motion to Dismiss Third Party Complaint or, in the Alternative, Motion for Leave to Amend Answer to Allege a Counterclaim and Cross-claim, and to Serve Third Party Complaint – filed 11/05/2014
Memorandum in Reply to Defendant JV, LLC's Opposition to Valiant Idaho, LLC's Third Motion for Summary Judgment – filed 10/20/2015
Memorandum in Reply to JV, LLC's Memorandum in Opposition to Valiant Idaho, LLC's Motion for Summary Judgment – filed 03/11/2015
Memorandum in Reply to North Idaho Resorts, Inc. and VP, Incorporated's Opposition to Valiant, Idaho, LLC's Third Motion for Summary Judgment – filed 10/20/2015
Memorandum in Reply to North Idaho Resorts, LLC and VP, Incorporated's Memorandum in Opposition to Valiant Idaho, LLC's Motion for Summary Judgment – filed 03/11/2015
Memorandum in Reply to VP, Inc.'s Opposition to Valiant Idaho, LLC's Motion to Enforce Judgment Under IAR 13 (b)(10) and 13 (b)(13) – filed 02/22/2017
Memorandum in Reply to VP, Inc.'s Opposition to Valiant Idaho, LLC's Motion to Enforce Judgment Under IAR 13 (b)(10) and 13 (b)(13) – filed 02/23/2017
Memorandum in Reply to: (1) JV, LLC's Objection; and (2) VP, Inc. and North Idaho Resorts, LLC's Opposition to Valiant Idaho, LLC's Motion for Relief from Automatic Stay – filed 09/29/2016
Memorandum in Support of Motion for Order Allowing Use and Access of Parcels 1 and 2 and Application for Stay of Enforcement of Order Granting Valiant Idaho, LLC's Motion to Enforce Judgment – filed 03/07/2017 Vol. LXXV - 9388
Memorandum in Support of Motion to Dissolve Temporary Restraining Order – filed 04/14/2017. Vol. LXXVIII - 9716
Memorandum in Support of R.E. Loans, LLC's Motion to Lift Automatic Stay (Mortgage Fund '08 LLC) – filed 06/26/2013

Memorandum in Support of Renewed Motion for Reconsideration and Clarification – filed 06/16/2015 Vol. XXIV 2783
Memorandum in Support of Valiant Idaho, LLC's Motion Contesting JV, LLC's Third Party Claim; and Opposition to JV, LLC's Motion for Stay of Execution – filed 11/03/2016
Memorandum in Support of Valiant Idaho, LLC's Motion for an Order of Sale of Real Property – filed 07/22/2015 Vol XXV - 2912
Memorandum in Support of Valiant Idaho, LLC's Motion for Entry of Final Judgment – filed 05/20/2015 Vol. XXI - 2605
Memorandum in Support of Valiant Idaho, LLC's Motion for Leave to Amend Third Party Complaint to Join an Additional Party – filed 11/24/2014Vol. XI - 1371
Memorandum in Support of Valiant Idaho, LLC's Motion for Order of Sale of Real Property – filed 06/22/2016 Vol. XLI - 4997
Memorandum in Support of Valiant Idaho, LLC's Motion for Relief from Automatic Stay – filed 09/21/2016 Vol. LIV - 6566
Memorandum in Support of Valiant Idaho, LLC's Motion for Summary Judgment Against JV, LLC; North Idaho Resorts, LLC; and VP, Incorporated – filed 01/20/2015
Memorandum in Support of Valiant Idaho, LLC's Motion <i>In Limine</i> re: North Idaho Resorts, LLC and VP, Inc. – filed 12/15/2015
Memorandum in Support of Valiant Idaho, LLC's Motion <i>In Limine</i> re: North Idaho Resorts, LLC and VP, Inc.(Continued) – filed 12/15/2015
Memorandum in Support of Valiant Idaho, LLC's Motion <i>In Limine</i> re: JV, LLC – filed 12/15/2015 Vol. XXXV - 4051
Memorandum in Support of Valiant Idaho, LLC's Motion to Alter, Amend and/or Reconsider the Order of Sale of Real Property – filed 08/19/2015
Memorandum in Support of Valiant Idaho, LLC's Motion to Amend Decree of Foreclosure – filed 08/19/2015 Vol. XXVII - 3244
Memorandum in Support of Valiant Idaho, LLC's Motion to Clarify Court's Memorandum Decision and Order Granting Valiant Idaho, LLC's Motion to Enforce Judgment – filed 03/20/2017
Memorandum in Support of Valiant Idaho, LLC's Motion to Enforce Judgment Under IAR 13 (b)(10) and 13 (b)(13) – filed 02/08/2017
Memorandum in Support of Valiant Idaho, LLC's Motion to Strike Inadmissible Evidence – filed 10/09/2015 Vol. XXXI - 3737
Memorandum in Support of Valiant Idaho, LLC's Second Motion to Strike Inadmissible Evidence – filed 10/20/2015  Vol. XXXIII - 3945
Memorandum in Support of Valiant Idaho, LLC's Third Motion for Summary Judgment – filed 09/25/2015 Vol. XXXI 3627
Memorandum in Support of VP, Inc.'s Motion for New Trial – filed 08/03/2016

Memorandum in Support of VP, Inc.'s Motion to Alter, Amend, and Reconsider the Decree of Foreclosure and Judgment – filed 08/04/2016
Memorandum in Support of VP, Inc.'s Motion to Strike the Declaration of William Haberman – filed 04/21/2016 . Vol. XXXVII - 4484
Motion for Enlargement of Time to File North Idaho Resorts, LLC and VP, Inc.'s Reply Memorandum in Support of Motion to Reconsider and Motion to Alter and Amend Judgment – filed 10/22/2015
Motion for Leave to Amend Answer to Allege a Counterclaim and Cross-claim, and to Serve Third Party Complaint – filed 11/05/2014
Motion for Order Allowing Use and Access of Parcels 1 and 2 and Application for Stay of Enforcement of Order Granting Valiant Idaho, LLC's Motion to Enforce Judgment – filed 03/07/2017
Motion for Reconsideration and Clarification – filed 04/29/2015
Motion for Sanctions Under IC 12-123 and IRCP 11 – filed 08/10/2016
Motion to Dissolve Temporary Restraining Order – filed 04/13/2017
Motion to Enlarge Time to Respond to VP, Incorporated's Motion to Dissolve Temporary Restraining Order – filed 04/17/2017
Motion to Shorten Time to Have Heard Valiant Idaho, LLC's (1) Motion Contesting JV, LLC's Third Party Claim; and Opposition to JV, LLC's Motion for Stay of Execution; and (2) Motion for Sanctions under IC 12-123 and IRCP 11 – filed 11/03/2016
Motion to Shorten Time to Have Heard Valiant Idaho, LLC's Second Motion to Strike Inadmissible Evidence – filed 10/20/2015
Motion to Strike Memoranda and Declarations/Affidavits in Opposition to Valiant Idaho, LLC's Third Motion for Summary Judgment or, in the Alternative, Motion for Extension of Time to File Reply Memoranda – filed 10/16/2015
Motion to Substitute Valiant Idaho, LLC in Place of Mortgage Fund '08 LLC as the Real Party in Interest – filed 10/06/2014
Motion to Substitute Valiant Idaho, LLC in Place of Pensco Trust Co, as the Real Party in Interest – filed 10/06/2014
Motion to Substitute Valiant Idaho, LLC in Place of R.E. Loans, LLC as the Real Party in Interest – filed 07/21/2014
Motion to Substitute Valiant Idaho, LLC in Place of Wells Fargo Capital Finance, LLC as the Real Party in Interest – filed 08/18/2014
North Idaho Resorts, LLC and VP, Inc.'s Memorandum in Opposition to Valiant Idaho's Motion to Amend Degree of Foreclosure and Motion to Alter, Amend and/or Reconsider the Order of Sale of Real Property – filed $08/26/2015$ . Vol. XXIX - 3413
North Idaho Resorts, LLC and VP, Inc.'s Memorandum in Support of Motion to Reconsider and Motion to Alter and Amend Judgment – filed 08/19/2015
North Idaho Resorts, LLC and VP, Inc.'s Motion to Reconsider and Motion to Alter and Amend Judgment – filed 08/19/2015

North Idaho Resorts, LLC and VP, Inc.'s Reply Memorandum in Support of Motion to Reconsider and Motion to Alter and Amend Judgment – filed 10/22/2015
North Idaho Resorts, LLC's Answer to Valiant Idaho, LLC's Counterclaim, Cross-claim and Third Party Complaint for Judicial Foreclosure – filed 09/19/2014
North Idaho Resorts, LLC's Motion for Entry of Default (Genesis Golf Builders) – filed 10/25/2013 Vol. III - 407
Notice of Amended Appeal (NIR, LLC) – filed 10/06/2016
Notice of Amended Appeal (NIR, LLC) (Continued) – filed 10/06/2016
Notice of Amended Appeal (NIR, LLC) (Continued) – filed 10/06/2016
Notice of Appeal (NIR) – filed 09/09/2016
Notice of Appeal (NIR) (Continued) – filed 09/09/2016
Notice of Appeal (VP, Inc.) – filed 10/06/2016
Notice of Appeal (VP, Inc.) (Continued) – filed 10/06/2016
Notice of Appeal by JV, LLC – filed 09/20/2016
Notice of Appeal by JV, LLC (Continued) – filed 09/20/2016
Notice of Appearance – filed 09/29/2011
Notice of Appearance – filed 10/14/2010
Notice of Change of Firm Affiliation – filed 07/18/2014
Notice of Denial of Oral Argument for Valiant Idaho, LLC's Motion for Relief from Automatic Stay – filed 09/23/2016
Notice of Filing Proposed Order – filed 04/26/2017
Notice of Hearing – filed 11/03/2016Vol. LX - 7357
Notice of Hearing on North Idaho Resorts, LLC and VP, Inc.'s Objection to Lodged Record and Objection to Certificate of Mailing of Clerk's Record – filed 04/26/2017
Notice of Hearing on Valiant Idaho, LLC's Motion for Summary Judgment Against JV, LLC; North Idaho Resorts, LLC; and VP, Incorporated – filed 01/20/2015
Notice of Hearing on Valiant Idaho, LLC's Motion to Alter, Amend and/or Reconsider the Order of Sale of Real Property – filed 08/19/2015
Notice of Hearing on Valiant Idaho, LLC's Motion to Clarify Court's Memorandum Decision and Order Granting Valiant Idaho, LLC's Motion to Enforce Judgment – filed 03/20/2017
Notice of Levy (268811) – filed 10/31/2016
Notice of Levy (268813) – filed 10/31/2016
Notice of Levy (268815) – filed 10/31/2016

Notice of Levy Under Writ of Execution – filed 09/21/2016	Vol. LIII - 6508
Notice of Levy Under Writ of Execution – filed 12/22/2016	Vol. LXII - 7657
Notice of Sheriff's Sale – filed 09/21/2016	Vol. LIV - 6531
Notice of Sheriff's Sale – filed 12/22/2016	Vol. LXIII - 7715
Notice of Sheriff's Sale (268812) – filed 10/31/2016	Vol. LIX - 7288
Notice of Sheriff's Sale (268814) – filed 10/31/2016	Vol. LIX - 7297
Notice of Sheriff's Sale (268816) – filed 10/31/2016	Vol. LIX - 7306
Notice of Special Appearance – filed 08/21/2015	Vol. XXVIII - 3334
Notice re: Proposed Judgment (as Between Defendant VP, Inc. and North Idaho Resorts and the filed 09/17/2015	
Notice to Counsel – filed 04/06/2017	Vol. LXXVI - 9453
Objection to Lodged Record and Objection to Certificate of Mailing of Clerk's Record – filed 04 LXXVIII - 9825	4/25/2017 Vol.
Objection to Lodged Record and Objection to Certificate of Mailing of Clerk's Record – filed 049844	4/26/2017 Vol. LXXIX -
Objection to Motion for an Order of Sale of Real Property – filed 08/04/2015	Vol. XXV - 2981
Objection to Proposed Final Judgment – filed 07/07/2015	Vol. XXIV - 2844
Objection to Valiant Idaho's Second Motion for an Order of Sale of Real Property – filed 06/29/5015	2016 Vol. XLI -
Order Denying JV, LLC's Request for Oral Argument – filed 08/03/2016	Vol. XLV - 5540
Order Denying Motions to Strike – filed 04/27/2016	Vol. XXXVII - 4487
Order Denying VP, Inc.'s Request for Oral Argument on Motion to Alter, Amend and Reconside	
Order Denying VP, Incorporated's Motion to Dismiss Third Party Complaint – filed 11/19/2014	Vol. X - 1174
Order Dismissing all Claims with Prejudice against Interstate Concrete and Asphalt Company - 330	filed 09/13/2012 Vol. II
Order Dismissing R.C. Worst & Company, and All Claims, Counterclaims, and Cross Claims the Offer of Resolution Advanced to the Court on May 28, 2014 – filed 06/02/2014	
Order Extending the Temporary Restraining Order Against VP, Incorporated – filed 04/20/2017.	Vol. LXXVIII - 9819
Order for Entry of Default (Genesis Golf Builders) – filed 08/15/2013	Vol. III - 386
Order for Entry of Default (Genesis Golf Builders) – filed 11/01/2013	Vol. III - 423
Order for Entry of Default (Genesis Golf Builders, Inc.) – filed 08/29/2013	Vol. III - 392

Order for Entry of Default Against Amy Korengut - filed 12/10/2014	Vol. XII - 1495
Order for Entry of Default Against Bar K, Inc filed 02/03/2015	Vol. XXI - 2353
Order for Entry of Default Against C.E. Kramer Crane & Contracting, Inc filed 12/10/2014	Vol. XII - 1515
Order for Entry of Default Against Cross-defendant T-O Engineers, Inc filed 09/26/2014	Vol. VII - <b>8</b> 96
Order for Entry of Default Against Genesis Golf Builders, Inc filed 12/10/2014	Vol. XII - 1507
Order for Entry of Default Against Independent Mortgage Ltd. Co filed 01/06/2015	Vol. XIII - 1633
Order for Entry of Default Against Montaheno Investments, LLC - filed 12/10/2014	Vol. XII - 1501
Order for Entry of Default Against Netta Source, LLC - filed 12/10/2014	Vol. XII - 1527
Order for Entry of Default Against Third Party Defendant Pend Oreille Bonner Development Holding 10/21/2014	
Order for Entry of Default Against Third Party Defendants Frederick J. Grant and Christine Grant – fi Vol. XXIV - 2773	iled 05/29/2015
Order for Entry of Default Against Timberline Investments, LLC – filed 01/06/2015	Vol. XIII - 1639
Order Granting Appellant JV, LLC's Objection to Clerk's Record and Motion to Make Additions to Clerk 05/05/2017	
Order Granting Appellants VP, Incorporated's and North Idaho Resorts, LLC's Objections to Lodged Objections to Certificate of Mailing – filed 05/01/2017	
Order Granting Cross-defendant, VP, Incorporated's Request for Extension of Time to Answer or Oth Valiant, LLC's Amended Answer to Allege a Counter-Claim and Cross-Claim and to Serve Third Par 12/03/2014	ty – filed
Order Granting Defendant Wells Fargo's Motion to Dismiss with Prejudice – filed 03/16/2012	Vol. II - 312
Order Granting Defendants North Idaho Resorts, LLC and VP, Incorporated's Motion for Enlargement Answers and Responses to Discovery Requests Propounded by Valiant Idaho, LLC – filed 03/12/2015	
Order Granting Injunction – filed 04/28/2017	ol. LXXIX - 9871
Order Granting Leave for Withdrawal of Attorney – filed 05/18/2011	Vol. II - 260
Order Granting Motion to Enlarge Time to Respond to VP, Incorporated's Motion to Dissolve Tempor	
Order Granting R.E. Loans, LLC's Motion to Lift Automatic Stay (Mortgage Fund '08 LLC) – filed 0 · 374	8/12/2013 Vol. III
Order Granting R.E. Loans, LLC's Request to Lift Automatic Stay – filed 08/24/2012	Vol. II - 325
Order Granting Respondent Valiant Idaho, LLC's Objection to the Consolidated Clerk's Record on Ap 05/03/2017	•
Order Granting Valiant Idaho, LLC Leave to Amend Answer to Allege a Counterclaim and Cross-Clai	m – filed Vol. X - 1164

Order Granting Valiant Idaho, LLC Leave to Serve its Third Party Complaint - filed 11/19/2014	Vol. X - 1160
Order Imposing Rule 11 Sanctions – filed 12/06/2016	Vol. LX - 7458
Order of Entry of Default Against Russ Capital Group, LLC - filed 12/10/2014	Vol. XII - 1521
Order of Reassignment – filed 10/09/2014	Vol. VIII - 963
Order on Stipulation to Entry of Judgment Against Charles W. Reeves and Ann B. Reeves – filed 11/20 XI - 1317	0/2014 Vol.
Order on Stipulation to Entry of Judgment Against Dan S. Jacobson, Sage Holdings LLC and Steven G	
Order on Stipulation to Entry of Judgment Against First American Title Company of Idaho – filed 12/1 - 1576	7/2014 Vol. XIII
Order on Stipulation to Entry of Judgment Against Idaho Club Homeowner's Association, Inc. – filed (XIV - 1700	01/15/2015 .Vol.
Order on Stipulation to Entry of Judgment Against Mountain West Bank – filed 02/06/2015	Vol. XXII - 2473
Order on Stipulation to Entry of Judgment Against Pend Oreille Bonner Development Holdings, Inc. —	
Order on Stipulation to Entry of Judgment Against Pend Oreille Bonner Development, LLC – filed 11/2	
Order on Valiant Idaho, LLC's Application for an Extension to Respond to VP, Incorporated's Motion Allowing Use and Access of Parcels 1 and 2 – filed 03/28/2017	
Order on Valiant Idaho, LLC's Motion for a Temporary Restraining Order Against VP, Incorporated – Vol. LXXVII - 9707	filed 04/13/2017
Order on Valiant Idaho, LLC's Motion for an Injunction Against VP, Incorporated – filed 04/26/2017	Vol. LXXIX -
Order Partially Vacating the Court's May 1, 2017 Order Granting NIR's and VP's Objection to Lodged 05/03/2017	
Order re: JV, LLC's Motion and Application for Stay of Execution Upon Posting a Cash Deposit – filed Vol. LXXI - 8822	1 02/21/2017
Order re: JV, LLC's Third Party Claim and Motion for Stay of Execution - filed 11/04/2016	Vol. LX - 7399
Order re: Proposed Judgment and Proposed Decree of Foreclosure – filed 07/18/2016	/ol. XLIII - 5303
Order re: Sale of Real Property – filed 07/14/2016V	ol. XLIII - 5270
Order re: Valiant Idaho LLC's Motions In Limine – filed 12/29/2015	ol. XXXV - 4266
Order Regarding Disqualification of Judge – filed 10/06/2014	Vol. VIII - 953
Order Requesting Response Brief from Valiant Idaho, LLC – filed 03/27/2017	ol. LXXV - 9413
Order Requiring Submissions – filed 07/14/2016	ol. XLIII - 5264

Order Setting Trial and Pretrial Order – filed 09/03/2015	Vol. XXX - 3521
Order Settling Trial and Pretrial Order – filed 11/20/2014	Vol. X - 1270
Order Shortening Time to Have Heard Valiant Idaho, LLC's (1) Motion Contesting JV, LLC's Third Opposition to JV, LLC's Motion for Stay of Execution; and (2) Motion for Sanctions under IC 12-12 filed 11/03/2016	3 and IRCP 11 -
Order Substituting Valiant Idaho, LLC in Place of Mortgage Fund '08 LLC as the Real Party in Inter 11/19/2014	
Order Substituting Valiant Idaho, LLC in Place of Pensco Trust Co. as the Real Party in Interest – file X - 1168	ed 11/19/2014 Vol.
Order Substituting Valiant Idaho, LLC in Place of R.E. Loans, LLC as the Real Party in Interest – file Vol. V - 667	ed 08/07/2014
Order Substituting Valiant Idaho, LLC in Place of Wells Fargo Capital Finance, LLC as the Real Part 09/12/2014	
Order Vacating Decree of Foreclosure Entered on August 5, 2015 – filed 09/17/2015	. Vol. XXX - 3549
Order Vacating Decree of Foreclosure entered on June 22, 2016 – filed 07/14/2016	.Vol. XLIII - 5268
Order Vacating Judgment – filed 07/14/2016	Vol. XLIII - 5266
Order Vacating Judgment Entered on August 5, 2015 – filed 09/17/2015	Vol. XXX - 3552
R.C. Worst & Company, Inc.'s Motion for Entry of Default (Genesis Golf Builders) - filed 08/14/201	3Vol. III - 378
R.E. Loans, LLC's Answer to Complaint – filed 04/21/2011	Vol. II - 245
R.E. Loans, LLC's Memorandum in Support of its Motion for Summary Judgment Against Cross-clair Northwest, Inc. – filed 04/29/2014	
R.E. Loans, LLC's Memorandum in Support of its Motion for Summary Judgment Against Cross-clai & Company, Inc. – filed 04/29/2014	
R.E. Loans, LLC's Motion for Entry of Default (Genesis Golf Builders) - filed 08/12/2013	Vol. III - 362
R.E. Loans, LLC's Motion for Summary Judgment Against Cross-Claimant ACI Northwest, Inc. – file Vol. III - 438	ed 04/29/2014
R.E. Loans, LLC's Motion for Summary Judgment Against Cross-Claimant R.C. Worst & Company, 04/29/2014	
R.E. Loans, LLC's Motion to Lift Automatic Stay (Mortgage Fund '08 LLC) - filed 06/26/2013	Vol. II - 336
R.E. Loans, LLC's Request to Lift the Automatic Stay – filed 06/28/2012	Vol. II - 317
Renewed Motion for Reconsideration and Clarification – filed 06/16/2015	Vol. XXIV - 2781
Reply by R.E. Loans, LLC to Cross-claim by ACI Northwest, Inc filed 02/04/2011	Vol. II - 237
Reply Memorandum in Support of Motion for Order Allowing Use and Access of Parcels 1 and 2 and Stay of Enforcement of Order Granting Valiant Idaho, LLC's Motion to Enforce Judgment – filed 04/1 LXXVIII - 9745	

Reply Memorandum in Support of Renewed Motion for Reconsideration and Clarification – filed $07/07/2015 \dots Volume $
Reply Memorandum in Support of Valiant Idaho, LLC's Motion <i>In Limine</i> re: North Idaho Resorts, LLC and VP, Inc. filed 12/28/2015
Reply Memorandum in Support of Valiant Idaho, LLC's Motion <i>In Limine</i> re: JV, LLC – filed 12/28/2015Vol. XXXV 4253
Reply Memorandum to Valiant's Opposition to Motion for New Trial – filed 08/15/2016Vol. XLVII - 578
Reply to Defendants North Idaho Resorts, LLC's and VP, Incorporated's Memorandum in Opposition to Valiant Idaho LLC's Motion to Strike Inadmissible Evidence – filed 10/21/2015
Reply to JV, LLC's Response to Valiant Idaho, LLC's Motion to Strike Inadmissible Evidence – filed 10/21/2015 Vo XXXIII - 3955
Request for Judicial Notice – filed 02/04/2015
ROA Report for Case CV2009-1810 – printed May 10, 2017Vol. I - 6
Second Subpoena Duces Tecum to First American Title Company – filed 09/18/2015
Sheriff's Certificate of Sale (Idaho Club – Parcel 1) – filed 12/22/2016
Sheriff's Certificate of Sale (Idaho Club – Parcel 10) – filed 12/22/2016
Sheriff's Certificate of Sale (Idaho Club – Parcel 100) – filed 12/22/2016
Sheriff's Certificate of Sale (Idaho Club – Parcel 101) – filed 12/22/2016Vol. LXV - 8042
Sheriff's Certificate of Sale (Idaho Club – Parcel 102) – filed 12/22/2016
Sheriff's Certificate of Sale (Idaho Club – Parcel 103) – filed 12/22/2016
Sheriff's Certificate of Sale (Idaho Club – Parcel 104) – filed 12/22/2016
Sheriff's Certificate of Sale (Idaho Club – Parcel 105) – filed 12/22/2016
Sheriff's Certificate of Sale (Idaho Club – Parcel 106) – filed 12/22/2016
Sheriff's Certificate of Sale (Idaho Club – Parcel 107) – filed 12/22/2016
Sheriff's Certificate of Sale (Idaho Club – Parcel 108) – filed 12/22/2016
Sheriff's Certificate of Sale (Idaho Club – Parcel 109) – filed 12/22/2016
Sheriff's Certificate of Sale (Idaho Club – Parcel 11) – filed 12/22/2016
Sheriff's Certificate of Sale (Idaho Club – Parcel 110) – filed 12/22/2016
Sheriff's Certificate of Sale (Idaho Club – Parcel 111) – filed 12/22/2016
Sheriff's Certificate of Sale (Idaho Club – Parcel 112) – filed 12/22/2016
Sheriff's Certificate of Sale (Idaho Club – Parcel 113) – filed 12/22/2016Vol. LXV - 8078

Sheriff's Certificate of Sale (Idaho Club - Parcel 114) - filed 12/22/2016	Vol. LXV - 8081
Sheriff's Certificate of Sale (Idaho Club – Parcel 115) – filed 12/22/2016	Vol. LXV - 8084
Sheriff's Certificate of Sale (Idaho Club – Parcel 116) – filed 12/22/2016	Vol. LXV - 8087
Sheriff's Certificate of Sale (Idaho Club – Parcel 117) – filed 12/22/2016	Vol. LXV - 8090
Sheriff's Certificate of Sale (Idaho Club – Parcel 118) – filed 12/22/2016	Vol. LXV - 8093
Sheriff's Certificate of Sale (Idaho Club – Parcel 119) – filed 12/22/2016	Vol. LXV – <b>8</b> 097
Sheriff's Certificate of Sale (Idaho Club – Parcel 12) – filed 12/22/2016	Vol. LXII - 7773
Sheriff's Certificate of Sale (Idaho Club - Parcel 120) - filed 12/22/2016	Vol. LXV - 8100
Sheriff's Certificate of Sale (Idaho Club – Parcel 122) – filed 12/22/2016	Vol. LXV - 8103
Sheriff's Certificate of Sale (Idaho Club – Parcel 123) – filed 12/22/2016	Vol. LXV - 8106
Sheriff's Certificate of Sale (Idaho Club – Parcel 124) – filed 12/22/2016	Vol. LXV - 8109
Sheriff's Certificate of Sale (Idaho Club – Parcel 125) – filed 12/22/2016	Vol. LXV - 8112
Sheriff's Certificate of Sale (Idaho Club – Parcel 126) – filed 12/22/2016	Vol. LXV - 8115
Sheriff's Certificate of Sale (Idaho Club – Parcel 127) – filed 12/22/2016	Vol. LXV - 8118
Sheriff's Certificate of Sale (Idaho Club – Parcel 128) – filed 12/22/2016	Vol. LXV - 8121
Sheriff's Certificate of Sale (Idaho Club – Parcel 129) – filed 12/22/2016	. Vol. LXVI - 8124
Sheriff's Certificate of Sale (Idaho Club – Parcel 13) – filed 12/22/2016	Vol. LXII - 7776
Sheriff's Certificate of Sale (Idaho Club – Parcel 130) – filed 12/22/2016	Vol. LXVI - 8127
Sheriff's Certificate of Sale (Idaho Club – Parcel 131) – filed 12/22/2016	Vol. LXVI - 8130
Sheriff's Certificate of Sale (Idaho Club – Parcel 132) – filed 12/22/2016	Vol. LXVI - 8133
Sheriff's Certificate of Sale (Idaho Club – Parcel 133) – filed 12/22/2016	Vol. LXVI - 8136
Sheriff's Certificate of Sale (Idaho Club – Parcel 134) – filed 12/22/2016	Vol. LXVI - 8139
Sheriff's Certificate of Sale (Idaho Club – Parcel 135) – filed 12/22/2016	Vol. LXVI - 8142
Sheriff's Certificate of Sale (Idaho Club – Parcel 136) – filed 12/22/2016	Vol. LXVI - 8145
Sheriff's Certificate of Sale (Idaho Club – Parcel 137) – filed 12/22/2016	. Vol. LXVI - 8148
Sheriff's Certificate of Sale (Idaho Club – Parcel 138) – filed 12/22/2016	Vol. LXVI - 8151
Sheriff's Certificate of Sale (Idaho Club – Parcel 139) – filed 12/22/2016	Vol. LXVI - 8154
Sheriff's Certificate of Sale (Idaho Club – Parcel 14) – filed 12/22/2016	. Vol. LXII - 7779
Sheriff's Certificate of Sale (Idaho Club – Parcel 140) – filed 12/22/2016	Vol. LXVI - 8157

Sheriff's Certificate of Sale (Idaho Club – Parcel 141) – filed 12/22/2016	. Vol. LXVI - 8160
Sheriff's Certificate of Sale (Idaho Club – Parcel 142) – filed 12/22/2016	. Vol. LXVI - 8163
Sheriff's Certificate of Sale (Idaho Club – Parcel 143) – filed 12/22/2016	. Vol. LXVI - 8166
Sheriff's Certificate of Sale (Idaho Club – Parcel 144) – filed 12/22/2016	. Vol. LXVI - 8169
Sheriff's Certificate of Sale (Idaho Club – Parcel 145) – filed 12/22/2016	Vol. LXVI - 8172
Sheriff's Certificate of Sale (Idaho Club – Parcel 146) – filed 12/22/2016	. Vol. LXVI - 8175
Sheriff's Certificate of Sale (Idaho Club – Parcel 147) – filed 12/22/2016	. Vol. LXVI - 8178
Sheriff's Certificate of Sale (Idaho Club – Parcel 148) – filed 12/22/2016	. Vol. LXVI - 8181
Sheriff's Certificate of Sale (Idaho Club – Parcel 149) – filed 12/22/2016	. Vol. LXVI - 8184
Sheriff's Certificate of Sale (Idaho Club – Parcel 15) – filed 12/22/2016	Vol. LXII - 7782
Sheriff's Certificate of Sale (Idaho Club – Parcel 150) – filed 12/22/2016	. Vol. LXVI - 8187
Sheriff's Certificate of Sale (Idaho Club – Parcel 151) – filed 12/22/2016	. Vol. LXVI - 8190
Sheriff's Certificate of Sale (Idaho Club – Parcel 152) – filed 12/22/2016	. Vol. LXVI - 8193
Sheriff's Certificate of Sale (Idaho Club – Parcel 153) – filed 12/22/2016	. Vol. LXVI - 8196
Sheriff's Certificate of Sale (Idaho Club – Parcel 154) – filed 12/22/2016	. Vol. LXVI - 8199
Sheriff's Certificate of Sale (Idaho Club – Parcel 155) – filed 12/22/2016	Vol. LXVI - 8202
Sheriff's Certificate of Sale (Idaho Club – Parcel 156) – filed 12/22/2016	Vol. LXVI - 8205
Sheriff's Certificate of Sale (Idaho Club – Parcel 157) – filed 12/22/2016	Vol. LXVI - 8208
Sheriff's Certificate of Sale (Idaho Club – Parcel 158) – filed 12/22/2016	Vol. LXVI - 8211
Sheriff's Certificate of Sale (Idaho Club – Parcel 159) – filed 12/22/2016	Vol. LXVI - 8214
Sheriff's Certificate of Sale (Idaho Club – Parcel 16) – filed 12/22/2016	. Vol. LXII - 7785
Sheriff's Certificate of Sale (Idaho Club – Parcel 163) – filed 12/22/2016	Vol. LXVI - 8219
Sheriff's Certificate of Sale (Idaho Club – Parcel 17) – filed 12/22/2016	. Vol. LXII - 7788
Sheriff's Certificate of Sale (Idaho Club – Parcel 177) – filed 12/22/2016	Vol. LXVI - 8223
Sheriff's Certificate of Sale (Idaho Club – Parcel 19) – filed 12/22/2016	. Vol. LXII - 7791
Sheriff's Certificate of Sale (Idaho Club – Parcel 2) – filed 12/22/2016	. Vol. LXII - 7750
Sheriff's Certificate of Sale (Idaho Club – Parcel 20) – filed 12/22/2016	. Vol. LXII - 7795
Sheriff's Certificate of Sale (Idaho Club – Parcel 21) – filed 12/22/2016	. Vol. LXII - 7798
Sheriff's Certificate of Sale (Idaho Club – Parcel 22) – filed 12/22/2016	Vol. LXII - 7801

Sheriff's Certificate of Sale (Idaho Club – Parcel 23) – filed 12/22/2016	Vol. LXII - 7804
Sheriff's Certificate of Sale (Idaho Club – Parcel 24) – filed 12/22/2016	Vol. LXII - 7807
Sheriff's Certificate of Sale (Idaho Club – Parcel 25) – filed 12/22/2016	Vol. LXII - 7810
Sheriff's Certificate of Sale (Idaho Club – Parcel 26) – filed 12/22/2016	Vol. LXII - 7813
Sheriff's Certificate of Sale (Idaho Club – Parcel 27) – filed 12/22/2016	Vol. LXII - 7816
Sheriff's Certificate of Sale (Idaho Club – Parcel 28) – filed 12/22/2016	Vol. LXII - 7819
Sheriff's Certificate of Sale (Idaho Club – Parcel 29) – filed 12/22/2016	Vol. LXII - 7822
Sheriff's Certificate of Sale (Idaho Club – Parcel 30) – filed 12/22/2016	Vol. LXII - 7825
Sheriff's Certificate of Sale (Idaho Club – Parcel 31) – filed 12/22/2016	Vol. LXII - 7828
Sheriff's Certificate of Sale (Idaho Club – Parcel 32) – filed 12/22/2016	Vol. LXII - 7831
Sheriff's Certificate of Sale (Idaho Club – Parcel 33) – filed 12/22/2016	Vol. LXII - 7834
Sheriff's Certificate of Sale (Idaho Club – Parcel 34) – filed 12/22/2016	Vol. LXII - 7837
Sheriff's Certificate of Sale (Idaho Club – Parcel 35) – filed 12/22/2016	Vol. LXII - 7840
Sheriff's Certificate of Sale (Idaho Club – Parcel 36) – filed 12/22/2016	Vol. LXII - 7843
Sheriff's Certificate of Sale (Idaho Club – Parcel 37) – filed 12/22/2016	Vol. LXII - 7846
Sheriff's Certificate of Sale (Idaho Club – Parcel 38) – filed 12/22/2016	/ol. LXII - 7849
Sheriff's Certificate of Sale (Idaho Club – Parcel 39) – filed 12/22/2016	ol. LXIV - 7852
Sheriff's Certificate of Sale (Idaho Club – Parcel 40) – filed 12/22/2016	ol. LXIV - 7855
Sheriff's Certificate of Sale (Idaho Club – Parcel 41) – filed 12/22/2016	ol. LXIV - 7858
Sheriff's Certificate of Sale (Idaho Club – Parcel 42) – filed 12/22/2016	ol. LXIV - 7861
Sheriff's Certificate of Sale (Idaho Club – Parcel 43) – filed 12/22/2016	ol. LXIV - 7864
Sheriff's Certificate of Sale (Idaho Club – Parcel 44) – filed 12/22/2016	ol. LXIV - 7867
Sheriff's Certificate of Sale (Idaho Club – Parcel 45) – filed 12/22/2016	ol. LXIV - 7870
Sheriff's Certificate of Sale (Idaho Club – Parcel 46) – filed 12/22/2016	ol. LXIV - 7873
Sheriff's Certificate of Sale (Idaho Club – Parcel 47) – filed 12/22/2016	ol. LXIV - 7876
Sheriff's Certificate of Sale (Idaho Club – Parcel 48) – filed 12/22/2016	ol. LXIV - 7879
Sheriff's Certificate of Sale (Idaho Club – Parcel 49) – filed 12/22/2016	ol. LXIV - 7881
Sheriff's Certificate of Sale (Idaho Club – Parcel 5) – filed 12/22/2016	ol. LXII - 7754
Sheriff's Certificate of Sale (Idaho Club – Parcel 50) – filed 12/22/2016	ol. LXIV - 7884

Sheriff's Certificate of Sale (Idaho Club – Parcel 51) – filed 12/22/2016	. Vol. LXIV - 7887
Sheriff's Certificate of Sale (Idaho Club – Parcel 52) – filed 12/22/2016	. Vol. LXIV - 7890
Sheriff's Certificate of Sale (Idaho Club – Parcel 53) – filed 12/22/2016	. Vol. LXIV - 7893
Sheriff's Certificate of Sale (Idaho Club – Parcel 54) – filed 12/22/2016	. Vol. LXIV - 7896
Sheriff's Certificate of Sale (Idaho Club – Parcel 55) – filed 12/22/2016	. Vol. LXIV - 7899
Sheriff's Certificate of Sale (Idaho Club – Parcel 56) – filed 12/22/2016	. Vol. LXIV - 7902
Sheriff's Certificate of Sale (Idaho Club – Parcel 57) – filed 12/22/2016	. Vol. LXIV - 7905
Sheriff's Certificate of Sale (Idaho Club – Parcel 58) – filed 12/22/2016	. Vol. LXIV - 7908
Sheriff's Certificate of Sale (Idaho Club – Parcel 59) – filed 12/22/2016	Vol. LXIV - 7911
Sheriff's Certificate of Sale (Idaho Club – Parcel 60) – filed 12/22/2016	Vol. LXIV - 7914
Sheriff's Certificate of Sale (Idaho Club – Parcel 61) – filed 12/22/2016	Vol. LXIV - 7917
Sheriff's Certificate of Sale (Idaho Club – Parcel 62) – filed 12/22/2016	Vol. LXIV - 7920
Sheriff's Certificate of Sale (Idaho Club – Parcel 63) – filed 12/22/2016	Vol. LXIV - 7923
Sheriff's Certificate of Sale (Idaho Club – Parcel 64) – filed 12/22/2016	Vol. LXIV - 7926
Sheriff's Certificate of Sale (Idaho Club – Parcel 65) – filed 12/22/2016	Vol. LXIV - 7929
Sheriff's Certificate of Sale (Idaho Club – Parcel 66) – filed 12/22/2016	Vol. LXIV - 7932
Sheriff's Certificate of Sale (Idaho Club – Parcel 67) – filed 12/22/2016	Vol. LXIV - 7935
Sheriff's Certificate of Sale (Idaho Club – Parcel 68) – filed 12/22/2016	Vol. LXIV - 7938
Sheriff's Certificate of Sale (Idaho Club – Parcel 69) – filed 12/22/2016	. Vol. LXIV - 7942
Sheriff's Certificate of Sale (Idaho Club – Parcel 70) – filed 12/22/2016	Vol. LXIV - 7945
Sheriff's Certificate of Sale (Idaho Club – Parcel 71) – filed 12/22/2016	Vol. LXIV - 7950
Sheriff's Certificate of Sale (Idaho Club – Parcel 72) – filed 12/22/2016	Vol. LXIV - 7954
Sheriff's Certificate of Sale (Idaho Club – Parcel 73) – filed 12/22/2016	Vol. LXIV - 7957
Sheriff's Certificate of Sale (Idaho Club – Parcel 74) – filed 12/22/2016	Vol. LXIV - 7960
Sheriff's Certificate of Sale (Idaho Club – Parcel 75) – filed 12/22/2016	Vol. LXIV - 7963
Sheriff's Certificate of Sale (Idaho Club – Parcel 76) – filed 12/22/2016	Vol. LXIV - 7966
Sheriff's Certificate of Sale (Idaho Club – Parcel 77) – filed 12/22/2016	Vol. LXIV - 7969
Sheriff's Certificate of Sale (Idaho Club – Parcel 78) – filed 12/22/2016	Vol. LXIV - 7972
Sheriff's Certificate of Sale (Idaho Club – Parcel 79) – filed 12/22/2016	Vol. LXIV - 7975

Sheriff's Certificate of Sale (Idaho Club – Parcel 8) – filed 12/22/2016	Vol. LXII - 7761
Sheriff's Certificate of Sale (Idaho Club – Parcel 80) – filed 12/22/2016	Vol. LXIV - 7978
Sheriff's Certificate of Sale (Idaho Club – Parcel 81) – filed 12/22/2016	Vol. LXIV - 7981
Sheriff's Certificate of Sale (Idaho Club – Parcel 82) – filed 12/22/2016	Vol. LXIV - 7984
Sheriff's Certificate of Sale (Idaho Club – Parcel 83) – filed 12/22/2016	Vol. LXV - 7987
Sheriff's Certificate of Sale (Idaho Club - Parcel 84) - filed 12/22/2016	Vol. LXV - 7990
Sheriff's Certificate of Sale (Idaho Club – Parcel 85) – filed 12/22/2016	Vol. LXV - 7993
Sheriff's Certificate of Sale (Idaho Club - Parcel 86) - filed 12/22/2016	Vol. LXV - 7996
Sheriff's Certificate of Sale (Idaho Club - Parcel 87) - filed 12/22/2016	Vol. LXV - 7999
Sheriff's Certificate of Sale (Idaho Club – Parcel 88) – filed 12/22/2016	Vol. LXV - 8002
Sheriff's Certificate of Sale (Idaho Club – Parcel 89) – filed 12/22/2016	Vol. LXV - 8005
Sheriff's Certificate of Sale (Idaho Club - Parcel 9) - filed 12/22/2016	Vol. LXII - 7764
Sheriff's Certificate of Sale (Idaho Club – Parcel 90) – filed 12/22/2016	Vol. LXV - 8008
Sheriff's Certificate of Sale (Idaho Club – Parcel 91) – filed 12/22/2016	Vol. LXV - 8011
Sheriff's Certificate of Sale (Idaho Club – Parcel 92) – filed 12/22/2016	Vol. LXV - 8014
Sheriff's Certificate of Sale (Idaho Club – Parcel 93) – filed 12/22/2016	Vol. LXV - 8017
Sheriff's Certificate of Sale (Idaho Club – Parcel 94) – filed 12/22/2016	Vol. LXV - 8020
Sheriff's Certificate of Sale (Idaho Club – Parcel 95) – filed 12/22/2016	Vol. LXV - 8023
Sheriff's Certificate of Sale (Idaho Club – Parcel 96) – filed 12/22/2016	Vol. LXV - 8027
Sheriff's Certificate of Sale (Idaho Club – Parcel 97) – filed 12/22/2016	Vol. LXV - 8030
Sheriff's Certificate of Sale (Idaho Club – Parcel 98) – filed 12/22/2016	Vol. LXV - 8033
Sheriff's Certificate of Sale (Idaho Club – Parcel 99) – filed 12/22/2016	Vol. LXV - 8036
Sheriff's Certificate on Return of Service, Writ of Execution – filed 04/06/2017	Vol. LXXV - 9446
Sheriff's Certificate on Return of Service, Writ of Execution (NIR) – filed 11/18/2016	Vol. LX - 7411
Sheriff's Certificate on Return of Service, Writ of Execution (VP, Inc.)- filed 11/18/2016	Vol. LX - 7424
Sheriff's Return on Sale – filed 12/22/2016	Vol. LXII - 7680
Sheriff's Return on Writ of Execution – filed 12/22/2016	Vol. LXII - 7714
Sheriff's Service on Writ of Execution – filed 09/21/2016	Vol. LIII - 6507
Special Appearance on Behalf of Defendant Mortgage Fund '08, LLC – filed 10/05/2010 INDEX	Vol. II - 228

Special Appearance on Behalf of Defendant Pensco Trust Co., Custodian FBO Barney Ng – filed 05/24/2010 . Vol. II 201
Stay Order (Mortgage Fund '08, LLC) – filed 09/29/2011
Stay Order (R.E. Loans, LLC) – filed 09/29/2011
Stipulation for Settlement and Dismissal of JV, LLC's Third Party Complaint Against Idaho Club Homeowner's Association, Inc. – filed 01/09/2015
Stipulation for Settlement and for Judgment as Between Defendant VP, Inc. and North Idaho Resorts and the Defendant JV, LLC – filed 08/24/2015
Stipulation to Entry of Judgment Against Charles W. Reeves and Anna B. Reeves – filed 11/19/2014 Vol. X - 1200
Stipulation to Entry of Judgment Against Dan S. Jacobson; Sage Holdings, LLC; and Steven G. Lazar – filed 01/02/2015
Stipulation to Entry of Judgment Against First American Title Company of Idaho – filed 12/17/2014 Vol. XIII - 1555
Stipulation to Entry of Judgment Against Idaho Club Homeowner's Association, Inc filed 01/12/2015Vol. XIII - 1673
Stipulation to Entry of Judgment Against Mountain West Bank – filed 02/04/2015Vol. XXI - 2452
Stipulation to Entry of Judgment Against Pend Oreille Bonner Development, LLC – filed 11/19/2014 Vol. X - 1178
Stipulation to Entry of Judgment Against Pend Oreille Bonner Development Holdings, Inc. $-$ filed $11/19/2014$ . Vol. $\times$ 1221
Subpoena Duces Tecum to First American Tile Company – filed 09/18/2015
Substitution of Counsel – filed 08/29/2011
Summons on Third Party Complaint brought by Third Party Plaintiff Valiant Idaho, LLC [Pend Oreille Bonner Development Holdings, Inc.] – filed 09/03/2014Vol. VI - 768
Supplemental Declaration of Jeff R. Sykes in Support of Memorandum in Reply to JV, LLC's Memorandum in Opposition to Valiant Idaho, LLC's Motion for Summary Judgment – filed 03/11/2015
Supplemental Memorandum in Support of Valiant Idaho, LLC's Motion Contesting JV, LLC's Third Party Claim; and Opposition to JV, LLC's Motion for Stay of Execution – filed 11/04/2016
Supreme Court Order re: 44583 - Consolidating Appeal nos. 44583, 44584 and 44585 - filed 11/04/2016Vol. I - 166
Supreme Court Order re: 44584 - Consolidating Appeal nos. 44583, 44584 and 44585 - filed 11/04/2016Vol. I - 168
Supreme Court Order re: 44585 - Consolidating Appeal nos. 44583, 44584 and 44585 - filed 11/04/2016Vol. I - 170
Γable of Contents
Third Party Defendant Idaho Club Homeowner's Association, Inc.'s Motion and Memorandum to Dismiss Claim Asserted by Third Party Plaintiff JV, LLC – filed 11/07/2014Vol. VIII - 996
Third Party Defendant Panhandle Management, Incorporated's Motion and Memorandum to Dismiss ClaimsAsserted by Third Party Plaintiff JV, LLC – filed 11/07/2014


Title Page	Vol. I - 1
Valiant Idaho, LLC's Amended Request for Additional Transcript and Record on Appeal – filed 7279	l 10/20/2016 Vol. I -
Valiant Idaho, LLC's Amended Request for Additional Transcript and Record on Appeal – filed LXVII - 8254	01/30/2017 Vol.
Valiant Idaho, LLC's Application for an Extension to Respond to VP, Incorporated's Motion for and Access of Parcels 1 and 2, and Application for Stay of Enforcement of Order Granting Motion – filed 03/28/2017	on to Enforce Judgment
Valiant Idaho, LLC's Closing Argument – filed 03/14/2016	Vol. XXXVII - 4444
Valiant Idaho, LLC's Counterclaim, Cross-claim and Third Party Complaint for Judicial Foreclo	
Valiant Idaho, LLC's Identification of Trial Exhibits – filed 01/14/2016	Vol. XXXVI - 4286
Valiant Idaho, LLC's Identification of Trial Witnesses – filed 01/14/2016	Vol. XXXVI - 4294
Valiant Idaho, LLC's Memorandum in Opposition to JV, LLC's Motion to Alter, Amend, and Remorandum Decision and Order; (2) Judgment; (3) Decree of Foreclosure; and (4) Order of Sa Vol. XLVI - 5584	
Valiant Idaho, LLC's Memorandum in Opposition to JV, LLC's Objection and Motion to Disallo Costs and Attorney's Fees – filed 08/11/2016	
Valiant Idaho, LLC's Memorandum in Opposition to VP, Inc.'s Motion for a New Trial – filed 08 5577	8/10/2016 Vol. XLVI -
Valiant Idaho, LLC's Memorandum in Opposition to VP, Inc.'s Motion to Alter, Amend and Rec Foreclosure and Judgment – filed 08/10/2016	
Valiant Idaho, LLC's Memorandum in Opposition to VP, Incorporated's Motion for Order Allow Parcels 1 and 2, and Application for Stay of Enforcement of Order Granting Motion to Enforce July 12/2017	udgment -filed
Valiant Idaho, LLC's Memorandum in Opposition to VP, Incorporated's Motion to Dissolve Tem Order – filed 04/18/2017	
Valiant Idaho, LLC's Memorandum in Reply to VP, Incorporated's Opposition to Motion to Clar Memorandum Decision and Order Granting Valiant Idaho, LLC's Motion to Enforce Judgment – LXXV - 9436	
Valiant Idaho, LLC's Memorandum in Response to VP, Inc.'s Objection and Motion to Disallow Costs and Attorney's Fees – filed 08/11/2016	
Valiant Idaho, LLC's Memorandum in Support of Motion for a Temporary Restraining Order and Injunction Against VP, Incorporated – filed 04/13/2017	
Valiant Idaho, LLC's Memorandum in Support of Motion for Sanctions Under IC 12-123 and IRC 08/11/2016	
Valiant Idaho, LLC's Memorandum in Support of Motion for Sanctions Under IC 12-123 and IRC	

Valiant Idaho, LLC's Memorandum of Costs and Attorney's Fees – filed 07/06/2016	Vol. XLI - 5019
Valiant Idaho, LLC's Memorandum of Costs and Attorneys' Fees Against JV, LLC - filed 11/25/20	16Vol. LX - 7438
Valiant Idaho, LLC's Motion Contesting JV, LLC's Third Party Claim; and Opposition to JV, LLC' Execution – filed 11/03/2016	
Valiant Idaho, LLC's Motion for a Temporary Restraining Order and Preliminary Injunction Againsfiled 04/13/2017	
Valiant Idaho, LLC's Motion for an Order of Sale of Real Property - filed 07/22/2015	Vol. XXV - 2880
Valiant Idaho, LLC's Motion for an Order of Sale of Real Property – filed 06/22/2016	Vol. XLI - 4985
Valiant Idaho, LLC's Motion for Entry of Default Against Counter-Defendant Genesis Golf Builders 12/08/2014	
Valiant Idaho, LLC's Motion for Entry of Default Against Cross-defendant T-O Engineers, Inc. – file VII - 879	ed 09/26/2014. Vol.
Valiant Idaho, LLC's Motion for Entry of Default Against Third Party Defendant Pend Oreille Bonne Holdings, Inc. – filed 10/03/2014	
Valiant Idaho, LLC's Motion for Entry of Default Against Third Party Defendant Amy Korengut – fi Vol. XI - 1394	led 12/08/2014
Valiant Idaho, LLC's Motion for Entry of Default Against Third Party Defendant Independent Mortg	
Valiant Idaho, LLC's Motion for Entry of Default Against Third Party Defendant C.E. Kramer Crane Inc. – filed 12/08/2014	
Valiant Idaho, LLC's Motion for Entry of Default Against Third Party Defendant Netta Source, LLC	
Valiant Idaho, LLC's Motion for Entry of Default Against Third Party Defendant Montaheno Investri 12/08/2014	
Valiant Idaho, LLC's Motion for Entry of Default Against Third Party Defendant Russ Capital Group 12/08/2014	
Valiant Idaho, LLC's Motion for Entry of Default Against Third Party Defendant Timberline Investm 12/22/2014	
Valiant Idaho, LLC's Motion for Entry of Default Against Third Party Defendant Bar K, Inc. – filed (XX - 2337	)2/02/2015 Vol.
Valiant Idaho, LLC's Motion for Entry of Default Against Third Party Defendants Frederick J. Grant Grant – filed 05/22/2015	
Valiant Idaho, LLC's Motion for Entry of Final Judgment – filed 05/20/2015	Vol. XXII - 2600
Valiant Idaho, LLC's Motion for Leave to Amend Third Party Complaint to Join an Additional Party	
Valiant Idaho, LLC's Motion for Relief from Automatic Stay – filed 09/21/2016	Vol. LIV - 6562

Valiant Idaho, LLC's Motion for Sanctions Under IC 12-123 and IRCP 11 - filed 11/03/2016Vol. LX - 73	75
Valiant Idaho, LLC's Motion for Summary Judgment Against JV, LLC; North Idaho Resorts, LLC; and VP, Incorporated – filed 01/20/2015	20
Valiant Idaho, LLC's Motion In Limine re: JV, LLC – filed 12/15/2015	34
Valiant Idaho, LLC's Motion <i>In Limine</i> re: North Idaho Resorts, LLC and VP, Inc. – filed 12/15/2015 Vol. XXXIV 4032	V -
Valiant Idaho, LLC's Motion to Alter, Amend and/or Reconsider the Order of Sale of Real Property – filed 08/19/201	
Valiant Idaho, LLC's Motion to Amend Decree of Foreclosure – filed 08/19/2015Vol. XXVII - 32	40
Valiant Idaho, LLC's Motion to Clarify Court's Memorandum Decision and Order Granting Valiant Idaho, LLC's Motion to Enforce Judgment – filed 03/20/2017	99
Valiant Idaho, LLC's Motion to Enforce Judgment Under IAR 13 (b)(10) and 13 (b)(13) – filed 02/08/2017 Vol. LXVII - 8268	
Valiant Idaho, LLC's Motion to Strike Inadmissible Evidence – filed 10/09/2015	33
Valiant Idaho, LLC's Notice of Depost – filed 04/13/2017	l 1
Valiant Idaho, LLC's Notice of Hearing on VP, Incorporated's Motion for Order Allowing Use and Access of Parcels and 2, etc. – filed 03/28/2017	
Valiant Idaho, LLC's Notice of Intent to Take Default – filed 09/10/2014	16
Valiant Idaho, LLC's Notice of Intent to Take Default – filed 09/25/2014	<b>'</b> 4
Valiant Idaho, LLC's Notice of Intent to Take Default – filed 10/03/2014	. 1
Valiant Idaho, LLC's Notice of Intent to Take Default – filed 12/08/2014	9
Valiant Idaho, LLC's Notice of Non-Objection to JV, LLC's Motion and Application for Stay of Execution Upon Posting a Cash Deposit, and Errata Thereto – filed 02/16/2017	.3
Valiant Idaho, LLC's Notice of Objection to the Consolidated Clerk's Record on Appeal – filed 05/02/2017 Volume Valiant Idaho, LLC's Notice of Objection to the Consolidated Clerk's Record on Appeal – filed 05/02/2017 Volume Valiant Idaho, LLC's Notice of Objection to the Consolidated Clerk's Record on Appeal – filed 05/02/2017 Volume Valiant Idaho, LLC's Notice of Objection to the Consolidated Clerk's Record on Appeal – filed 05/02/2017	1.
Valiant Idaho, LLC's Objection to JV, LLC's Proposed Judgment Submitted 09/10/2015 (As Between Defendants JV, LLC and North Idaho Resorts, LLC/VP Incorporated) – filed 09/16/2015	8
Valiant Idaho, LLC's Objections and Opposition to North Idaho Resorts, LLC and VP, Incorporated's Motion to Reconsider and Motion to Alter and Amend Judgment – filed 10/01/2015	1
Valiant Idaho, LLC's Reply to: (1) JV LLC's Answer to Valiant Idaho, LLC's Counterclaim, Cross-claim and Third-party Complaint for Judicial Foreclosure; and (2) JV LLC's Cross-claim and Third Party Complaint – filed 12/15/2014	
Valiant Idaho, LLC's Request for Additional Transcript and Record on Appeal – filed 09/23/2016 Vol. LIV - 658	1
Valiant Idaho, LLC's Request for Additional Transcript and Record on Appeal – filed 10/07/2016 Vol. LIX - 723	8
Valiant Idaho, LLC's Request for Additional Transcript and Record on Appeal – filed 10/20/2016 Vol. LIX - 726 INDEX	8

Valiant Idaho, LLC's Response and Objections to JV, LLC's Post-trial Memorandum and Argument – filed 05/26/2016
Valiant Idaho, LLC's Response and Rebuttal to VP, Inc.'s Closing Argument – filed 05/26/2016 Vol. XXXVIII - 4551
Valiant Idaho, LLC's Second Motion to Strike Inadmissible Evidence – filed 10/20/2015 Vol. XXXIII - 3940
Valiant Idaho, LLC's Third Motion for Summary Judgment - filed 09/25/2015
Valiant Idaho, LLC's Trial Brief – filed 01/21/2016
Valiant Idaho, LLC's Trial Brief – filed 01/25/2016
VP Inc.'s Motion to Strike the Declaration of William Haberman – filed 04/21/2016Vol. XXXVII - 4482
VP Incorporated's Answer to JV, LLC's Cross-Claim – filed 08/21/2015
VP, Inc. and NIR, LLC's Memorandum in Opposition to Valiant Idaho, LLC's Motion for Relief from Automatic Stay  – filed 09/28/2016
VP, Inc.'s Amended Exhibit List – filed 01/15/2016
VP, Inc.'s Amended Supplemental Expert Witness Disclosure – filed 01/08/2016
VP, Inc.'s Amended Supplemental Expert Witness Disclosure – filed 01/11/2016
VP, Inc.'s and North Idaho Resorts, LLC's Response to Valiant's Motion <i>In Limine</i> – filed 12/22/2015
VP, Inc.'s Exhibit List – filed 01/14/2016
VP, Inc.'s Expert Witness Disclosure – filed 11/27/2015
VP, Inc.'s Lay Witness Disclosure – filed 11/27/2015
VP, Inc.'s Memorandum in Opposition to Valiant Idaho, LLC's Motion to Enforce Judgment – filed 02/17/2017 Vol. LXX - 8746
VP, Inc.'s Memorandum in Opposition to Valiant Idaho, LLC's Motion to Clarify Court's Memorandum Decision and Order and Granting Valiant Idaho, LLC's Motion to Enforce Judgment – filed 03/29/2017
VP, Inc.'s Motion for a New Trial – filed 08/03/2016
VP, Inc.'s Motion for New Trial – filed 08/03/2016
VP, Inc.'s Motion to Alter, Amend, and Reconsider the Decree of Foreclosure and Judgment – filed $08/03/2016$ Vol. XLVI - 5553
VP, Inc.'s Motion to Amend Answer to Assert an Affirmative Defense – filed 01/27/2016Vol. XXXVII - 4413
VP, Inc.'s Opposition to Valiant Idaho's Memorandum of Costs and Attorney Fees – filed 07/20/2016 Vol. XLV - 5503
VP, Inc.'s Supplemental Expert Witness Disclosure – filed 12/04/2015
VP, Incorporated's Answer to Valiant Idaho, LLC's Counterclaim, Cross-claim and Third-party Complaint for Judicial Foreclosure – filed 12/11/2014

VP, Incorporated's Motion to Dismiss Third Party Complaint – filed 10/06/2014	Vol. VIII - 959
VP, Incorporated's Reply on Motion to Dismiss Third Party Complaint and Response to Motion filed 11/14/2014	
VP's Closing Argument – filed 05/12/2016	Vol. XXXVII - 4535
Wells Fargo's Motion to Dismiss with Prejudice – filed 01/23/2012	Vol. II - 298
Withdrawal of Application for Stay - filed 11/22/2016	Vol. LX - 7436
Writ of Assistance – filed 03/06/2017	Vol. LXXV - 9361
Writ of Assistance – filed 04/11/2017	Vol. LXXVII - 9635
Writ of Execution – filed 09/21/2016	Vol. LII - 6318
Writ of Execution – filed 10/05/2016	Vol. LIV - 6611
Writ of Execution – filed 12/22/2016	Vol. LXI - 7464
Writ of Execution (Continued) – filed 09/21/2016	Vol. LIII - 6396
Writ of Execution (Continued) – filed 10/05/2016	Vol. LV - 6667
Writ of Execution (Continued) – filed 10/05/2016	Vol. LVI - 6801
Writ of Execution (Continued) – filed 12/22/2016	Vol. LXII - 7594
Writ of Execution Against JV, LLC – filed 01/09/2017	Vol. LXVI - 8232
Writ of Execution Against JV, LLC - filed 04/06/2017	Vol. LXXVI - 9448
Writ of Execution Against JV, LLC – filed 10/06/2016	Vol. LVI - 6814
Writ of Execution Against JV, LLC for Boundary County – filed 01/30/2017	Vol. LXVII - 8262
Writ of Execution Against JV, LLC for Boundary County – filed 10/13/2016	Vol. LIX - 7255
Writ of Execution Against JV, LLC for Boundary County (268815) - filed 10/31/2016	Vol. LIX - 7303
Writ of Execution Against North Idaho Resorts, LLC – filed 10/06/2016	Vol. LVI - 6806
Writ of Execution Against North Idaho Resorts, LLC for Boundary County - filed 10/13/2016	Vol. LIX - 7260
Writ of Execution Against North Idaho Resorts, LLC for Boundary County (268813) – filed 10/3 - 7294	1/2016 Vol. LIX
Writ of Execution Against North Idaho Resorts, LLC for Boundary County - filed 11/18/2016	Vol. LX - 7413
Writ of Execution Against VP, Incorporated – filed 10/06/2016	Vol. LVI - 6822
Writ of Execution Against VP, Incorporated for Boundary County – filed 10/13/2016	Vol. LIX - 7265
Writ of Execution Against VP, Incorporated for Boundary County – filed 11/18/2016	Vol. LX - 7426
Writ of Execution Against VP, Incorporated for Boundary County (268811) – filed 10/31/2016	Vol. LIX - 7285



Richard L. Stacey, ISB #6800
Jeff R. Sykes, ISB #5058
Chad M. Nicholson, ISB #7506
McCONNELL WAGNER SYKES & STACEY PLLC
827 East Park Boulevard, Suite 201

Boise, Idaho 83712

Telephone: 208.489.0100
Facsimile: 208.489.0110
stacey@mwsslawyers.com
sykes@mwsslawyers.com
nicholson@mwsslawyers.com

Attorneys For Valiant Idaho, LLC

# IN THE DISTRICT COURT OF THE FIRST JUDICIAL DISTRICT OF THE STATE OF IDAHO, IN AND FOR THE COUNTY OF BONNER

VALIANT IDAHO, LLC,

an Idaho limited liability company,

Cross-Claimant/Respondent,

VS.

JV, L.L.C.,,

an Idaho limited liability company,

Cross-Defendant/Appellant;

and

Case No. CV-09-1810

VALIANT IDAHO, LLC'S AMENDED REQUEST FOR ADDITIONAL TRANSCRIPT AND RECORD ON APPEAL

Honorable Barbara A. Buchanan

ORIGINAL

GENESIS GOLF BUILDERS, INC.,

formerly known as NATIONAL GOLF BUILDERS, INC., a Nevada corporation,

Plaintiff,

VS.

PEND OREILLE BONNER DEVELOPMENT, LLC,

a Nevada limited liability company; et al.,

Defendants.

AND RELATED COUNTER, CROSS AND THIRD PARTY ACTIONS PREVIOUSLY FILED HEREIN.

TO: The Above-Named Cross-Defendant/Appellant JV L.L.C.

TO: Gary A. Finney, Esq.

Finney Finney & Finney, P.A. 120 East Lake Street, Suite 317 Sandpoint, Idaho 83864

TO: The Clerk of the Above-Entitled Court

# **NOTICE IS HEREBY GIVEN THAT:**

Pursuant to Rule 19 of the Idaho Appellate Rules ("I.A.R."), Cross-Claimant/Respondent Valiant Idaho, LLC ("Valiant"), by and through its attorneys of record, McConnell Wagner Sykes & Stacey PLLC, requests the inclusion of the following material in the Reporter's Transcript and Clerk's Record in addition to that required by the I.A.R. and the *Amended* Notice of Appeal filed January 13, 2017 ("Amended Notice") by Cross-Defendant/Appellant JV L.L.C. ("JV").

#### REPORTER'S TRANSCRIPT(S)

- 1. Valiant requests preparation of the following portions of the reporter's transcript(s):
- a. Reporter's transcript of the proceedings, in their entirety, before the Honorable Barbara Buchanan at 1:30 p.m. on November 4, 2016.

Court ReporterDatePages EstimateKathy PlizgaNovember 4, 2016Less than 100

#### CLERK'S RECORD

- 2. In addition to the Standard Record, as set forth in I.A.R. 28(b)(1) and in JV's Amended Appeal, Valiant requests the following to be included within the Clerk's Record:
- a. Valiant's Motion For Relief From Automatic Stay filed on or about September 21, 2016;
- b. Memorandum in Support of Valiant's Motion For Relief From Automatic Stay filed on or about September 21, 2016;
- c. Declaration of Richard L. Stacey in Support of Valiant's Motion For Relief From Automatic Stay filed on or about September 21, 2016;
- d. Notice of Denial of Oral Argument on Valiant's Motion For Relief From Automatic Stay filed on or about September 23, 2016;
- e. Memorandum Decision and Order Granting Valiant's Motion For Relief From Automatic Stay entered on or about October 7, 2016;
- f. Application and Declaration of Richard L. Stacey For Writ of Execution Against JV L.L.C. filed on or about October 13, 2016;

- g. Writ of Execution Against JV L.L.C. for Boundary County issued October 13, 2016;
- h. Order Re: JV L.L.C.'s Third Party Claim and Motion For Stay of Execution entered November 4, 2016;
  - i. Order Imposing Rule 11 Sanctions entered December 6, 2016; and
  - j. Judgment Re: Rule 11 Sanctions entered December 6, 2016.
  - 3. I certify that:
- a. A copy of this *Amended* Request For Additional Transcript and Record on Appeal has been served upon each Reporter from whom a transcript is requested, as follows:

Ms. Kathy Plizga Bonner County Courthouse 215 South First Avenue Sandpoint, Idaho 83864

- b. The estimated fee of \$200.00 for preparation of the Reporter's Transcript, determined pursuant to I.A.R. 24(c), has been paid to the Clerk of the District Court;
- c. The estimated fee of \$100.00 for preparation of the Clerk's Record, determined pursuant to I.A.R. 27(d), has been paid to the Clerk of the District Court; and

//// ////

. . . .

////

////

d. Service has been made upon all parties required to be served pursuant to I.A.R. 20.

**DATED** this 27<sup>th</sup> day of January 2017.

McCONNELL WAGNER SYKES & STACEY PLLC

BY:

Richard L. Stacey

Attorneys For Valiant Idaho, LLC

### **CERTIFICATE OF SERVICE**

**I HEREBY CERTIFY** that on the 27<sup>th</sup> day of January 2017, a true and correct copy of the foregoing document was served by the method indicated below upon the following party(ies):

Gary A. Finney, Esq. Finney Finney & Finney, P.A. 120 East Lake Street, Suite 317 Sandpoint, Idaho 83864 Telephone: 208.263.7712 Facsimile: 208.263.8211 Counsel For J.V., LLC	[ ✓] U.S. Mail [ ] Hand Delivered [ ✓] Facsimile [ ] Overnight Mail [ ] Electronic Mail garyfinney@finneylaw.net
Susan P. Weeks, Esq. James, Vernon & Weeks, PA 1626 Lincoln Way Coeur d'Alene, Idaho 83814 Telephone: 208.667.0683 Facsimile: 208.664.1684 Counsel For VP Incorporated/North Idaho Resorts	[ ✓] U.S. Mail [ ] Hand Delivered [ ✓] Facsimile [ ] Overnight Mail [ ] Electronic Mail sweeks@jvwlaw.net
Ms. Kathy Plizga Bonner County Courthouse 215 South First Avenue Sandpoint, Idaho 83864	[ ✓] U.S. Mail

# With one copy via United States Mail to:

Honorable Barbara A. Buchanan Judge of the First Judicial District Bonner County Courthouse 215 South First Avenue Sandpoint, Idaho 83864

Richard L Stacev

# IN THE DISTRICT COURT OF THE FIRST JUDICIAL DISTRICT OF THE STATE OF IDAHO, IN AND FOR THE COUNTY OF BOUNDARY

(Bonner Co. Case SO AH | : |

**SERVE:** JV, L.L.C., by its agent, Mr. William A. Berry

**CASE #:** CV-2009-1810 (Bonner Co. Case)

#### SHERIFF'S CERTIFICATE ON RETURN OF SERVICE, WRIT OF EXECUTION

GENESIS GOLF BUILDERS, INC., formerly known as NATIONAL GOLF BUILDERS, INC., a Nevada corporation,

VS

PEND OREILLE BONNER DEVELOPMENT, LLC, a Nevada limited liability company; et al.,

AND RELATED COUNTER, CROSS AND THIRD PARTY ACTIONS PREVIOUSLY FILED HEREIN.

DAVID KRAMER, SHERIFF OF BOUNDARY COUNTY, DOES CERTIFY THAT HIS OFFICE RECEIVED A WRIT OF EXECUTION, WITH SUFFICIENT COPIES FOR SERVICE AND EXECUTION, ON 10/24/2016, AND THAT THE SAME WAS EXECUTED WITHIN BOUNDARY COUNTY, IDAHO, AGAINST CERTAIN INTANGIBLE PERSONAL PROPERTY OF DEFENDANT JV, L.L.C., WHICH ENTITY WAS SERVED BY PERSONALLY SERVING ITS AGENT, MR. WILLIAM A. BERRY, WITH NOTICE AT THE BOUNDARY COUNTY SHERIFF'S OFFICE, BOUNDARY COUNTY, IDAHO, ON 10/24/2016:

ON 10/24/2016 I DID LEVY UPON ALL RIGHT, TITLE, AND INTEREST OF THE ABOVE NAMED DEFENDANT IN AND TO THE FOLLOWING DESCRIBED INTANGIBLE PERSONAL PROPERTY, TO WIT:

JV's chose in action to collect amounts owed pursuant to the Secured Promissory Note, and any and all amendments or modifications thereto, entered into between JV and VP, Incorporated, dated October 20, 1995. The chose of action identified herein specifically includes, but is not necessarily limited to, JV's claims, defenses, causes of action and appeal rights associated with Bonner County Case Nos. CV-2009-01810 and CV-2011-0135, and Idaho Supreme Court Docket No. 42479-2014 ("JV Property").

NOTICES OF LEVY/SALE	\$ \$	0.00 20.00 (INVOICED TO PLAINTIFF)
POSTING CERTIFICATE OF SALE	\$	41.00 (INVOICED TO PLAINTIFF) 0.00
SHERIFF'S COMMISSION RECORDING FEES	\$ \$	0.00
WRIT AMOUNT SHERIFF'S SER/RET FEE	\$ \$	15,679.88 50.00 (prepaid by plaintiff Valiant)

IUIAL 15./90.88 **FULL AMOUNT COLLECTED** 

\$ 0.00 APPEAL FILED BY DEFENDANT JV WITH POSTING OF BOND TO STAY EXECUTION – WRIT EXPIRED

PAID TO PLAINTIFF

\$ 0.00

THIS WRIT, BONNER COUNTY CASE CV09-1810, IS RETURNED TO THE COURT

#### **UN SATISFIED**

I DID SERVE THE DEFENDANT/PLAINTIFF AND/OR THIRD PARTY, IF APPLICABLE, WITH A COPY OF (1) THE WRIT OF EXECUTION; (2) SHERIFF'S NOTICE OF LEVY UNDER WRIT OF EXECUTION; (3) A NOTICE OF EXEMPTIONS AVAILABLE UNDER FEDERAL AND STATE LAW; (4) INSTRUCTIONS TO DEBTORS AND THIRD PARTIES FOR ASSERTING A CLAIM OF EXEMPTION; (5)A FORM FOR MAKING A CLAIM OF EXEMPTION AND (6) NOTICE OF SHERIFF'S SALE AT THE LAST KNOWN MAILING ADDRESS OF THE DEFENDANT/PLAINTIFF AND ATTORNEYS OF RECORD.

SHERIFF DAVID KRAMER

BY CIVIL DEPUTY:

DATE: 01/26

WRIT OF EXECUTION RETURNED TO THE COURT OF BONNER COUNTY



Richard L. Stacey, ISB #6800 Jeff R. Sykes, ISB #5058 Chad M. Nicholson, ISB #7506 McCONNELL WAGNER SYKES & STACEY PLLC 827 East Park Boulevard, Suite 201 Boise, Idaho 83712

Telephone: 208.489.0100 Facsimile: 208.489.0110 stacey@mwsslawyers.com sykes@mwsslawyers.com nicholson@mwsslawyers.com

Attorneys For Valiant Idaho, LLC

STATE OF IDAHO County of Bonner FILED 1-30-11 ATAL O'CLOCK T M CLERK. DISTRICT COURT CLERK. Deputy

### IN THE DISTRICT COURT OF THE FIRST JUDICIAL DISTRICT OF THE STATE OF IDAHO, IN AND FOR THE COUNTY OF BONNER

GENESIS GOLF BUILDERS, INC.,

formerly known as NATIONAL GOLF BUILDERS, INC., a Nevada corporation,

Plaintiff,

VS.

PEND OREILLE BONNER DEVELOPMENT, LLC,

a Nevada limited liability company; et al.,

Defendants.

AND RELATED COUNTER, CROSS AND THIRD PARTY ACTIONS PREVIOUSLY FILED HEREIN.

Case No. CV-09-1810

WRIT OF EXECUTION AGAINST JV, L.L.C. FOR BOUNDARY COUNTY

Honorable Barbara A. Buchanan

ORIGINAL

WRIT OF EXECUTION AGAINST JV, L.L.C. FOR BOUNDARY COUNTY | Page 1 I:\1547.201\PLD\Post-Trial\Writ Boundary-JV 161012.docx

#### TO: THE SHERIFF OF BONNER COUNTY, STATE OF IDAHO

WHEREAS, on August 22, 2016, Valiant Idaho, LLC ("Valiant") recovered a Judgment Re: Costs and Attorneys' Fees ("Judgment") in the First Judicial District of the State of Idaho, in and for the County of Bonner. A true and correct copy of the Judgment is attached hereto as <a href="Exhibit 1">Exhibit 1</a> and incorporated by reference as if fully set forth herein.

WHEREAS, the Judgment orders and adjudges that Valiant has been awarded costs and attorneys' fees against JV, L.L.C. ("JV") in the total amount of \$15,554.88.

WHEREAS, Valiant is entitled to post-judgment interest accruing on the Judgment, as follows:

Judgment as of 08.22.16	\$ 15,554.88	
Post-Judgment interest [5.625%] through 10.13.16	\$ 124.80	[\$2.40 per diem]
Amount received since entry of Judgment	\$0.00	
Total Amount Owing From JV on Judgment as of October 13, 2016	\$ <u>15,679.88</u>	

**NOW, THEREFORE,** you, the Sheriff of Boundary County, are hereby required to satisfy said Judgment, plus post-judgment interest, fees and costs, as follows: (1) out of the personal property of JV; and (2) out of the personal property of JV held by its members, managers, personal representatives, agents, tenants, trustees or assignees, or the financial institutions of JV.

If sufficient personal property cannot be found, then you are to satisfy said Judgment out of any real property belonging to JV as of the day the Judgment was entered or docketed, or at any time thereafter, and make return of this Writ of Execution Against JV, L.L.C. ("Writ") within sixty (60) days after receipt of the Writ with what you have done endorsed thereon.

ATTEST my hand and the seal of said Court this <u>13</u> day of October 2016.

MICHAEL W. ROSEDALE CLERK OF THE COURT – BONNER COUNT

y: <u>Lauu</u>

STATE OF IDAHO
COUNTY OF BONNER
FIRST JUDICIAL DISTRICT
2016 AUG 22 PM 3: 41
CLERK DISTRICT COURT
DEPUTY

IN THE DISTRICT COURT OF THE FIRST JUDICIAL DISTRICT OF THE STATE OF IDAHO, IN AND FOR THE COUNTY OF BONNER

GENESIS GOLF BUILDERS, INC., formerly known as NATIONAL GOLF BUILDERS, INC., a Nevada corporation,	) ) ) CASE NO. CV-2009-0001810
Plaintiff,	JUDGMENT re: COSTS AND ATTORNEYS' FEES
<b>v.</b>	
PEND OREILLE BONNER DEVELOPMENT, ) LLC, a Nevada limited liability company, et al.,	
Defendants. )	
AND RELATED COUNTER, CROSS AND THIRD PARTY ACTIONS PREVIOUSLY FILED HEREIN )	

#### JUDGMENT IS ENTERED AS FOLLOWS:

- Valiant Idaho, LLC is awarded costs and attorneys' fees against Pend Oreille Bonner
  Development, LLC, in the amount of \$731,275.48. This amount shall be incorporated
  into the Judgment as part of Valiant's first priority position pursuant to the 2007
  RE Loans Mortgage.
- Valiant Idaho, LLC is awarded costs against North Idaho Resorts, LLC in the amount of \$10,369.93.

JUDGMENT re: COSTS AND ATTORNEYS' FEES - 1

EXHIBIT 1

- 3. Valiant Idaho, LLC is awarded costs against JV, LLC in the amount of \$15,554.88.
- 4. Valiant Idaho, LLC is awarded costs against VP, Incorporated in the amount of \$15,554.88.

IT IS SO ORDERED.

DATED this 22 day of August, 2016.

Barbara Buchanan District Judge

#### CERTIFICATE OF SERVICE

I hereby certify that a true and correct copy of the foregoing was mailed, postage prepaid AND a courtesy copies sent by electronic mail, this 22 day of August, 2016, to:

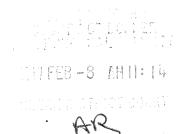
Gary A. Finney
FINNEY FINNEY, PA
120 East Lake Street, Suite 317
Sandpoint, Idaho 83864
Facsimile: 208.263.8211
finneylaw@finneylaw.net
(Attorneys for For J.V., LLC)

Susan P. Weeks
Daniel M. Keyes
JAMES, VERNON & WEEKS, PA
1626 Lincoln Way
Coeur d'Alene, Idaho 83814
Facsimile: 208.664.1684
sweeks@jvwlaw.net
dkeyes@jvwlaw.net
(Attorneys for VP, Incorporated/North Idaho Resorts, LLC)

Richard L. Stacey
Jeff R. Sykes
Chad M. Nicholson
McCONNELL WAGNER SYKES
& STACEY, PLLC.
827 East Park Boulevard, Suite 201
Boise, ID 83712
Facsimile: 208.489.0110
stacey@mwsslawyers.com
sykes@mwsslawyers.com
nicholson@mwsslawyers.com
(Attorney for R.E. Loans, LLC; and Valiant Idaho, LLC)

Deputy Clerk

JUDGMENT re: COSTS AND ATTORNEYS' FEES - 3



Richard L. Stacey, ISB #6800 Jeff R. Sykes, ISB #5058 Chad M. Nicholson, ISB #7506 McCONNELL WAGNER SYKES & STACEY PLLC 827 East Park Boulevard, Suite 201

Boise, Idaho 83712
Telephone: 208.489.0100
Facsimile: 208.489.0110
stacey@mwsslawyers.com
sykes@mwsslawyers.com
nicholson@mwsslawyers.com

Attorneys For Valiant Idaho, LLC

# IN THE DISTRICT COURT OF THE FIRST JUDICIAL DISTRICT OF THE STATE OF IDAHO, IN AND FOR THE COUNTY OF BONNER

#### GENESIS GOLF BUILDERS, INC.,

formerly known as NATIONAL GOLF BUILDERS, INC., a Nevada corporation,

Plaintiff.

VS.

PEND OREILLE BONNER DEVELOPMENT, LLC,

a Nevada limited liability company; et al.,

Defendants.

AND RELATED COUNTER, CROSS AND THIRD PARTY ACTIONS PREVIOUSLY FILED HEREIN. Case No. CV-09-1810

VALIANT IDAHO, LLC'S MOTION TO ENFORCE JUDGMENT UNDER I.A.R. 13(b)(10) AND 13(b)(13)

Honorable Barbara A. Buchanan

Hearing:

February 24, 2017 – 1:30 p.m. PST

VALIANT IDAHO, LLC'S MOTION TO ENFORCE
JUDGMENT UNDER I.A.R. 13(b)(10) AND 13(b)(13) | Page 1
I:\1547.201\PLD\Post-Trial\Enforce Judgment-Motion 170131.docx



COMES NOW, Valiant Idaho, LLC ("Valiant"), by and through its attorneys of record,

McConnell Wagner Sykes & Stacey PLLC, and, pursuant to Rules 13(b)(10) and 13(b)(13) of the

Idaho Appellate Rules, moves this Court for an order enforcing the Judgment entered

July 20, 2016 as it relates to and affects Parcels 1 and 2 of the real property more particularly

described in Exhibit A to said Judgment, and which parcels were previously owned by

VP, Incorporated.

This motion is made and based upon the records and files herein; the Memorandum in

Support of [Valiant's] Motion To Enforce Judgment Under I.A.R. 13(b)(1) and 13(b)(13) and the

Declaration of Richard L. Stacey in Support of [Valiant's] Motion To Enforce Judgment Under

I.A.R. 13(b)(1) and 13(b)(13) filed concurrently herewith; and any further evidence that may be

presented at the hearing of this motion.

**DATED** this 6<sup>th</sup> day of February 2017.

McCONNELL WAGNER SYKES & STACEY PLLC

BY:

Richard L. Stacev

Attorneys For Valiant Idaho, LLC

#### **CERTIFICATE OF SERVICE**

**I HEREBY CERTIFY** that on the 6<sup>th</sup> day of February 2017, a true and correct copy of the foregoing document was served by the method indicated below upon the following party(ies):

Gary A. Finney, Esq.	[ ✓] U.S. Mail	
Finney Finney & Finney, P.A.	Hand Delivered	
120 East Lake Street, Suite 317	[ ] Facsimile	
Sandpoint, Idaho 83864	[ ] Overnight Mail	
Telephone: 208.263.7712	[ ] Electronic Mail	
Facsimile: 208.263.8211	com/finance/finance/overnot	
Counsel For J.V., LLC	garyfinney@finneylaw.net	
Susan P. Weeks, Esq.	[ ✓] U.S. Mail	
James, Vernon & Weeks, PA	[ ] Hand Delivered	
1626 Lincoln Way	[ ] Facsimile	
Coeur d'Alene, Idaho 83814	[ ] Overnight Mail	
Telephone: 208.667.0683	[ ] Electronic Mail	
Facsimile: 208.664.1684	swoolse@iverlow.not	
Counsel For VP Incorporated/North Idaho Resorts	sweeks@jvwlaw.net	

#### With two copies via United States Mail to:

Honorable Barbara A. Buchanan Judge of the First Judicial District Bonner County Courthouse 215 South First Avenue Sandpoint, Idaho 83864

Richard L. Stacey



Richard L. Stacey, ISB #6800 Jeff R. Sykes, ISB #5058 Chad M. Nicholson, ISB #7506

McCONNELL WAGNER SYKES & STACEY PLLC

827 East Park Boulevard, Suite 201

Boise, Idaho 83712

Telephone: 208.489.0100 Facsimile: 208.489.0110 stacey@mwsslawyers.com sykes@mwsslawyers.com nicholson@mwsslawyers.com

Attorneys For Valiant Idaho, LLC

## IN THE DISTRICT COURT OF THE FIRST JUDICIAL DISTRICT OF THE STATE OF IDAHO, IN AND FOR THE COUNTY OF BONNER

GENESIS GOLF BUILDERS, INC.,

formerly known as NATIONAL GOLF BUILDERS, INC., a Nevada corporation,

Plaintiff,

VS.

PEND OREILLE BONNER DEVELOPMENT, LLC,

a Nevada limited liability company; et al.,

Defendants.

AND RELATED COUNTER, CROSS AND THIRD PARTY ACTIONS PREVIOUSLY FILED HEREIN. Case No. CV-09-1810

MEMORANDUM IN SUPPORT OF VALIANT IDAHO, LLC'S MOTION TO ENFORCE JUDGMENT UNDER I.A.R. 13(b)(10) AND 13(b)(13)

Honorable Barbara A. Buchanan

Hearing:

February 24, 2017 – 1:30 p.m. PST

MEMORANDUM IN SUPPORT OF VALIANT IDAHO, LLC'S MOTION TO ENFORCE JUDGMENT UNDER I.A.R. 13(b)(10) AND 13(b)(13) | Page 1 I:\1547.201\PLD\Post-Tria\Enforce Judgment-Memo 170203.docx

COMES NOW, Valiant Idaho, LLC ("Valiant"), by and through its attorneys of record, McConnell Wagner Sykes & Stacey PLLC, and files its Memorandum in Support of Motion To Enforce Judgment Under I.A.R, 13(b)(10) and 13(b)(13).

#### I. INTRODUCTION

On July 20, 2016, this Court separately entered a <u>Decree of Foreclosure</u> ("Decree") and a <u>Judgment</u> ("Judgment") in favor of Valiant. The Judgment awarded Valiant damages in the amount of \$21,484,912.26 and determined that Valiant's mortgages [see, Decree, ¶1] ("Valiant Mortgages") were prior in right, title and interest to any interests held by VP, Incorporated ("VP") or any of the other Defendants in this case. The Decree further ordered the sale of the real property encumbered by the Valiant Mortgages to pay-off the Judgment amounts awarded to Valiant.

On October 11, 2016, Valiant sent to the Bonner County Sheriff's office a Letter of Instruction to Sheriff on Writ of Execution instructing the Sheriff of Bonner County to execute and levy upon the real property subject to the Valiant Mortgages. Declaration of Richard L. Stacey in Support of [Valiant's] Motion to Enforce Judgment Under LA.R. 13(b)(1) and 13(b)(13) ("Stacey Dec."), Ex. 1. The Bonner County Sheriff recorded the Writ of Execution and Notice of Levy Under Writ of Execution in the real property records of Bonner County on October 12, 2016. Id., Exs. 2-3. The Notice of Sheriff's Sale ("Notice of Sale") was sent to all interested parties, including VP, on October 14, 2016 by certified mail. Declaration of Sally Mitchell in Support of Supplemental Memorandum Supporting [Valiant's] Motion Contesting JV L.L.C.'s Third Party Claim; and Opposition to JV L.L.C.'s Motion For Stay of Execution filed on or about November 4, 2016 ("Mitchell Dec."), ¶ 4; Stacey Dec., Ex. 4.

On October 17, 2016, the law firm of James, Vernon & Weeks, P.A., accepted delivery of the Notice of Sale. *Id.*, Ex. C. The Notice of Sale was also posted in three public places in the precinct where the real property is situated and published in *The Sandpoint Daily Bee* once a week for the same period prior to the time set for the sale.

The Bonner County Sheriff conducted the Sheriff's Sale on November 7, 2016, in accordance with the Notice of Sale. Valiant credit bid Judgment amounts to purchase all of the parcels subject to the Valiant Mortgages (except one) at said sale, including, but not limited to, two parcels owned and occupied by VP. These parcels were the subject of much discussion in briefing filed pursuant to Valiant's Motion For Order of Sale of Real Property filed on or about June 22, 2016, as certain infrastructure for the sanitary sewer and water systems is affixed to said parcels. These parcels were identified in the Judgment, Decree and Notice of Sale as Parcel 1 and Parcel 2 (collectively, "Parcels"). Sheriff's Certificates of Sale transferring ownership of these Parcels to Valiant were recorded on November 8, 2016 in the real property records of Bonner County, Idaho, as Instrument Nos. 897573 and 897574. See Stacey Dec., Ex. 5 attachments. The Certificates of Sale for the remainder of the properties purchased by Valiant were also recorded in the Bonner County Recorder's Office and attached to the Sheriff's Return on Sale filed with this Court on December 22, 2016.

Section C(2)(y) of the Decree orders as follows:

After the sale of any Parcel(s) of the Idaho Club Property..., the purchaser...shall be let into possession of said Parcel(s) on production of the certificate of sale or a duly authenticated copy thereof, and each and every other party to this action who may be in possession of any portion of said Parcel(s), and every other person who since the filing of this action has come into possession thereof, or any part thereof, shall deliver to such grantee or grantees named in the certificate of sale possession of the Parcel(s) as described under the certificate of sale.

Decree, Section C(2)(y) (emphasis added).

On December 9, 2016, counsel for Valiant sent VP's counsel a letter: (1) formally

notifying VP that Valiant had purchased the Parcels and presenting the Certificates of Sale for

said Parcels; (2) advising that rental fees of \$866.09 per diem were accruing until VP delivered

said Parcels to Valiant; and (3) requesting access to said Parcels and any improvements

constructed thereon for purposes of inspection. Stacey Dec., Ex. 5. On December 19, 2016,

VP's counsel responded that she had reviewed the Decree and questioned Valiant's right of

inspection and the daily rental fees. Id., Ex. 6. Despite counsel's acknowledgment that she had

reviewed the Decree, VP did not deliver possession of the Parcels to Valiant.

On December 22, 2016, Valiant's counsel sent another letter to VP's counsel demanding

that VP deliver possession of the Parcels on or before the close of business on December 23, 2016.

Id., Ex. 7. This letter further asked VP to turn-over any hookup/tap fees it had collected from

Idaho Club property owners since Valiant took ownership of the Parcels on November 7, 2016.

Id. VP did not respond to this letter, deliver possession of the subject Parcels to Valiant, or

disgorge the hook up/tap fees it has collected.

On December 30, 2016, Valiant's counsel sent VP's counsel a formal Notice of Eviction

("Notice of Eviction") demanding that VP: (1) vacate the premises and deliver the Parcels to

Valiant on or before February 3, 2017; (2) pay daily rental fees accrued through said date of

\$76,215.92; and (3) disgorge any hookup/tap fees that VP had collected since Valiant took

ownership of the Parcels. Id., Ex. 8. VP did not vacate the premises or otherwise respond to the

Notice of Eviction.

MEMORANDUM IN SUPPORT OF VALIANT IDAHO, LLC'S MOTION TO ENFORCE JUDGMENT UNDER I.A.R. 13(b)(10) AND 13(b)(13) | Page 4

I:\1547.201\PLD\Post-Trial\Enforce Judgment-Memo 170203.doex

8274

Since the Notice of Eviction was sent to VP's counsel, Valiant learned that VP has initiated a lawsuit to collect sanitary sewer and water hookup fees from certain property owners. On December 12, 2016, which is over a month after Valiant purchased the Parcels at the Sheriff's sale, VP filed a lawsuit against Mountain West Bank ("MWB") seeking to collect \$90,000.0 in unpaid hookup fees. *Id.*, Ex. 9. This lawsuit conveniently fails to acknowledge that VP no longer has any legal right or ability to allow anyone to connect to Valiant's systems and infrastructure. VP apparently believes that it can continue to collect hookup fees in direct violation of the Decree until VP has been formally ejected from the Parcels.

Valiant asks this Court to enforce its Decree, eject VP from Valiant's property, and award Valiant unpaid rent from the date Valiant purchased the Parcels until VP delivers possession to Valiant.

#### II. LEGAL ARGUMENT

#### A. Valiant Is Entitled To A Writ of Ejectment Pursuant To The Decree.

Rules 13(b)(10) and 13(b)(13) of the Idaho Appellate Rules provide:

In civil actions, unless prohibited by order of the Supreme Court, the district court shall have the power and authority to rule upon the following motions and to take the following actions during the pendency on an appeal;

- .
- (10) Make any order regarding the use, preservation or possession of any property which is the subject of the action on appeal.
- (13) Take any action or enter any order required for the enforcement of any judgment or order.
- Id. Regardless of the notices of appeal filed by VP, North Idaho Resorts, LLC and JV, LLC, this Court is still vested with jurisdiction and authority to enforce its Decree. As set forth

hereinabove, the Decree orders VP to deliver possession of the Parcels to Valiant upon being provided copies of the Certificates of Sale. Decree at Section C(2)(y). Valiant has presented to VP, on two separate occasions, Certificates of Sale establishing that Valiant is the rightful owner of the Parcels. VP's counsel has reviewed the Decree and is familiar with its requirements. VP is intentionally violating the Court's order by refusing to immediately deliver possession of the Parcels to Valiant. As such, this Court should enter a writ of ejectment ordering that VP be immediately ejected from the Parcels and prohibiting it from further utilizing Valiant's sanitary sewer/water systems and associated infrastructure.

### B. <u>Valiant Is Entitled To Damages Caused By VP's Wrongful Occupation Of The Parcels.</u>

The Decree orders VP to pay daily rental fees if it does not deliver possession of the Parcels to Valiant. The rental fees are based upon the value of the parcel and improvement. Section C(2)(aa) of the Decree orders:

Pursuant to the Valiant Mortgages, should POBD or its successors or assigns be in possession of or occupy any portion of the Idaho Club Property or improvements thereon at the time of the foreclosure sale, and should said occupant fail to deliver possession of said Parcel(s) . . . said occupant shall immediately become the tenant of the purchaser at such sale, which tenancy shall be a tenancy from day-to-day, terminable at the will of the landlord, at a rental per day based upon the value of the Parcel and improvement, such rental to be due daily to the purchaser.

*Id.* As VP was a party to the action in which this Decree was entered, VP is subject to this order and the Court is vested with jurisdiction and authority to enforce its requirements without the necessity of an unlawful detainer proceeding. *I.A.R.*, Rules 13(b)(10) and 13(b)(13).

Valiant sent letters to VP on December 9, December 22, and December 30, 2016 advising VP that it would incur rental fees of \$866.09 *per diem* until it vacated the Parcels and delivered

possession to Valiant. This daily rental fee is based upon the amount of post-judgment interest

that would have accrued on the Judgment amounts Valiant credit bid for the purchase of

the Parcels. Id., Exs. 5, 7, 8. Valiant credit bid \$3,120,000.00 for Parcel 1 and \$2,500,000.00 for

Parcel 2. These credit bids establish the fair market value of the Parcels. Valiant's rental rate

essentially equates to the post-judgment interest rate that would accrue against the amounts Valiant

credit bid if Valiant had borrowed these funds from a bank. This fee is a very reasonable amount.

Valiant, as the fee owner of the Parcels and pursuant to its Notice of Eviction,

further advised VP that the daily rental rates would increase to \$10,000.00 per diem unless

VP vacated the premises on or before February 3, 2017. VP did not object to the increased rental

amount or deliver possession of the Parcels to Valiant by the eviction deadline. As such, the Court

should enter judgment in favor of Valiant in the amount of unpaid rent through February 3, 2017

totaling \$76,215.92, plus \$10,000.00 per diem thereafter until VP vacates and delivers possession

of the Parcels to Valiant.

III.
CONCLUSION

Based upon the foregoing points and authorities, Valiant respectfully requests this Court to

enter a writ of ejection ejecting VP from the Parcels. Valiant further requests an award of damages

in the amount of \$76,215.92, plus \$10,000.00 per diem thereafter until VP vacates the premises.

**DATED** this 6<sup>th</sup> day of February 2017.

McCONNELL WAGNER SYKES & STACEY PLLC

BY:

Richard L. Stacey

Attorneys For Valiant Idaho, LLC

#### **CERTIFICATE OF SERVICE**

**I HEREBY CERTIFY** that on the 6<sup>th</sup> day of February 2017, a true and correct copy of the foregoing document was served by the method indicated below upon the following party(ies):

Gary A. Finney, Esq.	[ ✓] U.S. Mail
Finney Finney & Finney, P.A.	[ ] Hand Delivered
120 East Lake Street, Suite 317	[ ] Facsimile
Sandpoint, Idaho 83864	[ ] Overnight Mail
Telephone: 208.263.7712	[ ] Electronic Mail
Facsimile: 208.263.8211	constitution of the constitution of
Counsel For J.V., LLC	garyfinney@finneylaw.net
Susan P. Weeks, Esq.	[ ✓] U.S. Mail
James, Vernon & Weeks, PA	[ ] Hand Delivered
1626 Lincoln Way	[ ] Facsimile
Coeur d'Alene, Idaho 83814	[ ] Overnight Mail
Telephone: 208.667.0683	[ ] Electronic Mail
Facsimile: 208.664.1684	awalawa nat
Counsel For VP Incorporated/North Idaho Resorts	sweeks@jvwlaw.net

#### With two copies via United States Mail to:

Honorable Barbara A. Buchanan Judge of the First Judicial District Bonner County Courthouse 215 South First Avenue Sandpoint, Idaho 83864

Richard L. Stacey

17718-J AMILIE

Richard L. Stacey, ISB #6800 Jeff R. Sykes, ISB #5058 Chad M. Nicholson, ISB #7506 **McCONNELL WAGNER SYKES & STACEY** PLLC

827 East Park Boulevard, Suite 201

Boise, Idaho 83712

Telephone: 208.489.0100
Facsimile: 208.489.0110
stacey@mwsslawyers.com
sykes@mwsslawyers.com
nicholson@mwsslawyers.com

Attorneys For Valiant Idaho, LLC

# IN THE DISTRICT COURT OF THE FIRST JUDICIAL DISTRICT OF THE STATE OF IDAHO, IN AND FOR THE COUNTY OF BONNER

#### GENESIS GOLF BUILDERS, INC.,

formerly known as NATIONAL GOLF BUILDERS, INC., a Nevada corporation,

Plaintiff,

VS.

PEND OREILLE BONNER DEVELOPMENT, LLC,

a Nevada limited liability company; et al.,

Defendants.

AND RELATED COUNTER, CROSS AND THIRD PARTY ACTIONS PREVIOUSLY FILED HEREIN. Case No. CV-09-1810

DECLARATION OF RICHARD L. STACEY IN SUPPORT OF VALIANT IDAHO, LLC'S MOTION TO ENFORCE JUDGMENT UNDER I.A.R. 13(b)(10) AND 13(b)(13)

Honorable Barbara A. Buchanan

Hearing:

February 24, 2017 – 1:30 p.m. PST

DECLARATION OF RICHARD L. STACEY IN SUPPORT OF VALIANT IDAHO, LLC'S MOTION TO ENFORCE JUDGMENT UNDER I.A.R. 13(b)(10) AND 13(b)(13) | Page 1 I:\1547.201\PLD\Post-Trial\Enforce Judgment-Stacey Dec 170201.docx

ORIGINA 279

Pursuant to Rule 11.1 of the Idaho Rules of Civil Procedure and Idaho Code § 9-1406,

Richard L. Stacey declares as follows:

1. I am an attorney at law duly licensed to practice before this Court, and all Courts

in the State of Idaho. I am a member in the law firm of McConnell Wagner Sykes & Stacey PLLC,

attorneys for Valiant Idaho, LLC ("Valiant"). I make this Declaration in support of Valiant's

Motion To Enforce Judgment Under I.A.R. 13(b)(1) and 13(b)(13) filed concurrently and upon

my personal knowledge.

Attached hereto as Exhibit 1 is a true and correct copy of a Letter of Instruction to 2.

Sheriff on Writ of Execution instructing the Sheriff of Bonner County to execute and levy upon the

real property subject to the Valiant's mortgages.

3. Attached hereto as Exhibit 2 is a true and correct copy of the Writ of Execution

recorded October 12, 2016, as Instrument No. 896302, Records of Bonner County, Idaho.

4. Attached hereto as Exhibit 3 is a true and correct copy of the Notice of Levy Under

Writ of Execution recorded October 12, 2016, as Instrument No. 896303, Records of Bonner

County, Idaho.

Attached hereto as Exhibit 4 is a true and correct copy of the Bonner County 5.

Notice of Sheriff's Sale dated October 12, 2016.

Attached hereto as Exhibit 5 is a true and correct copy of my letter dated

December 9, 2016 to Susan P. Weeks as counsel for VP, Incorporated ("VP").

Attached hereto as Exhibit 6 is a true and correct copy of a letter dated 7.

December 19, 2016 from Ms. Weeks to me.

DECLARATION OF RICHARD L. STACEY IN SUPPORT OF VALIANT IDAHO, LLC'S MOTION TO ENFORCE JUDGMENT UNDER I.A.R. 13(b)(10) AND 13(b)(13) | Page 2

- 8. Attached hereto as Exhibit 7 is a true and correct copy of my letter dated December 22, 2016 to Ms. Weeks on behalf of VP.
- 9. Attached hereto as Exhibit 8 is a true and correct copy of Valiant's Notice of Eviction dated December 30, 2016 sent to Ms. Weeks on behalf of VP.
- 10. Attached hereto as Exhibit 9 is a true and correct copy of Mountain West Bank's Answer/Counterclaim/Third-Party Complaint filed January 11, 2017 in that certain action styled as VP, Incorporated v. Mountain West Bank, Bonner County Case No. CV-2016-01726.

I HEREBY CERTIFY AND DECLARE, under penalty of perjury pursuant to the laws of the State of Idaho, that the foregoing is true and correct.

**DATED** this 6<sup>th</sup> day of February 2017.

RICHARD L. STACEY

#### **CERTIFICATE OF SERVICE**

**I HEREBY CERTIFY** that on the 6<sup>th</sup> day of February 2017, a true and correct copy of the foregoing document was served by the method indicated below upon the following party(ies):

C A T' T	IT () HO M. '1	
Gary A. Finney, Esq.	[ ✓] U.S. Mail	
Finney Finney & Finney, P.A.	[ ] Hand Delivered	
120 East Lake Street, Suite 317	[ ] Facsimile	
Sandpoint, Idaho 83864	[ ] Overnight Mail	
Telephone: 208.263.7712	[ ] Electronic Mail	
Facsimile: 208.263.8211	garyfinney@finneylaw.net	
Counsel For J.V., LLC	garymmey@mmeyraw.net	
Susan P. Weeks, Esq.	[ ✓] U.S. Mail	
James, Vernon & Weeks, PA	[ ] Hand Delivered	
1626 Lincoln Way	[ ] Facsimile	
Coeur d'Alene, Idaho 83814	[ ] Overnight Mail	
Telephone: 208.667.0683	[ ] Electronic Mail	
Facsimile: 208.664.1684	sweeks@jvwlaw.net	
Counsel For VP Incorporated/North Idaho Resorts	Sweeks(w) vwiaw.net	

#### With two copies via United States Mail to:

Honorable Barbara A. Buchanan Judge of the First Judicial District Bonner County Courthouse 215 South First Avenue Sandpoint, Idaho 83864

Richard L. Stacey

### McCONNELL WAGNER SYKES & STACEY PLLC

ATTORNEYS AT LAW

RICK L. STACEY STACEY@MWSSLAWYERS.COM

October 11, 2016

#### **VIA ELECTRONIC MAIL and FEDERAL EXPRESS**

Ms. Sally Mitchell Civil Supervisor Sheriff's Office - Bonner County 4001 North Boyer Road Sandpoint, Idaho 83864 smitchell2@bonnercountyid.gov

Second Writ of Execution/Levy - Notice of Sheriff's Sale

Foreclosure of the Idaho Club Property Judgment Creditor: Valiant Idaho, LLC

Genesis Golf Builders v. Pend Oreille Bonner Development, LLC, et al.

Bonner County Case No. CV09-1810

Our File No. 10482.2

Dear Ms. Mitchell:

This letter shall serve as Valiant Idaho, LLC's ("Valiant") instructions to the Sheriff of Bonner County for execution and levy upon that certain real property located in the County of Bonner, State of Idaho, commonly known as The Idaho Club ("Idaho Club Property"). To that end, enclosed are the following:

The original Writ of Execution ("Writ"), to which are attached the Judgment (Exhibit 1), the Decree of Foreclosure (Exhibit 2), and the Judgment Re: Costs and Attorneys' Fees (Exhibit 3) ("Fees Judgment"). Both the Judgment and Decree of Foreclosure were entered by the Court on July 20, 2016 and recorded July 22, 2016, as Instrument Nos. 892188 and 892187, respectively, Records of Bonner County, Idaho. The Fees Judgment was entered August 22, 2016 and is the process of being recorded. The Judgment and Decree of Foreclosure order and adjudge Valiant's secured priority positions against the Idaho Club Property and award damages in the principal sum of \$21,485,212.26, plus post-judgment interest through the date of sale;



Ms. Sally Mitchell
October 11, 2016
Page 2

the Fees Judgment awards Valiant its costs and attorneys' fees against Pend Oreille Bonner Development, LLC, in the amount of \$731,275.48, plus post-judgment interest, and further provides that the award shall be incorporated into the Judgment as part of Valiant's first priority position. In addition, the Decree of Foreclosure states with specificity the manner in which the foreclosure sale is to be conducted and the order in which each Parcel identified therein shall be sold;

- 2. A <u>Notice of Sheriff's Sale</u> ("Notice of Sale") attaching as <u>Exhibit A</u> the legal descriptions of the Parcels subject to foreclosure and as <u>Exhibit B</u> the tax parcel identification numbers for said Parcels;
- 3. A Notice of Levy Under Writ of Execution ("Notice of Levy") attaching as Exhibit A the legal descriptions of the Parcels subject to levy;
- 4. Our checks in the amount of \$586.00 and \$76.00 payable to the Bonner County Recorder to cover the costs of recording the Writ (193 pp.) and Notice of Levy (23 pp.);
- 5. Our check in the amount of \$12,500.00 payable to the Bonner County Sheriff, which represents a "rounded-up estimate" of the initial costs incurred by the Sheriff for service, return, posting and publication, broken down as follows:

f.	Publication estimate = Total:	11,000.00 12,436.10
e.	<u>Copies for mailing: Writ-193 pp. +</u> Levy- 23 pp. + Notice-31 pp. = 247 247 pp. @ 10¢ x 32 =	\$ 790.40
d.	Certified mailings (32 x \$16.00) =	\$ 512.00
c.	Copies for posting: Notice-31 pp. 7 postings x 31 = 217 pp. @ $10 = 217$	\$ 21.70
b.	Posting (\$6.00 x 7) =	\$ 42.00
a.	Per 07.27.16 email – Writ - \$25.00; Levy - \$10.00; Return - \$25.00; Notice - \$10.00 =	\$ 70.00

6. A usb drive containing a Word version of the Notice of Sale (including Exs. A and B), Notice of Levy and the mailing list (set forth below).

In accordance with Idaho Code § 11-302, please post the Notice of Sheriff's Sale specifying the time and place of sale in three (3) public places in the precinct where the Idaho Club Property is located and where the Idaho Club Property is to be sold. The Notice of Sheriff's Sale must be posted for twenty (20) days prior to the date and time of sale. Additionally, please publish a copy of the Notice of Sheriff's Sale once a week for the same twenty (20) day period in a newspaper published in Bonner County.

Please expedite the posting and publishing of the aforementioned notices in order to ensure the sale of the Idaho Club Property will commence on November 7, 2016 as scheduled. Should anything occur that could potentially cause a delay, please advise immediately.

In addition to publishing and posting, Valiant hereby requests the Sheriff to provide, *via* United States Certified Mail, Return Receipt Requested, one full set of the Writ of Execution, Notice of Levy Under Writ of Execution and Sheriff's Notice of Sale to each of the following parties who may have an interest in the Idaho Club Property:

ACI Northwest, Inc. c/o John A. Finney, Esq. Finney Finney & Finney, P.A. 120 East Lake Street, Suite 317 Sandpoint, Idaho 83864

Bar K, Inc. c/o Mr. Kelly William Ng 3901 Klein Boulevard [Lompoc USP] Lompoc, California 93436

Bar K, Inc. c/o Mr. Kelly William Ng 201 Lafayette Circle, 2<sup>nd</sup> Floor Lafayette, California 94549

> C. E. Kramer Crane & Contracting, Inc. c/o Mr. Darrell Kerby, Registered Agent 306 South Main Bonners Ferry, Idaho 83805

First American Title Company c/o Phil E. DeAngeli, Esq. DeAngeli Law, PLLC 355 West Myrtle Street, Suite 100 [83702] Post Office Box 6846 Boise, Idaho 83707

Genesis Golf Builders, Inc. c/o Smith & Ginapp LLC, Registered Agent 5443 South Durango Drive Las Vegas, Nevada 89113

> Ms. Christine Grant 10797 East Quartz Rock Road Scottsdale, Arizona 85255

Ms. Christine Grant 8924 East Pinnacle Peak Road, Suite 5 Scottsdale, Arizona 85225

Mr. Frederick J. Grant 10797 East Quartz Rock Road Scottsdale, Arizona 85255

Mr. Frederick J. Grant 8924 East Pinnacle Peak Road, Suite 5 Scottsdale, Arizona 85225

HLT Real Estate, LLC
c/o Bruce A. Anderson, Esq.
Elsaesser Jarzabek Anderson Elliott & MacDonald, Chtd.
320 East Neider Avenue, Suite 102
Coeur d'Alene, Idaho 83815

(The) Idaho Club Homeowners Association, Inc. c/o D. Toby McLaughlin, Esq. Berg & McLaughlin Chtd 414 Church Street, Suite 203 Sandpoint, Idaho 83864

> Independent Mortgage Ltd. Co. c/o Casey S. Krivor, Registered Agent 313 North Second Avenue Sandpoint, Idaho 83864

Mr. Dan S. Jacobson c/o Bruce A. Anderson, Esq. Elsaesser Jarzabek Anderson Elliott & MacDonald, Chtd. 320 East Neider Avenue, Suite 102 Coeur d'Alene, Idaho 83815

> JV, L.L.C. c/o Gary A. Finney, Esq. Finney Finney & Finney, P.A. 120 East Lake Street, Suite 317 Sandpoint, Idaho 83864

Ms. Amy Korengut 67 Culberson Road Basking Ridge, New Jersey 07920

Mr. Steven Lazar
c/o Bruce A. Anderson, Esq.
Elsaesser Jarzabek Anderson Elliott & MacDonald, Chtd.
320 East Neider Avenue, Suite 102
Coeur d'Alene, Idaho 83815

Montaheno Investments, LLC c/o Ms. Sherry Wagner, Registered Agent 59 Damonte Ranch Parkway, #B353 Reno, Nevada 89521

Mountain West Bank, a Division of Glacier Bank c/o J. D. Hallin, Esq.
Lukins & Annis, P.S.
601 East Front Avenue, Suite 502
Coeur d'Alene, Idaho 83814

Netta Source LLC c/o Mr. Paul Buie, Registered Agent 2070 East State Highway CC Fair Grove, Missouri 65648

North Idaho Resorts, LLC c/o Susan P. Weeks, Esq. James, Vernon & Weeks, PA 1626 Lincoln Way Coeur d'Alene, Idaho 83814

Panhandle Management Incorporated c/o D. Toby McLaughlin, Esq. Berg & McLaughlin Chtd 414 Church Street, Suite 203 Sandpoint, Idaho 83864

> Pend Oreille Bonner Development, LLC c/o C T Corporation System, Registered Agent 921 South Orchard Street, Suite G Boise, Idaho 83705

Pend Oreille Bonner Development Holdings, Inc. c/o C T Corporation System, Registered Agent 921 South Orchard Street, Suite G Boise, Idaho 83705

> R. C. Worst & Company, Inc. c/o Charles M. Dodson, Esq. Law Office of Charles M. Dodson 1424 Sherman, Suite 300 Coeur d'Alene, Idaho 83814

Mr. Charles Reeves 59 Damonte Ranch Parkway, #B353 Reno, Nevada 89521

Ms. Ann B. Reeves 59 Damonte Ranch Parkway, #B353 Reno, Nevada 89521

Russ Capital Group, LLC c/o Ms. Catherine P. Egan, Registered Agent 13711 Camino del Sol, No. 4 Sun City West, Arizona 85375

Sage Holdings LLC c/o Bruce A. Anderson, Esq. Elsaesser Jarzabek Anderson Elliott & MacDonald, Chtd. 320 East Neider Avenue, Suite 102 Coeur d'Alene, Idaho 83815

> Timberline Investments LLC c/o Robert E. Myers, Registered Agent 418 Ravenwood Lane Sandpoint, Idaho 83864

T-O Engineers, Inc. c/o Mr. William H. Russell, Registered Agent 9777 Chinden Boulevard, Building No. 1 Boise, Idaho 83714

> VP, Incorporated c/o Susan P. Weeks, Esq. James, Vernon & Weeks, PA 1626 Lincoln Way Coeur d'Alene, Idaho 83814

Please contact me to discuss any questions or concerns which may arise during your processing of the enclosures and preparations for the foreclosure sale.

Very truly yours,

Rick L. Stacey

RLS/pal Enclosures

c: William Haberman, Esq. (v.email)

Brian J. Kramer, Esq. (v.email)

1:\1547.201\PLD\Post-Triai\Foreclosure-Letter of Inst 2nd 161010.doc

### OC115 S018 PM12:19

Richard L. Stacey, ISB #6800 Jeff R. Sykes, ISB #5058 Chad M. Nicholson, ISB #7506 McCONNELL WAGNER SYKES & STACEY PLLC

827 East Park Boulevard, Suite 201

Boise, Idaho 83712

Telephone: 208.489.0100 Facsimile: 208.489.0110 stacey@mwsslawyers.com sykes@mwsslawyers.com nicholson@mwsslawyers.com

Instrument # 896302
BONNER COUNTY, SANDPOINT, IDAHO
10-12-2016 02:13:02 PM No. of Pages: 193
Recorded for: BCSO/MCCONNELL WAGNER SYKES
MICHAEL W ROSEDALE
EX-Officio Recorder Deputy
Index to: WRIT OF EXECUTION

Attorneys For Valiant Idaho, LLC

# IN THE DISTRICT COURT OF THE FIRST JUDICIAL DISTRICT OF THE STATE OF IDAHO, IN AND FOR THE COUNTY OF BONNER

GENESIS GOLF BUILDERS, INC.,

formerly known as NATIONAL GOLF BUILDERS, INC., a Nevada corporation,

Plaintiff.

vs.

PEND OREILLE BONNER DEVELOPMENT, LLC,

a Nevada limited liability company; et al.,


Defendants.

AND RELATED COUNTER, CROSS AND THIRD PARTY ACTIONS PREVIOUSLY FILED HEREIN. Case No. CV-09-1810

WRIT OF EXECUTION

Honorable Barbara A. Buchanan

WRIT OF EXECUTION - Page 1 [:\1547.201\PLD\Post-Trial\Foreclosure-Writ 2 160920.docx



TO: THE SHERIFF OF BONNER COUNTY, STATE OF IDAHO

WHEREAS, on July 20, 2016, Valiant Idaho, LLC ("Valiant") recovered a Judgment

("Judgment") and a Decree of Foreclosure ("Decree") in the First Judicial District of the

State of Idaho, in and for the County of Bonner. True and correct copies of the Judgment and

Decree are attached hereto as Exhibit 1 and Exhibit 2, respectively, and incorporated by reference

as if fully set forth herein.

WHEREAS, the Judgment and Decree order and adjudge that Valiant has been awarded

damages against Pend Oreille Bonner Development, LLC ("POBD") in the total amount of

\$21,485,212.26, including prejudgment interest accrued thereon thru July 20, 2016.

WHEREAS, on August 22, 2016, Valiant Idaho, LLC ("Valiant") recovered a Judgment

Re: Costs and Attorneys' Fees ("Fees Judgment") in the First Judicial District of the State of Idaho,

in and for the County of Bonner. A true and correct copy of the Fees Judgment is attached hereto

as Exhibit 3 and incorporated by reference as if fully set forth herein.

WHEREAS, the Fees Judgment orders and adjudges that Valiant has been awarded costs

and attorneys' fees against POBD in the total amount of \$731,275.48.

WHEREAS, taken together, the Judgment and Fees Judgment (collectively,

"Judgments"), total \$22,216,487.74.

WHEREAS, the Judgment, Decree and Fees Judgment further order and adjudge that

Valiant's Judgments in the amount of \$22,216,487.74 are secured against that certain real property

located in the City of Sandpoint, County of Bonner, State of Idaho, and more particularly described

in Exhibits A, B and C attached to the Judgment (hereinafter, "Idaho Club Property"). The priority

of Valiant's interests in and to the Idaho Club Property are set forth in the Judgment and Decree.

WRIT OF EXECUTION - Page 2

WHEREAS, Valiant is entitled to post-judgment interest accruing on the Judgments, as follows:

Instrument	Principal/ Interest	Per Diem	TOTAL
Judgment as of 07.20.16	\$ 21,485,212.26		
Post-Judgment interest [5.625%] through 10.05.16	\$ 254,953.16	[\$3,311.08 per diem]	
Judgment Subtotal			\$ 21,740,165.42
Fees Judgment as of 08.22.16	\$ 731,275.48	and the second s	
Post-Judgment interest [5.625%] through 10.05.16	\$ 4,958.80	[\$ 112.70 per diem]	
Fees Judgment Subtotal			\$ 740,178.78
TOTAL OF JUDGMENTS	manana - 1600-ya aya aya aya aya aya aya aya aya aya	\$ 3,423.78	\$ 22,480,344.20
Amount received since entry of Judgment			\$0.00
TOTAL AMOUNT OWING ON JUDGMENTS AS OF OCTOBER 5, 2016 PER DIEM THEREAFTER		\$ 3,423.78	\$ <u>22,480,344.20</u>

WHEREAS, the Judgment and Decree order the Sheriff of Bonner County to sell the Idaho Club Property in the order and manner set forth in the Decree to satisfy Valiant's damage award plus any post-judgment interest accrued thereon thru the date of the sale.

////

////

////

1111

NOW, THEREFORE, you, the Sheriff of Bonner County, are hereby required to satisfy said Judgments, plus post-judgment interest and costs of the sale, by selling the Idaho Club Property at public auction. The Idaho Club Property shall be sold in the manner and sequential order as required and set forth in the Decree. If the proceeds of such sale are insufficient to satisfy the Judgments, then you are to make return of this Writ of Execution ("Writ") within sixty (60) days after receipt of this Writ with what you have done endorsed thereon.

ATTEST my hand and the seal of said Court this 5th day of October 2016.

MICHAEL W. ROSEDALE

CLERK OF THE COURT - BONNER COUNT

By:

Deputy Court Clerk

STATE OF IDAHO
County of Bonner

FILED O'CLOCK M
CLERK, DISTRICT COURT
Deputy

Richard L. Stacey, ISB #6800 Jeff R. Sykes, ISB #5058 Chad M. Nicholson, ISB #7506 McCONNELL WAGNER SYKES & STACEY PLLC

827 East Park Boulevard, Suite 201

Boise, Idaho 83712

Telephone: 208.489.0100
Facsimile: 208.489.0110
stacey@mwsslawyers.com
sykes@mwsslawyers.com
nicholson@mwsslawyers.com

Instrument # 892188

BONNER COUNTY, SANDPOINT, IDAHO
7-22-2016 01:48:48 PM No. of Pages: 90
Recorded for : MCCONNELL WAGNER SYKES
MICHAEL W ROSEDALE 766: 277.00

Ex-Officio Recorder Deputy

Attorneys For Valiant Idaho, LLC

# IN THE DISTRICT COURT OF THE FIRST JUDICIAL DISTRICT OF THE STATE OF IDAHO, IN AND FOR THE COUNTY OF BONNER

GENESIS GOLF BUILDERS, INC., formerly known as NATIONAL GOLF BUILDERS, INC., a Nevada corporation,

Plaintiff,

VS.

PEND OREILLE BONNER DEVELOPMENT, LLC,

a Nevada limited liability company; et al.,

Defendants.

AND RELATED COUNTER, CROSS AND THIRD PARTY ACTIONS PREVIOUSLY FILED HEREIN. Case No. CV-09-1810

JUDGMENT

Honorable Barbara A. Buchanan

ORIGINAL

**EXHIBIT 1** 

JUDGMENT - Page 1
[:\1547,201\PLD\Post-Trial\Judgment 160713.doex

JUDGMENT IS ENTERED AS FOLLOWS:

1. Valiant Idaho, LLC ("Valiant") has and does recover this Judgment.

2. With respect to Valiant's cause of action against Pend Oreille Bonner

Development, LLC ("POBD") for POBD's breach of its loan agreement with R.E. Loans, LLC,

Valiant is awarded damages in the total amount of \$3,517,528.06. This damage amount is

comprised of: (a) the unpaid principal loan amount of \$278,147.65 and the property taxes paid by

Valiant in the amount of \$1,665,855.12, plus prejudgment interest and late fees on these amounts

totaling \$1,257,509.92 through July 20, 2016; (b) losses incurred by Valiant to operate and maintain

the property in the amount of \$226,582.98; and (c) costs Valiant incurred to remediate a diesel leak

in the amount of \$89,432.39. Prejudgment interest will continue to accrue on the unpaid principal

loan amount and property taxes Valiant paid at a rate of \$1,417.94 per diem until final judgment

is entered. The damages and prejudgment interest awarded to Valiant pursuant to this cause of

action are secured by a mortgage recorded on March 15, 2007 as Instrument Nos. 724829

and 724834, Records of Bonner County, Idaho ("RE Loans Mortgage").

3. The RE Loans Mortgage is recorded against real property located in the

County of Bonner, State of Idaho, and more particularly described and depicted on Exhibit A

attached hereto and includes any and all property and property rights appurtenant to, located on

or under, and existing in conjunction with said real property as set forth in the RE Loans Mortgage

("RE Property").

4. The RE Loans Mortgage is a first priority mortgage which is superior in right, title

and interest to any interest claimed by another person or entity with respect to the RE Property.

JUDGMENT - Page 2

5. With respect to Valiant's cause of action against POBD for POBD's breach of its

loan agreement with Pensco Trust Co. ("Pensco"), Valiant is awarded damages in the total principal

amount of \$10,102,599.13. This damage amount is comprised of: (a) the unpaid principal loan

amount of \$2,700,000.00; and (b) prejudgment interest and late fees totaling \$7,402,599.13 through

July 20, 2016. Prejudgment interest will continue to accrue on the unpaid principal loan amount at a

rate of \$4,197.74 per diem until final judgment is entered. The damages and prejudgment interest

awarded to Valiant pursuant to this cause of action are secured by a mortgage recorded on

August 6, 2008 as Instrument Nos. 756394, 756395 and 756396, Records of Bonner County, Idaho

("Pensco Mortgage").

6. The Pensco Mortgage is recorded against real property located in the

County of Bonner, State of Idaho, and more particularly described and depicted on Exhibit B

attached hereto and includes any and all property and property rights appurtenant to, located on

or under, and existing in conjunction with said real property as set forth in the Pensco Mortgage

("Pensco Property").

7. The Pensco Mortgage is a first priority mortgage which is superior in right, title and

interest to any interest claimed by another person or entity with respect to Parcels 29-31, 34, 35

and 66 of the Pensco Property.

8. The Pensco Mortgage is a second priority mortgage, second only to that first priority

interest of Valiant pursuant to the RE Loans Mortgage, which is superior in right, title and interest to

any other interest claimed by another person or entity with respect to the remainder of the

Pensco Property.

JUDGMENT - Page 3
I:\1547.201\PLD\Post-Trial\Uudgment 160713.docx

9. With respect to Valiant's cause of action against POBD for POBD's breach of

its Ioan agreement with Mortgage Fund '08 LLC ("MF08"), Valiant is awarded damages in the total

principal amount of \$7,865,085.07. This damage amount is comprised of: (a) the unpaid principal

loan amount of \$2,000,500.00; and (b) prejudgment interest and late fees totaling \$5,864,585.07

through July 20, 2016. Prejudgment interest will continue to accrue on the unpaid principal loan

amount at a rate of \$3,244.28 per diem until final judgment is entered. The damages and

prejudgment interest awarded to Valiant pursuant to this cause of action are secured by a mortgage

recorded on August 6, 2008 as Instrument Nos. 756397, 756398 and 756399, Records of

Bonner County, Idaho ("MF08 Mortgage").

10. The MF08 Mortgage is recorded against real property located in the

County of Bonner, State of Idaho, and more particularly described and depicted on Exhibit C

attached hereto and includes any and all property and property rights appurtenant to, located on

or under, and existing in conjunction with said real property as set forth in the MF08 Mortgage

("MF08 Property").

11. The MF08 Mortgage is a first priority mortgage which is superior in right, title and

interest to any interest claimed by another person or entity with respect to Parcels 33, and 37-40 of

the MF08 Property.

12. The MF08 Mortgage is a second priority mortgage, second only to that first priority

interest of Valiant pursuant to the RE Loans Mortgage, which is superior in right, title and interest to

any other interest claimed by another person or entity with respect to Parcel 32 of the

MF08 Property.

JUDGMENT - Page 4

I:\1547,201\PLD\Post-Trial\Uudgment 160713.docx

13. The MF08 Mortgage is a second priority mortgage, second only to that first priority

interest of Valiant pursuant to the Pensco Mortgage, which is superior in right, title and interest to

any other interest claimed by another person or entity with respect to Parcels 29-31, 34, 35 and 66 of

the MF08 Property.

14. The MF08 Mortgage is a third priority mortgage, third only to that first priority

interest of Valiant pursuant to the RE Loans Mortgage and that second priority interest of Valiant

pursuant to the Pensco Mortgage, which is superior in right, title and interest to any other interest

claimed by another person or entity with respect to the remainder of the MF08 Property.

15. With respect to Valiant's causes of action to judicially foreclose the RE Loans

Mortgage, the Pensco Mortgage and the MF08 Mortgage, Valiant is awarded a decree of foreclosure

that shall be separately entered by this Court, such that the real property subject to said Mortgages

shall be sold by the Sheriff of Bonner County, Idaho, by levy and execution according to the law and

practice of this Court, subject to the statutory right to redeem the real property in accordance with the

laws of the State of Idaho.

16. JV, L.L.C. ("JV") is awarded a judgment against POBD in the amount of

\$2,980,475.87, with prejudgment interest accruing at a rate of \$485.408 per diem from May 27, 2016

until entry of judgment. The damages and prejudgment interest awarded to JV are secured by a

mortgage recorded on October 24, 1995 as Instrument No. 474746 records of Bonner County, Idaho

("JV Mortgage"). However, JV's right, title and interest in and to the RE Property,

the Pensco Property and the MF08 Property is inferior to the right, title and interest Valiant possesses

in and to said Properties pursuant to the RE Loans Mortgage, Pensco Mortgage and MF08 Mortgage.

JUDGMENT - Page 5 1:\1547,201\PLD\Post-TrialUudgment 160713.docx

17. The JV Mortgage is recorded against real property located in the County of Bonner, State of Idaho, and more particularly described and depicted on Exhibit D attached hereto

("JV Property").

18. The JV Mortgage is a first priority mortgage, superior in right, title and interest to any

interest claimed by another person or entity, with respect to Parcel 121 of the JV Property.

19. The JV Mortgage is a second priority mortgage, second only to Valiant's first priority

position pursuant to the RE Loans Mortgage, with respect to Parcels 1, 59, 62, 67, 91, 112, 113

and Tract 6 of Parcel 163.

20. The JV Mortgage is a third priority mortgage, third only to Valiant's first priority

position pursuant to the Pensco Mortgage and Valiant's second priority position pursuant to the

MF08 Mortgage, with respect to Parcel 66.

21. The JV Mortgage is a fourth priority mortgage, fourth only to Valiant's first priority

position pursuant to the RE Loans Mortgage, Valiant's second priority position pursuant to the

Pensco Mortgage and Valiant's third priority position pursuant to the MF08 Mortgage, with respect

to Parcels 2, 41-58, 60, 61, 63-65, 68-90, 92-111, 114-120, 122-158, Tracts 10-12 of Parcel 159, and

Tracts 5-11 of Parcel 177.

22. JV does not have any interest in and to any portion of the remainder of the

RE Property, the Pensco Property and the MF08 Property.

23. JV is awarded a decree of foreclosure that shall be separately entered by this Court,

such that Parcel 121 shall be sold by the Sheriff of Bonner County, Idaho, by levy and execution

according to the law and practice of this Court, subject to the statutory right to redeem the

real property in accordance with the laws of the State of Idaho.

JUDGMENT - Page 6
I:\\1547.201\PLD\Post-Trial\Uudgment 160713.docx

24. With respect to each and every parcel of the RE Property, Pensco Property,

MF08 Property and JV Property (except for Parcel 121), any interest held by North Idaho

Resorts, LLC, VP, Incorporated, JV and every other party to this case is junior and subject to the

interests of Valiant by virtue of the RE Loans Mortgage, the Pensco Mortgage and the

MF08 Mortgage, and/or the interests of said parties have been released of record; and any party and

all persons claiming under said party are and shall be forever barred and foreclosed of all right, title,

interest and equity of redemption to the real property, except the right of redemption as provided by

the statutes of the State of Idaho.

25. With respect to Parcel 121 of the JV Property, any interest held by North Idaho

Resorts, LLC, VP, Incorporated, Valiant and every other party to this case is junior and subject to the

interests of JV by virtue of the JV Mortgage and/or the interests of said parties have been released

of record; and any party and all persons claiming under said party are and shall be forever barred and

foreclosed of all right, title, interest and equity of redemption to the real property, except the right of

redemption as provided by the statutes of the State of Idaho.

DATED this 20th day of July 2016.

Honorable Barbara A. Buchanan Judge of the First Judicial District

JUDGMENT - Page 7
I:\1547.20 (\PLD\Post-Trial\Uudgment 160713.docx

CERTIFICATE OF SERVICE

JULD

I HEREBY CERTIFY that on the 20th day of July 2016, a true and correct copy of the foregoing document was served by the method indicated below upon the following party(ies):

Gary A. Finney, Esq. Finney Finney & Finney, P.A. 120 East Lake Street, Suite 317 Sandpoint, Idaho 83864 Telephone: 208.263.7712 Facsimile: 208.263.8211 Counsel For J.V., LLC	[ ✓] U.S. Mail [ ] Hand Delivered [ ] Facsimile [ ] Overnight Mail [ ] Electronic Mail garyfinney@finneylaw.net
Richard L. Stacey, Esq.  Jeff R. Sykes, Esq.  McConnell Wagner Sykes & Stacey PLLC 827 East Park Boulevard, Suite 201 Boise, Idaho 83712 Telephone: 208.489.0100 Facsimile: 208.489.0110 Counsel For Valiant Idaho, LLC	U.S. Mail Hand Delivered Facsimile Overnight Mail Electronic Mail stacey@mwsslawyers.com sykes@mwsslawyers.com
Susan P. Weeks, Esq. James, Vernon & Weeks, PA 1626 Lincoln Way Coeur d'Alene, Idaho 83814 Telephone: 208.667.0683 Facsimile: 208.664.1684 Counsel For VP Incorporated/North Idaho Resorts	[ ✓] U.S. Mail [ ] Hand Delivered [ ] Facsimile [ ] Overnight Mail [ ] Electronic Mail sweeks@jvwlaw.net

## **EXHIBIT A TO JUDGMENT**

# PROPERTY SECURED BY THE RE LOANS MORTGAGE

#### Parcel 1

Lot 2, Block 17 of REPLAT OF GOLDEN TEE ESTATES AND GOLDEN TEE ESTATES 1<sup>ST</sup> ADDITION AND UNPLATTED LAND, according to the plat thereof, recorded in Book 8 of Plats, page 77, records of Bonner County, Idaho.

#### Parcel 2

#### Tract 1

Lot 10, Block 2 of GOLDEN TEE ESTATES 2nd ADDITION, according to the plat thereof, recorded in Book 8 of Plats, page 79, records of Bonner County, Idaho.

#### Tract 2

Lot 1, Block 1 of GOLDEN TEE ESTATES 3rd ADDITION, according to the plat thereof, recorded in Book 8 of Plats, page 78, records of Bonner County, Idaho.

#### Tract 3

Lot 7, Block 5 of GOLDEN TEE ESTATES 4TH ADDITION, according to the plat thereof, recorded in Book 8 of Plats, page 80, records of Bonner County, Idaho.

## Parcel 5

#### Tract 1

A tract of land in the East half of the Northeast quarter of the Southwest quarter and the Northwest quarter of the Southeast quarter of Section 36, Township 58 North, Range 1 West of the Boise Meridian, Bonner County, Idaho, more particularly described as follows:

Beginning at the Southeast corner of the East half of the Northeast quarter of the Southwest quarter of said Section 36;

Thence along the South line of the East half of the Northeast quarter of the Southwest quarter, North 89° 36' 27" West, 661.51 feet (record = North 89° 37' 10" West, 661.57 feet to the Southwest corner of the East half of the Northeast quarter of the Southwest quarter;

Thence along the West line of the East half of the Northeast quarter of the Southwest quarter, North 00° 10' 22" East 856.45 feet (record = North 00° 09' 25" East, 856.45 feet); Thence North 89° 10' 53" East, 30.21 feet (record = East, 29.58 feet) to the Westerly right of way of Berry Drive (shown as Olympic Drive on the Second Addition Plat to Hidden Lakes);

Thence Southeasterly along said right of way the following six (6) courses:

- 1. On a non-tangential curve to the left (radial bearing = North 87° 39' 13" East) having a central angle of 36° 44' 06" and a radius of 131.00 feet for an arc distance of 83.99 feet (record = 84.54 feet) (chord = South 20° 42' 50" East, 82.56 feet record = South 20° 37' 27" East, 83.08 feet);
- 2. Thence South 39° 04' 53" East, 419.67 feet (record = South 39° 06' 45" East, 419.68 feet;
- 3. Thence on a curve to the left having a central angle of 11° 42' 45" and a radius of 530.00 feet for an arc distance of 108.34 feet (chord = South 44° 56' 16" East, 108.15 feet record = South 44° 58' 08" East, 108.16 feet);
- 4. Thence South 50° 47' 39" East, 69.68 feet (record = South 50° 49' 31" East, 69.68 feet);

- 5. Thence on a curve to the right having a central angle of 23° 42′ 51" and a radius of 970.00 feet, for an arc distance of 401.47 feet (chord = South 38° 56′ 14" East, 398.61 feet record = South 38° 58′ 05" East 398.61 feet);
- 6. Thence South 27° 04' 48" East, 31.65 feet to the South line of the Northwest quarter of the Southeast quarter (record = South 27° 06' 40" East, 30.77 feet);

Thence leaving said right of way North 89° 36' 03" West, 60.37 feet (record = North 89° 37' 09" West, 59.55 feet) to the point of beginning.

#### Tract 2

That part of the Southeast quarter of the Northeast quarter lying North and West of Fairway View Drive of Section 36, Township 58 North, Range 1 West of the Boise Meridian, Bonner County, Idaho.

#### Tract 3

A tract of land located in a portion of the Southwest quarter of the Southeast quarter of Section 36, Township 58 North, Range 1 West, Boise Meridian, Bonner County, Idaho, more particularly described as follows:

Beginning at the Northwest corner of said Southwest quarter of the Southeast quarter of Section 36; Thence South 89° 36' 03" East 60.37 feet (record = South 89° 37' 09" East,

59.55 feet) to the Westerly right of way of Berry Drive (shown as Olympic Drive on the Plat of the Second Addition to Hidden Lakes); thence along said right of way for the following four (4) courses;

- 1. South 27° 04' 48" East, 299.95 feet (record = South 27° 06' 40" east, 300.83 feet);
- 2. North 62° 55' 12" East, 60.00 feet (record = North 62° 53' 20" East, 60.00 feet);
- 3. North 27° 04' 48" West, 125.34 feet (record = North 27° 06' 40" West, 125.34 feet);
- 4. Thence on a curve to the right having a central angle of 79° 01'27" and a radius of 25.00 feet, for an arc distance of 34.48 feet (chord = North 12° 25' 55" East, 31.81 feet record = North 12° 24' 03" East, 31.81 feet) to a point on the Southerly right of way of Fairway View Drive, as shown on the Plat of First Addition to Hidden Lakes; Thence along said right of way for the following eight (8) courses:
- 1. North 51° 56' 39" East, 74.67 feet (record = North 51° 54' 47" East, 74.67 feet);
- 2. Thence on a curve to the right having a central angle of 99° 26' 33" and a radius of 70.00 feet, for an arc distance of 121.49 feet (chord = South 78° 20' 05" East, 106.81 feet record = South 78° 21' 57" East, 106.81 feet);
- 3. Thence South 28° 36' 48" East, 154.03 feet (record = South 28° 38' 40" East, 154.03 feet);
- 4. Thence on a curve to the right having a central angle of 55° 41' 27" and a radius of 90.00 feet for an arc distance of 87.48 feet (chord = South 00° 46' 05" East, 84.08 feet record = South 00° 47' 56" East, 84.08 feet);
- 5. Thence South 27° 04' 39" West, 170.14 feet;
- 6. Thence on a curve to the right having a central angle of 71° 37' 11" and a radius of 60.0 feet, for an arc distance of 75.00 feet (chord = South 08° 43' 57" East, 70.21 feet);
- 7. Thence South 44° 32′ 32″ East, 50.94 feet;
- 8. Thence on a curve to the right having a central angle of 69° 10′ 16″ and a radius of 25.00 feet, for an arc distance of 30.18 feet (chord = South 09° 57′ 24″ East, 28.38 feet record = South 11° 23′ 51″ East, 30.18 feet) to a point on the West right of way of Lower Pack River Road;

Thence Southerly along said right of way for the following four (4) courses:

- 1. on a non-tangential curve to the right having a central angle of 04° 15′ 19" and a radius of 1180.00 feet for an arc distance of 87.69 feet (chord = South 22° 30′ 38" West, 87.67 feet);
- 2. Thence South 20° 22' 44" West, 114.57 feet;
- 3. Thence on a curve to the left having a central angle of 22° 29. 50" and a radius of 502.65 feet, for an arc distance of 197.36 feet (chord = South 09° 07' 49" West, 196.10 feet);
- 4. Thence South 02° 07' 06" East, 157.81 feet to the Northerly right of way of State Highway No. 200; Thence along the highway right of way, South 77° 42' 28" West, 72.14 feet (record = South 78° 15' 06" West, 71.11 feet);

Thence continuing along the Highway right of way, South 69° 44' 57" West, 262.22 feet (record = South 69° 43' 16" West, 261.65 feet) to the West line of the Southwest quarter of the Southeast quarter of said Section 36; Thence along the West line of the Southwest quarter of the Southeast quarter, North 00° 08' 19" East, 1223.36 feet (record = North 00° 07' 13" East, 1223.17 feet) to the point of beginning.

#### Tract 4

A tract of land located in Section 36, Township 58 North, Range 1 West of the Boise Meridian, Bonner County, Idaho, more particularly described as follows:

That portion of said Section 36 lying East of Pack River Road, a county road, Idaho, North of State Highway No. 200, East of Hidden Lakes Subdivision as recorded in Book 4 of Plats, page 64, records of Bonner County, Idaho, West and South of Replat of Blocks 15 and 16 of the Replat of Golden Tee Estates and Golden Tee Estates 1st Addition and unplatted land, according to the plat thereof, recorded in Book 9 of Plats, page 5, records of Bonner County, Idaho, Southwest of Golden Tee Estates 8th Addition, recorded in Book 9 of Plats, page 7, records of Bonner County, and West of the land described as a tract of land in the Southeast Quarter of the Southeast quarter (SE1/4 SE1/4) of Section 36, Township 58 North, Range 1 West of the Boise Meridian, Bonner County, Idaho, more particularly described as follows:

Commencing at a point on the East line of said Section 36, which is N 00° 08' 06" E, 563.94 feet from the Southeast corner of the Section; thence, perpendicular to the East line of the Section, N 89° 51' 54" W, 1103.43 feet to the Southwest corner of Instrument Number 457973 on the Northerly right of way of Highway 200 and the True Point of Beginning; thence, along the Western boundary of Instrument No. 457973, N 01° 25' 02" E, 99.41 feet, to a 5/8 inch rebar and plastic cap stamped PLS 3628; thence S 32° 20' 51" W, 132.00 feet, to a 5/8 inch rebar and plastic cap stamped PLS 3628 on the Northerly right of way of Highway 200; thence, along said right of way, N 79° 54' 11" E, 69.24 feet, to the True Point of Beginning.

#### Parcel 8

Lot 2, Block 3 in GOLDEN TEE ESTATES PLANNED UNIT DEVELOPMENT (PHASE ONE), according to the plat thereof, recorded in Book 6 of Plats, page 108, records of Bonner County, Idaho.

#### Parcel 9

Lot 1, Block 1 of the FIRST ADDITION TO HIDDEN LAKES, according to the plat thereof, recorded in Book 4 of Plats, page 161, records of Bonner County, Idaho.

## Parcel 10

Lot 2, Block 2 of the SECOND ADDITION TO HIDDEN LAKES SUBDIVISION, according to the plat thereof, recorded in Book 5 of Plats, page 58, records of Bonner County, Idaho.

#### Parcel 11

Lot 3, Block 2 of the SECOND ADDITION TO HIDDEN LAKES SUBDIVISION, according to the plat thereof, recorded in Book 5 of Plats, page 58, records of Bonner County, Idaho.

## Parcel 12

Lot 4, Block 2 of the SECOND ADDITION TO HIDDEN LAKES SUBDIVISION, according to the plat thereof, recorded in Book 5 of Plats, page 58, records of Bonner County, Idaho.

## Parcel 13

Lot 5, Block 2 of the SECOND ADDITION TO HIDDEN LAKES SUBDIVISION, according to the plat thereof, recorded in Book 5 of Plats, page 58, records of Bonner County, Idaho.

Lot 14, Block 2 of REPLAT OF GOLDEN TEE ESTATES AND GOLDEN TEE ESTATES IST ADDITION AND UNPLATTED LAND, according to the plat thereof, recorded in Book 8 of Plats, page 77, records of Bonner County, Idaho.

#### Parcel 15

Lot 15, Block 2 of REPLAT OF GOLDEN TEE ESTATES AND GOLDEN TEE ESTATES 1ST ADDITION AND UNPLATTED LAND, according to the plat thereof, recorded in Book 8 of Plats, page 77, records of Bonner County, Idaho.

#### Parcel 16

Lot 4, Block 7 of REPLAT OF GOLDEN TEE ESTATES AND GOLDEN TEE ESTATES 1<sup>ST</sup> ADDITION AND UNPLATTED LAND, according to the plat thereof, recorded in Book 8 of Plats, page 77, records of Bonner County, Idaho.

#### Parcel 17

Lot 5, Block 4 of GOLDEN TEE ESTATES 4<sup>TH</sup> ADDITION, according to the plat thereof, recorded in Book 8 of Plats, page 80, records of Bonner County, Idaho.

#### Parcel 19

A tract of land located in Section 36, Township 58 North, Range 1 West of the Boise Meridian, Bonner County, Idaho, more particularly described as follows:

That portion of said Section 36 lying East of Golden Tee Estates 8th Addition, recorded in Book 9 of Plats, page 7, records of Bonner County, North of Lot 1A, Block 15, Replat of Blocks 15 and 16 of the Replat of Golden Tee Estates and Golden Tee Estates 1st Addition and unplatted land, according to the plat thereof, recorded in Book 9 of Plats, page 5, records of Bonner County, Idaho, and South and West of Lot 1A, Block 10, all of Block 20 and the road between said Lot 1A, Block 10 and Lot 1, Block 20, REPLAT OF GOLDEN TEE ESTATES AND GOLDEN TEE ESTATES 1ST ADDITION AND UNPLATTED LAND,

according to the plat thereof, recorded in Book 8 of Plats, page 77, records of Bonner County, Idaho.

## Parcel 20

Lot 1, Block 20; of REPLAT OF GOLDEN TEE ESTATES AND GOLDEN TEE ESTATES 1ST ADDITION AND UNPLATTED LAND, according to the plat thereof, recorded in Book 8 of Plats, page 77, records of Bonner County, Idaho.

## Parcel 21

Lot 2, Block 20; of REPLAT OF GOLDEN TEE ESTATES AND GOLDEN TEE ESTATES 1ST ADDITION AND UNPLATTED LAND, according to the plat thereof, recorded in Book 8 of Plats, page 77, records of Bonner County, Idaho.

## Parcel 22

Lot 3, Block 20; of REPLAT OF GOLDEN TEE ESTATES AND GOLDEN TEE ESTATES 1ST ADDITION AND UNPLATTED LAND, according to the plat thereof, recorded in Book 8 of Plats, page 77, records of Bonner County, Idaho.

Lot 11, Block 20; of REPLAT OF GOLDEN TEE ESTATES AND GOLDEN TEE ESTATES 1ST ADDITION AND UNPLATTED LAND, according to the plat thereof, recorded in Book 8 of Plats, page 77, records of Bonner County, Idaho.

## Parcel 24

Lot 12, Block 20; of REPLAT OF GOLDEN TEE ESTATES AND GOLDEN TEE ESTATES 1ST ADDITION AND UNPLATTED LAND, according to the plat thereof, recorded in Book 8 of Plats, page 77, records of Bonner County, Idaho.

#### Parcel 25

Lot 13, Block 20; of REPLAT OF GOLDEN TEE ESTATES AND GOLDEN TEE ESTATES 1ST ADDITION AND UNPLATTED LAND, according to the plat thereof, recorded in Book 8 of Plats, page 77, records of Bonner County, Idaho.

#### Parcel 26

Lot 14, Block 20; of REPLAT OF GOLDEN TEE ESTATES AND GOLDEN TEE ESTATES 1ST ADDITION AND UNPLATTED LAND, according to the plat thereof, recorded in Book 8 of Plats, page 77, records of Bonner County, Idaho.

#### Parcel 27

Lot 16, Block 20; of REPLAT OF GOLDEN TEE ESTATES AND GOLDEN TEE ESTATES 1<sup>ST</sup> ADDITION AND UNPLATTED LAND, according to the plat thereof, recorded in Book 8 of Plats, page 77, records of Bonner County, Idaho.

## Parcel 28

Lot 20A, Block 20, A REPLAT OF LOTS 5 & 6, BLOCK 22 AND LOT 20, BLOCK 20, REPLAT OF GOLDEN TEE ESTATES & GOLDEN TEE ESTATES 1ST ADDITION AND UNPLATTED LAND, according to the plat thereof, recorded in Book 9 of Plats, page 6, records of Bonner County, Idaho.

## Parcel 32

Lot 1, Block 2, GOLDEN TEE ESTATES 8TH ADDITION, according to the plat thereof, recorded in Book 9 of Plats, page 7, records of Bonner County, Idaho.

#### Parcel 36

Lots 4A, Block 1, REPLAT OF LOTS 1 THROUGH 4, BLOCK 1 AND BLOCK 16A, REPLAT OF BLOCKS 15 & 16 OF THE REPLAT OF GOLDEN TEE ESTATES & GOLDEN TEE ESTATES 1ST ADDITION, according to the plat thereof, recorded in Book 9 of Plats, page 82, records of Bonner County, Idaho.

## Parcel 41

Lot 12, Block 4 of GOLDEN TEE ESTATES 3rd ADDITION, according to the plat thereof, recorded in Book 8 of Plats, page 78, records of Bonner County, Idaho.

Lot 11, Block 4 of GOLDEN TEE ESTATES 3rd ADDITION, according to the plat thereof, recorded in Book 8 of Plats, page 78, records of Bonner County, Idaho.

## Parcel 43

Lot 9, Block 4 of GOLDEN TEE ESTATES 3rd ADDITION, according to the plat thereof, recorded in Book 8 of Plats, page 78, records of Bonner County, Idaho.

#### Parcel 44

Lot 8, Block 4 of GOLDEN TEE ESTATES 3rd ADDITION, according to the plat thereof, recorded in Book 8 of Plats, page 78, records of Bonner County, Idaho.

#### Parcel 45

Lot 7, Block 4 of GOLDEN TEE ESTATES 3rd ADDITION, according to the plat thereof, recorded in Book 8 of Plats, page 78, records of Bonner County, Idaho.

## Parcel 46

Lot 6, Block 4 of GOLDEN TEE ESTATES 3rd ADDITION, according to the plat thereof, recorded in Book 8 of Plats, page 78, records of Bonner County, Idaho.

## Parcel 47

Lot 5, Block 4 of GOLDEN TEE ESTATES 3rd ADDITION, according to the plat thereof, recorded in Book 8 of Plats, page 78, records of Bonner County, Idaho.

## Parcel 48

Lot 4, Block 4 of GOLDEN TEE ESTATES 3rd ADDITION, according to the plat thereof, recorded in Book 8 of Plats, page 78, records of Bonner County, Idaho.

## Parcel 49

Lot 3, Block 4 of GOLDEN TEE ESTATES 3rd ADDITION, according to the plat thereof, recorded in Book 8 of Plats, page 78, records of Bonner County, Idaho.

#### Parcel 50

Lot 2, Block 4 of GOLDEN TEE ESTATES 3rd ADDITION, according to the plat thereof, recorded in Book 8 of Plats, page 78, records of Bonner County, Idaho.

Lot 1, Block 4 of GOLDEN TEE ESTATES 3rd ADDITION, according to the plat thereof, recorded in Book 8 of Plats, page 78, records of Bonner County, Idaho.

#### Parcel 52

Lot 14, Block 1 of GOLDEN TEE ESTATES 3rd ADDITION, according to the plat thereof, recorded in Book 8 of Plats, page 78, records of Bonner County, Idaho.

## Parcel 53

Lot 13, Block 1 of GOLDEN TEE ESTATES 3rd ADDITION, according to the plat thereof, recorded in Book 8 of Plats, page 78, records of Bonner County, Idaho.

#### Parcel 54

Lot 12, Block 1 of GOLDEN TEE ESTATES 3rd ADDITION, according to the plat thereof, recorded in Book 8 of Plats, page 78, records of Bonner County, Idaho.

#### Parcel 55

Lot 11, Block 1 of GOLDEN TEE ESTATES 3rd ADDITION, according to the plat thereof, recorded in Book 8 of Plats, page 78, records of Bonner County, Idaho.

## Parcel 56

Lot 10, Block 1 of GOLDEN TEE ESTATES 3rd ADDITION, according to the plat thereof, recorded in Book 8 of Plats, page 78, records of Bonner County, Idaho.

## Parcel 57

Lot 9, Block 1 of GOLDEN TEE ESTATES 3rd ADDITION, according to the plat thereof, recorded in Book 8 of Plats, page 78, records of Bonner County, Idaho.

### Parcel 58

Lot 8, Block 1 of GOLDEN TEE ESTATES 3rd ADDITION, according to the plat thereof, recorded in Book 8 of Plats, page 78, records of Bonner County, Idaho.

## Parcel 59

Lot 7, Block 1 of GOLDEN TEE ESTATES 3rd ADDITION, according to the plat thereof, recorded in Book 8 of Plats, page 78, records of Bonner County, Idaho.

Lot 8, Block 3 of GOLDEN TEE ESTATES 3rd ADDITION, according to the plat thereof, recorded in Book 8 of Plats, page 78, records of Bonner County, Idaho.

#### Parcel 61

Lot 7, Block 3 of GOLDEN TEE ESTATES 3rd ADDITION, according to the plat thereof, recorded in Book 8 of Plats, page 78, records of Bonner County, Idaho.

## Parcel 62

Lot 6, Block 3 of GOLDEN TEE ESTATES 3rd ADDITION, according to the plat thereof, recorded in Book 8 of Plats, page 78, records of Bonner County, Idaho.

#### Parcel 63

Lot 5, Block 3 of GOLDEN TEE ESTATES 3rd ADDITION, according to the plat thereof, recorded in Book 8 of Plats, page 78, records of Bonner County, Idaho.

#### Parcel 64

Lot 4, Block 3 of GOLDEN TEE ESTATES 3rd ADDITION, according to the plat thereof, recorded in Book 8 of Plats, page 78, records of Bonner County, Idaho.

## Parcel 65

Lot 3, Block 3 of GOLDEN TEE ESTATES 3rd ADDITION, according to the plat thereof, recorded in Book 8 of Plats, page 78, records of Bonner County, Idaho.

## Parcel 67

Lot 1, Block 3 of GOLDEN TEE ESTATES 3rd ADDITION, according to the plat thereof, recorded in Book 8 of Plats, page 78, records of Bonner County, Idaho.

### Parcel 68

All that portion of Government Lots 2, 3, 4, 5, 6, 7 8 and 9; the Southwest Quarter of the Northeast Quarter; and the South half of the Northwest quarter of Section 2, Township 57 North, Range 1 West of the Boise Meridian, Bonner County, Idaho, lying South of State Highway No. 200 and lying North and East of the Northern Pacific Railroad (now Montana Rail Link) right of way.

LESS that portion of Section 2, Township 57 North, Range 1 West of the Boise Meridian, Bonner County, Idaho, being that property described in Instrument No. 592059 and more particularly described as follows:

Beginning at a right of way monument on the South right of way of State Highway No. 200, from which the Northwest corner of said Section 2 bears North 25° 54′ 43″ West, 798.00 feet (record = North 26° 28′ 08″ West, 798.11 feet; Thence along the South right of way of the Highway, North 68° 35′ 39″ East, 266.10 feet; Thence continuing along the Highway right of way, on a curve to the left (radial bearing = North 14° 03′ 28″ West) having a central angle of 00° 08′ 55″ and a radius of 5799.58 feet for an arc distance of 15.03 feet (chord = North 75° 52′ 05″ East, 15.03 feet - total distance along right of way from point of beginning

281.13 feet - record = 281.13 feet); Thence leaving said right of way South 00° 04' 10" West, 725.53 feet; Thence North 89° 14' 40" West, 330.00 feet; Thence North 00° 03' 26" West 607.20 feet, to the Southerly right of way of State Highway No. 200; Thence along said right of way North 79° 11' 55" East, 70.38 feet to the true point of beginning.

EXCEPTING therefrom all of the above described properties, any portion lying within the bounds of the following plats:

Replat of Golden Tee Estates and Golden Tee Estates 1st Addition and Unplatted land, recorded in Book 8 of Plats, Page 77,

Golden Tee Estates 2nd Addition, recorded in Book 8 of Plats, Page 79,

Golden Tee Estates 3rd Addition, recorded in Book 8 of Plats, Page 78,

Golden Tee Estates 4th Addition, recorded in Book 8 of Plats, Page 80,

Golden Tee Estates 5th Addition, recorded in Book 8 of Plats, Page 81, and

Golden Tee Estates 7th Addition, recorded in Book 9 of Plats, Page 13, all in the records of

Bonner County, Idaho.

#### Parcel 69

All that portion of Government Lot 4 in Section 31, Township 58 North, Range 1 East, Boise Meridian, Bonner County, Idaho, lying South of State Highway 200.

#### Parcel 70

That portion of Government Lots 5, 6, 9, and 10; the Southeast quarter of the Northwest quarter; and the East half of the Southwest quarter; all in Section 6, Township 57 North, Range 1 East of the Boise Meridian, Bonner County, Idaho lying East GOLDEN TEE ESTATES 4<sup>TH</sup> ADDITION, according to the plat thereof, recorded in Book 8 of Plats, page 80, records of Bonner County, Idaho, East of GOLDEN TEE ESTATES 5<sup>TH</sup> ADDITION, according to the plat thereof, recorded in Book 8 of Plats, page 81, records of Bonner County, Idaho, North of GOLDEN TEE ESTATES 7<sup>TH</sup> ADDITION, according to the plat thereof, recorded in Book 9 of Plats, page 13, records of Bonner County, Idaho and North of GOLDEN TEE ESTATES 6<sup>TH</sup> ADDITION, according to the plat thereof, recorded in Book 8 of Plats, page 82, records of Bonner County, Idaho.

LESS that property described in Instrument No. 22533, records of Bonner County, Idaho, and described as follows: Beginning at the North quarter corner of said Section 6, Township 57 North, Range 1 East of the Boise Meridian, Bonner County, Idaho; Thence South 1669.70 feet to Pack River and the True Point of Beginning; Thence South 66° 47' West, 203 feet; Thence South 69° 54' West 165.3 feet; Thence South 79° 56' West, 242.5 feet; Thence South 01° 11' East, 146 feet; Thence South 25° 18' East, 118.20 feet; Thence South 54° 29' East, 137.2 feet; Thence South 68° 10' East, 267.1 feet; Thence North 535.6 feet to a point 1669.7 feet South of the North quarter corner of Section 6.

LESS a tract of land in Government Lot 6 and the Southeast quarter of the Northwest quarter of Section 6, Township 57 North, Range 1 East of the Boise Meridian, Bonner County, Idaho, being that property identified as Tract No. Q-1755-2 in Instrument No. 42975 and more particularly described as follows:

Beginning at a point on the Southerly right of way of State Highway No. 200 which is South 55° 03' 21" East, 2460.29 feet from the Northwest corner of said Section 6 (record South 55° 14° East, 2451.3); Thence South 14° 53°00" East, 223.22 feet (record); Thence South 04° 43' 00" East, 640.00 feet (record); Thence South 39° 48' 00" East, 430.00 feet (record); Thence South 30° 28' 00" East, 387.49 feet (record = 500 feet plus or minus) to the East line of the Southeast quarter of the Northwest quarter of said Section 6.

TOGETHER WITH any portion of the Old Highway right of way abandonment described in that certain Quitclaim Deed, executed by the State of Idaho. As Instrument No.696025 and recorded on January 11, 2006, lying within the bounds of the above described property.

#### Parcel 71

That portion of Government Lots 10 and 11; and the East half of the Southwest quarter; all in Section 6, Township 57 North, Range I East of the Boise Meridian, Bonner County, Idaho lying South of GOLDEN TEE ESTATES 5<sup>TH</sup> ADDITION, according to the plat thereof, recorded in Book 8 of Plats, page 81, records of Bonner County, Idaho, South of GOLDEN TEE ESTATES 7<sup>TH</sup> ADDITION, according to the plat thereof, recorded in Book 9 of Plats, page 13, records of Bonner County, Idaho and South of GOLDEN TEE ESTATES 6<sup>TH</sup> ADDITION, according to the plat thereof, recorded in Book 8 of Plats, page 82, records of Bonner County, Idaho.

## Parcel 72

Lot 2, Block 2 of GOLDEN TEE ESTATES 2<sup>nd</sup> ADDITION, according to the plat thereof, recorded in Book 8 of Plats, page 79, records of Bonner County, Idaho.

#### Parcel 73

Lot 3, Block 2 of GOLDEN TEE ESTATES 2<sup>nd</sup> ADDITION, according to the plat thereof, recorded in Book 8 of Plats, page 79, records of Bonner County, Idaho.

## Parcel 74

Lot 5, Block 2 of GOLDEN TEE ESTATES 2<sup>nd</sup> ADDITION, according to the plat thereof, recorded in Book 8 of Plats, page 79, records of Bonner County, Idaho.

## Parcel 75

Lot 8, Block 2 of GOLDEN TEE ESTATES 2<sup>nd</sup> ADDITION, according to the plat thereof, recorded in Book 8 of Plats, page 79, records of Bonner County, Idaho.

## Parcel 76

Lot 8, Block 1 of GOLDEN TEE ESTATES 2<sup>nd</sup> ADDITION, according to the plat thereof, recorded in Book 8 of Plats, page 79, records of Bonner County, Idaho.

## Parcel 77

Lot 7, Block 1 of GOLDEN TEE ESTATES 2<sup>nd</sup> ADDITION, according to the plat thereof, recorded in Book 8 of Plats, page 79, records of Bonner County, Idaho.

## Parcel 78

Lot 6, Block 1 of GOLDEN TEE ESTATES 2<sup>nd</sup> ADDITION, according to the plat thereof, recorded in Book 8 of Plats, page 79, records of Bonner County, Idaho.

Judgment - EXHIBIT A | 10 I:\1547,201\PLD\Post-Trial\Undgment - Exhibit A 160610.docx

Lot 5, Block 1 of GOLDEN TEE ESTATES 2<sup>nd</sup> ADDITION, according to the plat thereof, recorded in Book 8 of Plats, page 79, records of Bonner County, Idaho.

## Parcel 80

Lot 4, Block 1 of GOLDEN TEE ESTATES 2<sup>nd</sup> ADDITION, according to the plat thereof, recorded in Book 8 of Plats, page 79, records of Bonner County, Idaho.

#### Parcel 81

Lot 2, Block 1 of GOLDEN TEE ESTATES 2<sup>nd</sup> ADDITION, according to the plat thereof, recorded in Book 8 of Plats, page 79, records of Bonner County, Idaho.

## Parcel 82

Lot 1, Block 1 of GOLDEN TEE ESTATES 2<sup>nd</sup> ADDITION, according to the plat thereof, recorded in Book 8 of Plats, page 79, records of Bonner County, Idaho.

#### Parcel 83

Lot 9, Block 1 of GOLDEN TEE ESTATES 2<sup>nd</sup> ADDITION, according to the plat thereof, recorded in Book 8 of Plats, page 79, records of Bonner County, Idaho.

## Parcel 84

Lot 9, Block 2 of GOLDEN TEE ESTATES 2<sup>nd</sup> ADDITION, according to the plat thereof, recorded in Book 8 of Plats, page 79, records of Bonner County, Idaho.

## Parcel 85

Lot 1, Block 2 of GOLDEN TEE ESTATES 3<sup>rd</sup> ADDITION, according to the plat thereof, recorded in Book 8 of Plats, page 78, records of Bonner County, Idaho.

#### Parcel 86

Lot 5, Block 1 of GOLDEN TEE ESTATES 3<sup>rd</sup> ADDITION, according to the plat thereof, recorded in Book 8 of Plats, page 78, records of Bonner County, Idaho.

## Parcel 87

Lot 10, Block 7 of GOLDEN TEE ESTATES 3<sup>rd</sup> ADDITION, according to the plat thereof, recorded in Book 8 of Plats, page 78, records of Bonner County, Idaho.

Lot 1, Block 8 of GOLDEN TEE ESTATES 3<sup>rd</sup> ADDITION, according to the plat thereof, recorded in Book 8 of Plats, page 78, records of Bonner County, Idaho.

## Parcel 89

Lot 4, Block 8 of GOLDEN TEE ESTATES 3<sup>rd</sup> ADDITION, according to the plat thereof, recorded in Book 8 of Plats, page 78, records of Bonner County, Idaho.

## Parcel 90

Lot 2, Block 8 of GOLDEN TEE ESTATES 3<sup>rd</sup> ADDITION, according to the plat thereof, recorded in Book 8 of Plats, page 78, records of Bonner County, Idaho.

#### Parcel 91

Lot 5, Block 8 of GOLDEN TEE ESTATES 3<sup>rd</sup> ADDITION, according to the plat thereof, recorded in Book 8 of Plats, page 78, records of Bonner County, Idaho.

#### Parcel 92

Lot 6, Block 8 of GOLDEN TEE ESTATES 3<sup>rd</sup> ADDITION, according to the plat thereof, recorded in Book 8 of Plats, page 78, records of Bonner County, Idaho.

## Parcel 93

Lot 6, Block 7 of GOLDEN TEE ESTATES 3<sup>rd</sup> ADDITION, according to the plat thereof, recorded in Book 8 of Plats, page 78, records of Bonner County, Idaho.

#### Parcel 94

Lot 2, Block 5 of GOLDEN TEE ESTATES 3<sup>rd</sup> ADDITION, according to the plat thereof, recorded in Book 8 of Plats, page 78, records of Bonner County, Idaho.

## Parcel 95

Lot 1, Block 5 of GOLDEN TEE ESTATES 3<sup>rd</sup> ADDITION, according to the plat thereof, recorded in Book 8 of Plats, page 78, records of Bonner County, Idaho.

#### Parcel 96

Lot 10, Block 4 of GOLDEN TEE ESTATES 3<sup>rd</sup> ADDITION, according to the plat thereof, recorded in Book 8 of Plats, page 78, records of Bonner County, Idaho.

Lot 17, Block 1 of GOLDEN TEE ESTATES 3<sup>rd</sup> ADDITION, according to the plat thereof, recorded in Book 8 of Plats, page 78, records of Bonner County, Idaho.

#### Parcel 98

Lot 16, Block 1 of GOLDEN TEE ESTATES 3<sup>rd</sup> ADDITION, according to the plat thereof, recorded in Book 8 of Plats, page 78, records of Bonner County, Idaho.

#### Parcel 99

Lot 4, Block 6 of GOLDEN TEE ESTATES 3<sup>rd</sup> ADDITION, according to the plat thereof, recorded in Book 8 of Plats, page 78, records of Bonner County, Idaho.

#### Parcel 100

Lot 3, Block 6 of GOLDEN TEE ESTATES 3<sup>rd</sup> ADDITION, according to the plat thereof, recorded in Book 8 of Plats, page 78, records of Bonner County, Idaho.

## Parcel 101

Lot 15, Block 1 of GOLDEN TEE ESTATES 3<sup>rd</sup> ADDITION, according to the plat thereof, recorded in Book 8 of Plats, page 78, records of Bonner County, Idaho.

## Parcel 102

Lot 6, Block 10 of GOLDEN TEE ESTATES 3<sup>rd</sup> ADDITION, according to the plat thereof, recorded in Book 8 of Plats, page 78, records of Bonner County, Idaho.

### Parcel 103

Lot 10, Block 10 of GOLDEN TEE ESTATES 3<sup>rd</sup> ADDITION, according to the plat thereof, recorded in Book 8 of Plats, page 78, records of Bonner County, Idaho.

## Parcel 104

Lot 2, Block 11 of GOLDEN TEE ESTATES 3<sup>rd</sup> ADDITION, according to the plat thereof, recorded in Book 8 of Plats, page 78, records of Bonner County, Idaho.

## Parcel 105

Lot 3, Block 9 of GOLDEN TEE ESTATES 3<sup>rd</sup> ADDITION, according to the plat thereof, recorded in Book 8 of Plats, page 78, records of Bonner County, Idaho.

Lot 8, Block 5 of GOLDEN TEE ESTATES 3rd ADDITION, according to the plat thereof, recorded in Book 8 of Plats, page 78, records of Bonner County, Idaho.

#### Parcel 107

Lot 6, Block 1 of GOLDEN TEE ESTATES 3rd ADDITION, according to the plat thereof, recorded in Book 8 of Plats, page 78, records of Bonner County, Idaho.

## Parcel 108

Lot 5, Block 9 of GOLDEN TEE ESTATES 3<sup>rd</sup> ADDITION, according to the plat thereof, recorded in Book 8 of Plats, page 78, records of Bonner County, Idaho.

## Parcel 109

Lot 10, Block 9 of GOLDEN TEE ESTATES 3rd ADDITION, according to the plat thereof, recorded in Book 8 of Plats, page 78, records of Bonner County, Idaho.

#### Parcel 110

Lot 6, Block 1 of GOLDEN TEE ESTATES 4<sup>TH</sup> ADDITION, according to the plat thereof, recorded in Book 8 of Plats, page 80, records of Bonner County, Idaho.

## Parcel 111

Lot 1, Block 5 of GOLDEN TEE ESTATES 4<sup>TH</sup> ADDITION, according to the plat thereof, recorded in Book 8 of Plats, page 80, records of Bonner County, Idaho.

#### Parcel 112

Lot 5, Block 5 of GOLDEN TEE ESTATES 4<sup>TH</sup> ADDITION, according to the plat thereof, recorded in Book 8 of Plats, page 80, records of Bonner County, Idaho.

## Parcel 113

Lot 4, Block 4 of GOLDEN TEE ESTATES 4<sup>TH</sup> ADDITION, according to the plat thereof, recorded in Book 8 of Plats, page 80, records of Bonner County, Idaho.

#### Parcel 114

Lot 3, Block 4 of GOLDEN TEE ESTATES 4<sup>TH</sup> ADDITION, according to the plat thereof, recorded in Book 8 of Plats, page 80, records of Bonner County, Idaho.

Lot 6, Block 4 of GOLDEN TEE ESTATES 4<sup>TH</sup> ADDITION, according to the plat thereof, recorded in Book 8 of Plats, page 80, records of Bonner County, Idaho.

## Parcel 116

Lot 8, Block 4 of GOLDEN TEE ESTATES 4<sup>TH</sup> ADDITION, according to the plat thereof, recorded in Book 8 of Plats, page 80, records of Bonner County, Idaho.

#### Parcel 117

Lot 9, Block 4 of GOLDEN TEE ESTATES 4<sup>TH</sup> ADDITION, according to the plat thereof, recorded in Book 8 of Plats, page 80, records of Bonner County, Idaho.

## Parcel 118

Lot 2, Block 4 of GOLDEN TEE ESTATES 4<sup>TH</sup> ADDITION, according to the plat thereof, recorded in Book 8 of Plats, page 80, records of Bonner County, Idaho.

#### Parcel 119

Lot 1, Block 4 of GOLDEN TEE ESTATES 4<sup>TH</sup> ADDITION, according to the plat thereof, recorded in Book 8 of Plats, page 80, records of Bonner County, Idaho.

## Parcel 120

Lot 1, Block 3 of GOLDEN TEE ESTATES 4<sup>TH</sup> ADDITION, according to the plat thereof, recorded in Book 8 of Plats, page 80, records of Bonner County, Idaho.

## Parcel 122

Lot 1, Block 1 of GOLDEN TEE ESTATES 4<sup>TH</sup> ADDITION, according to the plat thereof, recorded in Book 8 of Plats, page 80, records of Bonner County, Idaho.

## Parcel 123

Lot 1, Block 1, GOLDEN TEE ESTATES 5<sup>TH</sup> ADDITION, according to the plat thereof, recorded in Book 8 of Plats, page 81, records of Bonner County, Idaho.

## Parcel 124

Lot 5, Block 1, GOLDEN TEE ESTATES 5<sup>TH</sup> ADDITION, according to the plat thereof, recorded in Book 8 of Plats, page 81, records of Bonner County, Idaho.

Lot 7, Block 1, GOLDEN TEE ESTATES 5<sup>TH</sup> ADDITION, according to the plat thereof, recorded in Book 8 of Plats, page 81, records of Bonner County, Idaho.

#### Parcel 126

Lot 9, Block 1, GOLDEN TEE ESTATES 5<sup>TH</sup> ADDITION, according to the plat thereof, recorded in Book 8 of Plats, page 81, records of Bonner County, Idaho.

## Parcel 127

Lot 11, Block 2, GOLDEN TEE ESTATES 5<sup>TH</sup> ADDITION, according to the plat thereof, recorded in Book 8 of Plats, page 81, records of Bonner County, Idaho.

## Parcel 128

Lot 9, Block 2, GOLDEN TEE ESTATES 5<sup>TH</sup> ADDITION, according to the plat thereof, recorded in Book 8 of Plats, page 81, records of Bonner County, Idaho.

#### Parcel 129

Lot 8, Block 2, GOLDEN TEE ESTATES 5<sup>TH</sup> ADDITION, according to the plat thereof, recorded in Book 8 of Plats, page 81, records of Bonner County, Idaho.

## Parcel 130

Lot 5, Block 2, GOLDEN TEE ESTATES 5<sup>TH</sup> ADDITION, according to the plat thereof, recorded in Book 8 of Plats, page 81, records of Bonner County, Idaho.

#### Parcel 131

Lot 1, Block 2, GOLDEN TEE ESTATES 5<sup>TH</sup> ADDITION, according to the plat thereof, recorded in Book 8 of Plats, page 81, records of Bonner County, Idaho.

## Parcel 132

Lot 6, Block 1, GOLDEN TEE ESTATES 5<sup>TH</sup> ADDITION, according to the plat thereof, recorded in Book 8 of Plats, page 81, records of Bonner County, Idaho.

#### Parcel 133

Lot 3, Block 2, GOLDEN TEE ESTATES 5<sup>TH</sup> ADDITION, according to the plat thereof, recorded in Book 8 of Plats, page 81, records of Bonner County, Idaho.

Lot 4, Block 4 of GOLDEN TEE ESTATES 6<sup>TH</sup> ADDITION, according to the plat thereof, recorded in Book 8 of Plats, page 82, records of Bonner County, Idaho.

#### Parcel 135

Lot 3, Block 4 of GOLDEN TEE ESTATES 6<sup>TH</sup> ADDITION, according to the plat thereof, recorded in Book 8 of Plats, page 82, records of Bonner County, Idaho.

## Parcel 136

Lot 2, Block 4 of GOLDEN TEE ESTATES 6<sup>TH</sup> ADDITION, according to the plat thereof, recorded in Book 8 of Plats, page 82, records of Bonner County, Idaho.

## Parcel 137

Lot 1, Block 3 of GOLDEN TEE ESTATES 6<sup>TH</sup> ADDITION, according to the plat thereof, recorded in Book 8 of Plats, page 82, records of Bonner County, Idaho.

#### Parcel 138

Lot 4, Block 2 of GOLDEN TEE ESTATES 6<sup>TH</sup> ADDITION, according to the plat thereof, recorded in Book 8 of Plats, page 82, records of Bonner County, Idaho.

## Parcel 139

Lot 3, Block 2 of GOLDEN TEE ESTATES  $6^{TH}$  ADDITION, according to the plat thereof, recorded in Book 8 of Plats, page 82, records of Bonner County, Idaho.

## Parcel 140

Lot 2, Block 2 of GOLDEN TEE ESTATES 6<sup>TH</sup> ADDITION, according to the plat thereof, recorded in Book 8 of Plats, page 82, records of Bonner County, Idaho.

## Parcel 141

Lot 5, Block 4 of GOLDEN TEE ESTATES  $6^{TR}$  ADDITION, according to the plat thereof, recorded in Book 8 of Plats, page 82, records of Bonner County, Idaho.

#### Parcel 142

Lot 1, Block 4 of GOLDEN TEE ESTATES 6<sup>TH</sup> ADDITION, according to the plat thereof, recorded in Book 8 of Plats, page 82, records of Bonner County, Idaho.

Lot 5, Block 2 of GOLDEN TEE ESTATES 6<sup>TH</sup> ADDITION, according to the plat thereof, recorded in Book 8 of Plats, page 82, records of Bonner County, Idaho.

## Parcel 144

Lot 8, Block 1 of GOLDEN TEE ESTATES 6<sup>TH</sup> ADDITION, according to the plat thereof, recorded in Book 8 of Plats, page 82, records of Bonner County, Idaho.

#### Parcel 145

Lot 2, Block 1 of GOLDEN TEE ESTATES 6<sup>TH</sup> ADDITION, according to the plat thereof, recorded in Book 8 of Plats, page 82, records of Bonner County, Idaho.

#### Parcel 146

Lot 1, Block 1 of GOLDEN TEE ESTATES 7<sup>TH</sup> ADDITION, according to the plat thereof, recorded in Book 9 of Plats, page 13, records of Bonner County, Idaho.

#### Parcel 147

Lot 2, Block 1 of GOLDEN TEE ESTATES 7<sup>TB</sup> ADDITION, according to the plat thereof, recorded in Book 9 of Plats, page 13, records of Bonner County, Idaho.

## Parcel 148

Lot 1, Block 2 of GOLDEN TEE ESTATES 7<sup>TH</sup> ADDITION, according to the plat thereof, recorded in Book 9 of Plats, page 13, records of Bonner County, Idaho.

## Parcel 149

Lot 2, Block 2 of GOLDEN TEE ESTATES 7<sup>TH</sup> ADDITION, according to the plat thereof, recorded in Book 9 of Plats, page 13, records of Bonner County, Idaho.

#### Parcel 150

Lot 4, Block 2 of GOLDEN TEE ESTATES 7<sup>TH</sup> ADDITION, according to the plat thereof, recorded in Book 9 of Plats, page 13, records of Bonner County, Idaho.

## Parcel 151

Lot 6, Block 2 of GOLDEN TEE ESTATES 7<sup>TH</sup> ADDITION, according to the plat thereof, recorded in Book 9 of Plats, page 13, records of Bonner County, Idaho.

Lot 5, Block 2 of GOLDEN TEE ESTATES 7<sup>TH</sup> ADDITION, according to the plat thereof, recorded in Book 9 of Plats, page 13, records of Bonner County, Idaho.

#### Parcel 153

Lot 8, Block 2 of GOLDEN TEE ESTATES 7<sup>TH</sup> ADDITION, according to the plat thereof, recorded in Book 9 of Plats, page 13, records of Bonner County, Idaho.

## Parcel 154

Lot 9, Block 2 of GOLDEN TEE ESTATES 7<sup>TH</sup> ADDITION, according to the plat thereof, recorded in Book 9 of Plats, page 13, records of Bonner County, Idaho.

#### Parcel 155

Lot 7, Block 1 of GOLDEN TEE ESTATES  $7^{TH}$  ADDITION, according to the plat thereof, recorded in Book 9 of Plats, page 13, records of Bonner County, Idaho.

## Parcel 156

Lot 5, Block 1 of GOLDEN TEE ESTATES 7<sup>TH</sup> ADDITION, according to the plat thereof, recorded in Book 9 of Plats, page 13, records of Bonner County, Idaho.

## Parcel 157

Lot 6, Block 1 of GOLDEN TEE ESTATES 7<sup>TH</sup> ADDITION, according to the plat thereof, recorded in Book 9 of Plats, page 13, records of Bonner County, Idaho.

## Parcel 158

Lot 3, Block 1 of GOLDEN TEE ESTATES 7<sup>TH</sup> ADDITION, according to the plat thereof, recorded in Book 9 of Plats, page 13, records of Bonner County, Idaho.

## Parcel 159

#### Tract 1

Block 5A of REPLAT OF GOLDEN TEE ESTATES AND GOLDEN TEE ESTATES 1<sup>ST</sup> ADDITION AND UNPLATTED LAND, according to the plat thereof, recorded in Book 8 of Plats, page 77, records of Bonner County, Idaho.

## Tract 2

Lot 3A, Block 12 of REPLAT OF GOLDEN TEE ESTATES AND GOLDEN TEE ESTATES 1<sup>ST</sup> ADDITION AND UNPLATTED LAND, according to the plat thereof, recorded in Book 8 of Plats, page 77, records of Bonner County, Idaho.

Judgment - EXHIBIT A | 19 I:\1547,201\PCD\Post-TrialVudgment - Exhibit A (60610.docx

#### Tract 3

Lot 1A, Block 15 of A REPLAT OF BLOCKS 15 AND 16 OF THE REPLAT OF GOLDEN TEE ESTATES & GOLDEN TEE ESTATES 1<sup>ST</sup> ADDITION AND UNPLATTED LAND, according to the plat thereof, recorded in Book 9 of Plats, page 5, records of Bonner County, Idaho.

#### Tract 4

Block 16A of A REPLAT OF BLOCKS 15 AND 16 OF THE REPLAT OF GOLDEN TEE ESTATES & GOLDEN TEE ESTATES 1<sup>ST</sup> ADDITION AND UNPLATTED LAND, according to the plat thereof, recorded in Book 9 of Plats, page 5, records of Bonner County, Idaho.

#### Tract 5

Lot 1A, Block 12 of REPLAT OF GOLDEN TEE ESTATES AND GOLDEN TEE ESTATES 1st ADDITION AND UNPLATTED LAND, according to the plat thereof, recorded in Book 8 of Plats, page 77, records of Bonner County, Idaho.

#### Tract 6

Lot 1A, Block 11 of REPLAT OF GOLDEN TEE ESTATES AND GOLDEN TEE ESTATES 1<sup>ST</sup> ADDITION AND UNPLATTED LAND, according to the plat thereof, recorded in Book 8 of Plats, page 77, records of Bonner County, Idaho.

#### Tract 7

Lot 2A, Block 12 of REPLAT OF GOLDEN TEE ESTATES AND GOLDEN TEE ESTATES 1<sup>ST</sup> ADDITION AND UNPLATTED LAND, according to the plat thereof, recorded in Book 8 of Plats, page 77, records of Bonner County, Idaho.

## Tract 8

Lot 2A, Block 15 of A REPLAT OF BLOCKS 15 AND 16 OF THE REPLAT OF GOLDEN TEE ESTATES & GOLDEN TEE ESTATES 1<sup>ST</sup> ADDITION AND UNPLATTED LAND, according to the plat thereof, recorded in Book 9 of Plats, page 5, records of Bonner County, Idaho.

#### Tract 9

Lot 1, Block 14A of REPLAT OF GOLDEN TEE ESTATES AND GOLDEN TEE ESTATES 1<sup>ST</sup> ADDITION AND UNPLATTED LAND, according to the plat thereof, recorded in Book 8 of Plats, page 77, records of Bonner County, Idaho.

### Tract 10

Lot 1, Block 17 of REPLAT OF GOLDEN TEE ESTATES AND GOLDEN TEE ESTATES 1<sup>ST</sup> ADDITION AND UNPLATTED LAND, according to the plat thereof, recorded in Book 8 of Plats, page 77, records of Bonner County, Idaho.

## Tract 11

Block 18 of REPLAT OF GOLDEN TEE ESTATES AND GOLDEN TEE ESTATES 1<sup>ST</sup> ADDITION AND UNPLATTED LAND, according to the plat thereof, recorded in Book 8 of Plats, page 77, records of Bonner County, Idaho.

## Tract 12

All that portion of the Southeast Quarter in Section 36, Township 58 North, Range 1 West, Boise Meridian, Bonner County, Idaho, lying South of State Highway 200 and lying Easterly of Lot 1, Block 17 of REPLAT OF GOLDEN TEE ESTATES AND GOLDEN TEE ESTATES 1<sup>ST</sup> ADDITION AND UNPLATTED LAND, according to the plat thereof, recorded in Book 8 of Plats, page 77, records of Bonner County, Idaho.

## LESS the following described property:

A tract of land in the Southeast quarter of Section 36, Township 58 North, Range 1 West of the Boise Meridian, Bonner County, Idaho, being that property described in Instrument No. 92981, records of Bonner County, Idaho and more particularly described as follows:

Judgment - EXHIBIT A | 20 I/\1547.201\PLD\Post-TrialVudgment - Exhibit A | 160610.docx Commencing at the Southeast corner of said Section 36; Thence along the East line of Section 36, North 00° 08' 06" East, 460.00 feet; Thence perpendicular to the East line of the Section, North 89° 51' 54" West, 568.00 feet to the true point of beginning; Thence South 47° 08' 06" West, 250.00 feet; Thence South 42° 51' 54" East, 348.50 feet; Thence North 47°48' 06" East, 250.00 feet; Thence North 42° 51' 54" West, 348.50 feet to the true point of beginning.

#### Parcel 163

#### Tract 1

Lot 21A, Block 2, of REPLAT OF LOTS 20 AND 21, BLOCK 2 REPLAT OF GOLDEN TEE ESTATES & GOLDEN TEE ESTATES 1ST ADDITION, according to the plat thereof, recorded in Book 9 of Plats, page 81, records of Bonner County, Idaho.

#### Tract 2

Lot 5A, Block 4 of REPLAT OF GOLDEN TEE ESTATES AND GOLDEN TEE ESTATES 1<sup>ST</sup> ADDITION AND UNPLATTED LAND, according to the plat thereof, recorded in Book 8 of Plats, page 77, records of Bonner County, Idaho.

#### Tract 3

Lot 1, Block 19 of REPLAT OF GOLDEN TEE ESTATES AND GOLDEN TEE ESTATES 1<sup>ST</sup> ADDITION AND UNPLATTED LAND, according to the plat thereof, recorded in Book 8 of Plats, page 77, records of Bonner County, Idaho.

#### Tract 4

Lot 13A, Block 13 of REPLAT OF GOLDEN TEE ESTATES AND GOLDEN TEE ESTATES 1<sup>ST</sup> ADDITION AND UNPLATTED LAND, according to the plat thereof, recorded in Book 8 of Plats, page 77, records of Bonner County, Idaho.

#### Tract 5

Lot 2, Block 19 of REPLAT OF GOLDEN TEE ESTATES AND GOLDEN TEE ESTATES 1<sup>ST</sup> ADDITION AND UNPLATTED LAND, according to the plat thereof, recorded in Book 8 of Plats, page 77, records of Bonner County, Idaho.

## Tract 6

Lot 1, Block 2 of GOLDEN TEE ESTATES 2<sup>nd</sup> ADDITION, according to the plat thereof, recorded in Book 8 of Plats, page 79, records of Bonner County, Idaho.

## Parcel 177

## Tract 1

Alpenrose Lane and that portion of North Idaho Club Drive as shown on the plat of REPLAT OF GOLDEN TEE ESTATES AND GOLDEN TEE ESTATES 1<sup>ST</sup> ADDITION AND UNPLATTED LAND, according to the plat thereof, recorded in Book 8 of Plats, page 77, records of Bonner County, Idaho, lying within Section 36, Township 58 North Range 1 West of the Boise Meridian, Bonner County, Idaho and said North Idaho Club Drive as shown on GOLDEN TEE ESTATES 8TH ADDITION, according to the plat thereof, recorded in Book 9 of Plats, page 7, records of Bonner County, Idaho.

## Tract 2

Golden Tee Drive, now Gracie Lane, as shown on the plat of GOLDEN TEE ESTATES 1<sup>ST</sup> ADDITION PLANNED UNIT DEVELOPMENT (PHASE TWO), according to the plat thereof, recorded in Book 6 of Plats, Page 114, records of Bonner County, Idaho.

Judgment - EXHIBIT A | 21 IN1547 20 NPLDNPost-Trial Judgment - Exhibit A 160610.docx

#### Tract 3

That portion of Jim Brown Way as shown on the plat of REPLAT OF GOLDEN TEE ESTATES AND GOLDEN TEE ESTATES 1<sup>ST</sup> ADDITION AND UNPLATTED LAND, according to the plat thereof, recorded in Book 8 of Plats, page 77, records of Bonner County, Idaho, lying within Section 36, Township 58 North Range 1 West of the Boise Meridian, Bonner County, Idaho.

#### Tract 4

That portion of Jim Brown Way as shown on the plat of GOLDEN TEE ESTATES 1<sup>ST</sup> ADDITION PLANNED UNIT DEVELOPMENT (PHASE TWO), according to the plat thereof, recorded in Book 6 of Plats, Page 114, records of Bonner County, Idaho, excepting any portion lying with REPLAT OF GOLDEN TEE ESTATES AND GOLDEN TEE ESTATES 1<sup>ST</sup> ADDITION AND UNPLATTED LAND, according to the plat thereof, recorded in Book 8 of Plats, page 77, records of Bonner County, Idaho, being between the Easterly extensions of the North boundary of Lot 2, Block 6 and the South boundary of Lot 3, Block 7 of said GOLDEN TEE ESTATES 1<sup>ST</sup> ADDITION PLANNED UNIT DEVELOPMENT (PHASE TWO).

#### Tract 5

The parcel labelled Road Lot named South Idaho Club Drive lying between Lot 1, Block 17 and Block 18 of REPLAT OF GOLDEN TEE ESTATES AND GOLDEN TEE ESTATES 1<sup>ST</sup> ADDITION AND UNPLATTED LAND, according to the plat thereof, recorded in Book 8 of Plats, page 77, records of Bonner County, Idaho, lying South of State Highway 200.

## Tract 6

The private roads named South Idaho Club Drive and Wildflower Way shown on GOLDEN TEE ESTATES 2<sup>nd</sup> ADDITION, according to the plat thereof, recorded in Book 8 of Plats, page 79, records of Bonner County, Idaho.

#### Tract 7

The private roads named South Idaho Club Drive, Whitecloud Drive, Nighthawk Lane, Trappers Loop, Pickeroon Lane, Timber Grove Lane and Green Monarch Lane as shown on GOLDEN TEE ESTATES 3<sup>rd</sup> ADDITION, according to the plat thereof, recorded in Book 8 of Plats, page 78, records of Bonner County, Idaho.

#### Tract 8

The private roads named Green Monarch Lane, Wildridge Way, Brightwater Lane and North Star Lane as shown on GOLDEN TEE ESTATES 4<sup>TH</sup> ADDITION, according to the plat thereof, recorded in Book 8 of Plats, page 80, records of Bonner County, Idaho and Forest Highland Drive as shown on GOLDEN TEE ESTATES 7<sup>TH</sup> ADDITION, according to the plat thereof, recorded in Book 9 of Plats, page 13, records of Bonner County, Idaho.

#### Tract 9

The private roads named South Idaho Club Drive as shown on GOLDEN TEE ESTATES 5<sup>TH</sup> ADDITION, according to the plat thereof, recorded in Book 8 of Plats, page 81, records of Bonner County, Idaho.

#### Tract 10

The private roads named South Idaho Club Drive, Greatwater Circle and Lunch Peak Lane as shown on GOLDEN TEE ESTATES 6<sup>TH</sup> ADDITION, according to the plat thereof, recorded in Book 8 of Plats, page 82, records of Bonner County, Idaho.

## Tract 11

The private roads named Hidden Lakes Drive, Waterdance Way, Oxbow Road and Clubhouse Way as shown and described on REPLAT OF GOLDEN TEE ESTATES AND GOLDEN TEE ESTATES 1<sup>ST</sup> ADDITION AND UNPLATTED LAND, according to the plat thereof, recorded in Book 8 of Plats, page 77, records of Bonner County, Idaho, and including those portions of Clubhouse Way, which is named Hidden Lakes Drive, above, and Clubhouse Lane, which is named Clubhouse Way, first above, on GOLDEN TEE ESTATES 1<sup>ST</sup> ADDITION PLANNED UNIT DEVELOPMENT (PHASE TWO), according to the plat thereof, recorded in Book 6 of Plats, Page 114, records of Bonner County, Idaho, which may be or may not be described and included on REPLAT OF GOLDEN TEE ESTATES AND GOLDEN TEE ESTATES 1<sup>ST</sup> ADDITION AND UNPLATTED LAND, according to the plat thereof, recorded in Book 8 of Plats, page 77, records of Bonner County, Idaho.

## **EXHIBIT B TO JUDGMENT**

# PROPERTY SECURED BY THE PENSCO MORTGAGE

#### Parcel 2

#### Tract 1

Lot 10, Block 2 of GOLDEN TEE ESTATES 2nd ADDITION, according to the plat thereof, recorded in Book 8 of Plats, page 79, records of Bonner County, Idaho.

#### Tract 2

Lot 1, Block 1 of GOLDEN TEE ESTATES 3rd ADDITION, according to the plat thereof, recorded in Book 8 of Plats, page 78, records of Bonner County, Idaho.

#### Tract 3

Lot 7, Block 5 of GOLDEN TEE ESTATES 4TH ADDITION, according to the plat thereof, recorded in Book 8 of Plats, page 80, records of Bonner County, Idaho.

### Parcel 5

### Tract 1

A tract of land in the East half of the Northeast quarter of the Southwest quarter and the Northwest quarter of the Southeast quarter of Section 36, Township 58 North, Range 1 West of the Boise Meridian, Bonner County, Idaho, more particularly described as follows:

Beginning at the Southeast corner of the East half of the Northeast quarter of the Southwest quarter of said Section 36;

Thence along the South line of the East half of the Northeast quarter of the Southwest quarter, North 89° 36' 27" West, 661.51 feet (record = North 89° 37' 10" West, 661.57 feet to the Southwest corner of the East half of the Northeast quarter of the Southwest quarter;

Thence along the West line of the East half of the Northeast quarter of the Southwest quarter, North 00° 10' 22" East 856.45 feet (record = North 00° 09' 25" East, 856.45 feet); Thence North 89° 10' 53" East, 30.21 feet (record = East, 29.58 feet) to the Westerly right of way of Berry Drive (shown as Olympic Drive on the Second Addition Plat to Hidden Lakes);

Thence Southeasterly along said right of way the following six (6) courses:

- 1. On a non-tangential curve to the left (radial bearing = North 87° 39' 13" East) having a central angle of 36° 44' 06" and a radius of 131.00 feet for an arc distance of 83.99 feet (record = 84.54 feet) (chord = South 20° 42' 50" East, 82.56 feet record = South 20° 37' 27" East, 83.08 feet);
- 2. Thence South 39° 04' 53" East, 419.67 feet (record = South 39° 06' 45" East, 419.68 feet;
- 3. Thence on a curve to the left having a central angle of 11° 42' 45" and a radius of 530.00 feet for an arc distance of 108.34 feet (chord = South 44° 56' 16" East, 108.15 feet record = South 44° 58' 08" East, 108.16 feet);
- 4. Thence South 50° 47' 39" East, 69.68 feet (record = South 50° 49' 31" East, 69.68 feet);
- 5. Thence on a curve to the right having a central angle of 23° 42' 51" and a radius of 970.00 feet, for an arc distance of 401.47 feet (chord = South 38° 56' 14" East, 398.61 feet record = South 38° 58' 05" East 398.61 feet);
- 6. Thence South 27° 04' 48" East, 31.65 feet to the South line of the Northwest quarter of the Southeast quarter (record = South 27° 06' 40" East, 30.77 feet);

Thence leaving said right of way North 89° 36' 03" West, 60.37 feet (record = North 89° 37' 09" West, 59.55 feet) to the point of beginning.

I/\1547.201\PLD\Post-Trial\Vudgment - Exhibit B 160610 docx

#### Tract 2

That part of the Southeast quarter of the Northeast quarter lying North and West of Fairway View Drive of Section 36, Township 58 North, Range 1 West of the Boise Meridian, Bonner County, Idaho.

#### Tract 3

A tract of land located in a portion of the Southwest quarter of the Southeast quarter of Section 36, Township 58 North, Range 1 West, Boise Meridian, Bonner County, Idaho, more particularly described as follows:

Beginning at the Northwest corner of said Southwest quarter of the Southeast quarter of Section 36; Thence South 89° 36' 03" East 60.37 feet (record = South 89° 37' 09" East,

59.55 feet) to the Westerly right of way of Berry Drive (shown as Olympic Drive on the Plat of the Second Addition to Hidden Lakes); thence along said right of way for the following four (4) courses;

- 1. South 27° 04' 48" East, 299.95 feet (record = South 27° 06' 40" east, 300.83 feet);
- 2. North 62° 55' 12" East, 60.00 feet (record = North 62° 53' 20" East, 60.00 feet);
- 3. North 27° 04' 48" West, 125.34 feet (record = North 27° 06' 40" West, 125.34 feet);
- 4. Thence on a curve to the right having a central angle of 79° 01'27" and a radius of 25.00 feet, for an arc distance of 34.48 feet (chord = North 12° 25' 55" East, 31.81 feet record = North 12° 24' 03" East, 31.81 feet) to a point on the Southerly right of way of Fairway View Drive, as shown on the Plat of First Addition to Hidden Lakes; Thence along said right of way for the following eight (8) courses:
- 1. North 51° 56' 39" East, 74.67 feet (record = North 51° 54' 47" East, 74.67 feet);
- 2. Thence on a curve to the right having a central angle of 99° 26' 33" and a radius of 70.00 feet, for an arc distance of 121.49 feet (chord = South 78° 20' 05" East, 106.81 feet record = South 78° 21' 57" East, 106.81 feet);
- 3. Thence South 28° 36' 48" East, 154.03 feet (record = South 28° 38' 40" East, 154.03 feet);
- 4. Thence on a curve to the right having a central angle of 55° 41' 27" and a radius of 90.00 feet for an arc distance of 87.48 feet (chord = South 00° 46' 05" East, 84.08 feet record = South 00° 47' 56" East, 84.08 feet);
- 5. Thence South 27° 04' 39" West, 170.14 feet;
- 6. Thence on a curve to the right having a central angle of 71° 37′ 11″ and a radius of 60.0 feet, for an arc distance of 75.00 feet (chord = South 08° 43′ 57″ East, 70.21 feet);
- 7. Thence South 44° 32' 32" East, 50.94 feet;
- 8. Thence on a curve to the right having a central angle of 69° 10′ 16″ and a radius of 25.00 feet, for an arc distance of 30.18 feet (chord = South 09° 57′ 24″ East, 28.38 feet record = South 11° 23′ 51″ East, 30.18 feet) to a point on the West right of way of Lower Pack River Road;

Thence Southerly along said right of way for the following four (4) courses:

- 1. on a non-tangential curve to the right having a central angle of 04° 15' 19" and a radius of 1180.00 feet for an arc distance of 87.69 feet (chord = South 22° 30' 38" West, 87.67 feet);
- 2. Thence South 20° 22' 44" West, 114.57 feet;
- 3. Thence on a curve to the left having a central angle of 22° 29. 50" and a radius of 502.65 feet, for an arc distance of 197.36 feet (chord = South 09° 07' 49" West, 196.10 feet);
- 4. Thence South 02° 07' 06" East, 157.81 feet to the Northerly right of way of State Highway No. 200; Thence along the highway right of way, South 77° 42' 28" West, 72.14 feet (record = South 78° 15' 06" West, 71.11 feet);

Thence continuing along the Highway right of way, South 69° 44' 57" West, 262.22 feet (record = South 69° 43' 16" West, 261.65 feet) to the West line of the Southwest quarter of the Southeast quarter of said Section 36; Thence along the West line of the Southwest quarter of the Southeast quarter, North 00° 08' 19" East, 1223.36 feet (record = North 00° 07' 13" East, 1223.17 feet) to the point of beginning.

### Tract 4

A tract of land located in Section 36, Township 58 North, Range 1 West of the Boise Meridian, Bonner County, Idaho, more particularly described as follows:

That portion of said Section 36 lying East of Pack River Road, a county road, Idaho, North of State Highway No. 200, East of Hidden Lakes Subdivision as recorded in Book 4 of Plats, page 64, records of Bonner County, Idaho, West and South of Replat of Blocks 15 and 16 of the Replat of Golden Tee Estates and Golden Tee Estates 1st Addition and unplatted land, according to the plat thereof, recorded in Book 9 of Plats, page 5, records of Bonner County, Idaho, Southwest of Golden Tee Estates 8th Addition, recorded in Book 9 of Plats, page 7, records of Bonner County, and West of the land described as a tract of land in the Southeast Quarter of the Southeast quarter (SE1/4 SE1/4) of Section 36, Township 58 North, Range 1 West of the Boise Meridian, Bonner County, Idaho, more particularly described as follows:

Commencing at a point on the East line of said Section 36, which is N 00° 08' 06" E, 563.94 feet from the Southeast corner of the Section; thence, perpendicular to the East line of the Section, N 89° 51' 54" W, 1103.43 feet to the Southwest corner of Instrument Number 457973 on the Northerly right of way of Highway 200 and the True Point of Beginning; thence, along the Western boundary of Instrument No. 457973, N 01° 25' 02" E, 99.41 feet, to a 5/8 inch rebar and plastic cap stamped PLS 3628; thence S 32° 20' 51" W, 132.00 feet, to a 5/8 inch rebar and plastic cap stamped PLS 3628 on the Northerly right of way of Highway 200; thence, along said right of way, N 79° 54' 11" E, 69.24 feet, to the True Point of Beginning.

#### Parcel 8

Lot 2, Block 3 in GOLDEN TEE ESTATES PLANNED UNIT DEVELOPMENT (PHASE ONE), according to the plat thereof, recorded in Book 6 of Plats, page 108, records of Bonner County, Idaho.

#### Parcel 9

Lot 1, Block 1 of the FIRST ADDITION TO HIDDEN LAKES, according to the plat thereof, recorded in Book 4 of Plats, page 161, records of Bonner County, Idaho.

## Parcel 10

Lot 2, Block 2 of the SECOND ADDITION TO HIDDEN LAKES SUBDIVISION, according to the plat thereof, recorded in Book 5 of Plats, page 58, records of Bonner County, Idaho.

## Parcel 11

Lot 3, Block 2 of the SECOND ADDITION TO HIDDEN LAKES SUBDIVISION, according to the plat thereof, recorded in Book 5 of Plats, page 58, records of Bonner County, Idaho.

#### Parcel 12

Lot 4, Block 2 of the SECOND ADDITION TO HIDDEN LAKES SUBDIVISION, according to the plat thereof, recorded in Book 5 of Plats, page 58, records of Bonner County, Idaho.

## Parcel 13

Lot 5, Block 2 of the SECOND ADDITION TO HIDDEN LAKES SUBDIVISION, according to the plat thereof, recorded in Book 5 of Plats, page 58, records of Bonner County, Idaho.

Lot 14, Block 2 of REPLAT OF GOLDEN TEE ESTATES AND GOLDEN TEE ESTATES 1ST ADDITION AND UNPLATTED LAND, according to the plat thereof, recorded in Book 8 of Plats, page 77, records of Bonner County, Idaho.

## Parcel 15

Lot 15, Block 2 of REPLAT OF GOLDEN TEE ESTATES AND GOLDEN TEE ESTATES IST ADDITION AND UNPLATTED LAND, according to the plat thereof, recorded in Book 8 of Plats, page 77, records of Bonner County, Idaho.

### Parcel 16

Lot 4, Block 7 of REPLAT OF GOLDEN TEE ESTATES AND GOLDEN TEE ESTATES 1<sup>ST</sup> ADDITION AND UNPLATTED LAND, according to the plat thereof, recorded in Book 8 of Plats, page 77, records of Bonner County, Idaho.

#### Parcel 17

Lot 5, Block 4 of GOLDEN TEE ESTATES 4<sup>TH</sup> ADDITION, according to the plat thereof, recorded in Book 8 of Plats, page 80, records of Bonner County, Idaho.

#### Parcel 19

A tract of land located in Section 36, Township 58 North, Range 1 West of the Boise Meridian, Bonner County, Idaho, more particularly described as follows:

That portion of said Section 36 lying East of Golden Tee Estates 8th Addition, recorded in Book 9 of Plats, page 7, records of Bonner County, North of Lot 1A, Block 15, Replat of Blocks 15 and 16 of the Replat of Golden Tee Estates and Golden Tee Estates 1st Addition and unplatted land, according to the plat thereof, recorded in Book 9 of Plats, page 5, records of Bonner County, Idaho, and South and West of Lot 1A, Block 10, all of Block 20 and the road between said Lot 1A, Block 10 and Lot 1, Block 20, REPLAT OF GOLDEN TEE ESTATES AND GOLDEN TEE ESTATES 1ST ADDITION AND UNPLATTED LAND,

according to the plat thereof, recorded in Book 8 of Plats, page 77, records of Bonner County, Idaho.

#### Parcel 20

Lot 1, Block 20; of REPLAT OF GOLDEN TEE ESTATES AND GOLDEN TEE ESTATES IST ADDITION AND UNPLATTED LAND, according to the plat thereof, recorded in Book 8 of Plats, page 77, records of Bonner County, Idaho.

#### Parcel 21

Lot 2, Block 20; of REPLAT OF GOLDEN TEE ESTATES AND GOLDEN TEE ESTATES 1ST ADDITION AND UNPLATTED LAND, according to the plat thereof, recorded in Book 8 of Plats, page 77, records of Bonner County, Idaho.

Lot 3, Block 20; of REPLAT OF GOLDEN TEE ESTATES AND GOLDEN TEE ESTATES 1ST ADDITION AND UNPLATTED LAND, according to the plat thereof, recorded in Book 8 of Plats, page 77, records of Bonner County, Idaho.

## Parcel 23

Lot 11, Block 20; of REPLAT OF GOLDEN TEE ESTATES AND GOLDEN TEE ESTATES 1ST ADDITION AND UNPLATTED LAND, according to the plat thereof, recorded in Book 8 of Plats, page 77, records of Bonner County, Idaho.

## Parcel 24

Lot 12, Block 20; of REPLAT OF GOLDEN TEE ESTATES AND GOLDEN TEE ESTATES 1ST ADDITION AND UNPLATTED LAND, according to the plat thereof, recorded in Book 8 of Plats, page 77, records of Bonner County, Idaho.

## Parcel 25

Lot 13, Block 20; of REPLAT OF GOLDEN TEE ESTATES AND GOLDEN TEE ESTATES 1ST ADDITION AND UNPLATTED LAND, according to the plat thereof, recorded in Book 8 of Plats, page 77, records of Bonner County, Idaho.

## Parcel 26

Lot 14, Block 20; of REPLAT OF GOLDEN TEE ESTATES AND GOLDEN TEE ESTATES 1ST ADDITION AND UNPLATTED LAND, according to the plat thereof, recorded in Book 8 of Plats, page 77, records of Bonner County, Idaho.

### Parcel 27

Lot 16, Block 20; of REPLAT OF GOLDEN TEE ESTATES AND GOLDEN TEE ESTATES 1<sup>ST</sup> ADDITION AND UNPLATTED LAND, according to the plat thereof, recorded in Book 8 of Plats, page 77, records of Bonner County, Idaho.

## Parcel 28

Lot 20A, Block 20, A REPLAT OF LOTS 5 & 6, BLOCK 22 AND LOT 20, BLOCK 20, REPLAT OF GOLDEN TEE ESTATES & GOLDEN TEE ESTATES 1ST ADDITION AND UNPLATTED LAND, according to the plat thereof, recorded in Book 9 of Plats, page 6, records of Bonner County, Idaho.

## Parcel 29

Lot 6A, Block 22, A REPLAT OF LOTS 5 & 6, BLOCK 22 AND LOT 20, BLOCK 20, REPLAT OF GOLDEN TEE ESTATES & GOLDEN TEE ESTATES 1ST ADDITION AND UNPLATTED LAND, according to the plat thereof, recorded in Book 9 of Plats, page 6, records of Bonner County, Idaho.

Lots 5A, Block 22, A REPLAT OF LOTS 5 & 6, BLOCK 22 AND LOT 20, BLOCK 20, REPLAT OF GOLDEN TEE ESTATES & GOLDEN TEE ESTATES IST ADDITION AND UNPLATTED LAND, according to the plat thereof, recorded in Book 9 of Plats, page 6, records of Bonner County, Idaho.

## Parcel 31

Lot 4, Block 22; of REPLAT OF GOLDEN TEE ESTATES AND GOLDEN TEE ESTATES 1<sup>ST</sup> ADDITION AND UNPLATTED LAND, according to the plat thereof, recorded in Book 8 of Plats, page 77, records of Bonner County, Idaho.

#### Parcel 34

Lots 1A, Block 1, REPLAT OF LOTS 1 THROUGH 4, BLOCK 1 AND BLOCK 16A, REPLAT OF BLOCKS 15 & 16 OF THE REPLAT OF GOLDEN TEE ESTATES & GOLDEN TEE ESTATES 1ST ADDITION, according to the plat thereof, recorded in Book 9 of Plats, page 82, records of Bonner County, Idaho.

## Parcel 35

Lots 2A, Block 1, REPLAT OF LOTS 1 THROUGH 4, BLOCK 1 AND BLOCK 16A, REPLAT OF BLOCKS 15 & 16 OF THE REPLAT OF GOLDEN TEE ESTATES & GOLDEN TEE ESTATES 1ST ADDITION, according to the plat thereof, recorded in Book 9 of Plats, page 82, records of Bonner County, Idaho.

#### Parcel 36

Lots 4A, Block 1, REPLAT OF LOTS 1 THROUGH 4, BLOCK 1 AND BLOCK 16A, REPLAT OF BLOCKS 15 & 16 OF THE REPLAT OF GOLDEN TEE ESTATES & GOLDEN TEE ESTATES 1ST ADDITION, according to the plat thereof, recorded in Book 9 of Plats, page 82, records of Bonner County, Idaho.

## Parcel 41

Lot 12, Block 4 of GOLDEN TEE ESTATES 3rd ADDITION, according to the plat thereof, recorded in Book 8 of Plats, page 78, records of Bonner County, Idaho.

## Parcel 42

Lot 11, Block 4 of GOLDEN TEE ESTATES 3rd ADDITION, according to the plat thereof, recorded in Book 8 of Plats, page 78, records of Bonner County, Idaho.

## Parcel 43

Lot 9, Block 4 of GOLDEN TEE ESTATES 3rd ADDITION, according to the plat thereof, recorded in Book 8 of Plats, page 78, records of Bonner County, Idaho.

## Parcel 44

Lot 8, Block 4 of GOLDEN TEE ESTATES 3rd ADDITION, according to the plat thereof, recorded in Book 8 of Plats, page 78, records of Bonner County, Idaho.

Judgment - EXHIBIT B | 6 I:\1547.201\PLD\Post-TrialVadgment - Exhibit B |60610.docx

Lot 7, Block 4 of GOLDEN TEE ESTATES 3rd ADDITION, according to the plat thereof, recorded in Book 8 of Plats, page 78, records of Bonner County, Idaho.

#### Parcel 46

Lot 6, Block 4 of GOLDEN TEE ESTATES 3rd ADDITION, according to the plat thereof, recorded in Book 8 of Plats, page 78, records of Bonner County, Idaho.

#### Parcel 47

Lot 5, Block 4 of GOLDEN TEE ESTATES 3rd ADDITION, according to the plat thereof, recorded in Book 8 of Plats, page 78, records of Bonner County, Idaho.

#### Parcel 48

Lot 4, Block 4 of GOLDEN TEE ESTATES 3rd ADDITION, according to the plat thereof, recorded in Book 8 of Plats, page 78, records of Bonner County, Idaho.

#### Parcel 49

Lot 3, Block 4 of GOLDEN TEE ESTATES 3rd ADDITION, according to the plat thereof, recorded in Book 8 of Plats, page 78, records of Bonner County, Idaho.

## Parcel 50

Lot 2, Block 4 of GOLDEN TEE ESTATES 3rd ADDITION, according to the plat thereof, recorded in Book 8 of Plats, page 78, records of Bonner County, Idaho.

## Parcel 51

Lot 1, Block 4 of GOLDEN TEE ESTATES 3rd ADDITION, according to the plat thereof, recorded in Book 8 of Plats, page 78, records of Bonner County, Idaho.

## Parcel 52

Lot 14, Block 1 of GOLDEN TEE ESTATES 3rd ADDITION, according to the plat thereof, recorded in Book 8 of Plats, page 78, records of Bonner County, Idaho.

## Parcel 53

Lot 13, Block 1 of GOLDEN TEE ESTATES 3rd ADDITION, according to the plat thereof, recorded in Book 8 of Plats, page 78, records of Bonner County, Idaho.

Lot 12, Block 1 of GOLDEN TEE ESTATES 3rd ADDITION, according to the plat thereof, recorded in Book 8 of Plats, page 78, records of Bonner County, Idaho.

## Parcel 55

Lot 11, Block 1 of GOLDEN TEE ESTATES 3rd ADDITION, according to the plat thereof, recorded in Book 8 of Plats, page 78, records of Bonner County, Idaho.

## Parcel 56

Lot 10, Block 1 of GOLDEN TEE ESTATES 3rd ADDITION, according to the plat thereof, recorded in Book 8 of Plats, page 78, records of Bonner County, Idaho.

## Parcel 57

Lot 9, Block 1 of GOLDEN TEE ESTATES 3rd ADDITION, according to the plat thereof, recorded in Book 8 of Plats, page 78, records of Bonner County, Idaho.

#### Parcel 58

Lot 8, Block 1 of GOLDEN TEE ESTATES 3rd ADDITION, according to the plat thereof, recorded in Book 8 of Plats, page 78, records of Bonner County, Idaho.

## Parcel 60

Lot 8, Block 3 of GOLDEN TEE ESTATES 3rd ADDITION, according to the plat thereof, recorded in Book 8 of Plats, page 78, records of Bonner County, Idaho.

#### Parcel 61

Lot 7, Block 3 of GOLDEN TEE ESTATES 3rd ADDITION, according to the plat thereof, recorded in Book 8 of Plats, page 78, records of Bonner County, Idaho.

## Parcel 63

Lot 5, Block 3 of GOLDEN TEE ESTATES 3rd ADDITION, according to the plat thereof, recorded in Book 8 of Plats, page 78, records of Bonner County, Idaho.

## Parcel 64

Lot 4, Block 3 of GOLDEN TEE ESTATES 3rd ADDITION, according to the plat thereof, recorded in Book 8 of Plats, page 78, records of Bonner County, Idaho.

Lot 3, Block 3 of GOLDEN TEE ESTATES 3rd ADDITION, according to the plat thereof, recorded in Book 8 of Plats, page 78, records of Bonner County, Idaho.

#### Parcel 66

Lot 2, Block 3 of GOLDEN TEE ESTATES 3rd ADDITION, according to the plat thereof, recorded in Book 8 of Plats, page 78, records of Bonner County, Idaho.

## Parcel 68

All that portion of Government Lots 2, 3, 4, 5, 6, 7 8 and 9; the Southwest Quarter of the Northeast Quarter; and the South half of the Northwest quarter of Section 2, Township 57 North, Range 1 West of the Boise Meridian, Bonner County, Idaho, lying South of State Highway No. 200 and lying North and East of the Northern Pacific Railroad (now Montana Rail Link) right of way.

LESS that portion of Section 2, Township 57 North, Range 1 West of the Boise Meridian, Bonner County, Idaho, being that property described in Instrument No. 592059 and more particularly described as follows:

Beginning at a right of way monument on the South right of way of State Highway No. 200, from which the Northwest corner of said Section 2 bears North 25° 54' 43" West, 798.00 feet (record = North 26° 28' 08" West, 798.11 feet; Thence along the South right of way of the Highway, North 68° 35' 39" East, 266.10 feet; Thence continuing along the Highway right of way, on a curve to the left (radial bearing = North 14° 03' 28" West) having a central angle of 00° 08' 55" and a radius of 5799.58 feet for an arc distance of 15.03 feet (chord = North 75° 52' 05" East, 15.03 feet - total distance along right of way from point of beginning

281.13 feet - record = 281.13 feet); Thence leaving said right of way South 00° 04′ 10" West, 725.53 feet; Thence North 89° 14′ 40" West, 330.00 feet; Thence North 00° 03′ 26" West 607.20 feet, to the Southerly right of way of State Highway No. 200; Thence along said right of way North 79° 11′ 55" East, 70.38 feet to the true point of beginning.

EXCEPTING therefrom all of the above described properties, any portion lying within the bounds of the following plats:

Replat of Golden Tee Estates and Golden Tee Estates 1st Addition and Unplatted land, recorded in Book 8 of Plats, Page 77.

Golden Tee Estates 2nd Addition, recorded in Book 8 of Plats, Page 79,

Golden Tee Estates 3rd Addition, recorded in Book 8 of Plats, Page 78,

Golden Tee Estates 4th Addition, recorded in Book 8 of Plats, Page 80,

Golden Tee Estates 5th Addition, recorded in Book 8 of Plats, Page 81, and

Golden Tee Estates 7th Addition, recorded in Book 9 of Plats, Page 13, all in the records of

Bonner County, Idaho.

#### Parcel 69

All that portion of Government Lot 4 in Section 31, Township 58 North, Range 1 East, Boise Meridian, Bonner County, Idaho, lying South of State Highway 200.

That portion of Government Lots 5, 6, 9, and 10; the Southeast quarter of the Northwest quarter; and the East half of the Southwest quarter; all in Section 6, Township 57 North, Range 1 East of the Boise Meridian, Bonner County, Idaho lying East GOLDEN TEE ESTATES 4<sup>TH</sup> ADDITION, according to the plat thereof, recorded in Book 8 of Plats, page 80, records of Bonner County, Idaho, East of GOLDEN TEE ESTATES 5<sup>TH</sup> ADDITION, according to the plat thereof, recorded in Book 8 of Plats, page 81, records of Bonner County, Idaho, North of GOLDEN TEE ESTATES 7<sup>TH</sup> ADDITION, according to the plat thereof, recorded in Book 9 of Plats, page 13, records of Bonner County, Idaho and North of GOLDEN TEE ESTATES 6<sup>TH</sup> ADDITION, according to the plat thereof, recorded in Book 8 of Plats, page 82, records of Bonner County, Idaho.

LESS that property described in Instrument No. 22533, records of Bonner County, Idaho, and described as follows: Beginning at the North quarter corner of said Section 6, Township 57 North, Range 1 East of the Boise Meridian, Bonner County, Idaho; Thence South 1669.70 feet to Pack River and the True Point of Beginning; Thence South 66° 47' West, 203 feet; Thence South 69° 54' West 165.3 feet; Thence South 79° 56' West, 242.5 feet; Thence South 01° 11' East, 146 feet; Thence South 25° 18' East, 118.20 feet; Thence South 54° 29' East, 137.2 feet; Thence South 68° 10' East, 267.1 feet; Thence North 535.6 feet to a point 1669.7 feet South of the North quarter corner of Section 6.

LESS a tract of land in Government Lot 6 and the Southeast quarter of the Northwest quarter of Section 6, Township 57 North, Range 1 East of the Boise Meridian, Bonner County, Idaho, being that property identified as Tract No. Q-1755-2 in Instrument No. 42975 and more particularly described as follows:

Beginning at a point on the Southerly right of way of State Highway No. 200 which is South 55° 03' 21" East, 2460.29 feet from the Northwest corner of said Section 6 (record South 55° 14° East, 2451.3); Thence South 14° 53°00" East, 223.22 feet (record); Thence South 04° 43' 00" East, 640.00 feet (record); Thence South 30° 48' 00" East, 430.00 feet (record); Thence South 30° 28' 00" East, 387.49 feet (record = 500 feet plus or minus) to the East line of the Southeast quarter of the Northwest quarter of said Section 6.

TOGETHER WITH any portion of the Old Highway right of way abandonment described in that certain Quitclaim Deed, executed by the State of Idaho. As Instrument No.696025 and recorded on January 11, 2006, lying within the bounds of the above described property.

### Parcel 71

That portion of Government Lots 10 and 11; and the East half of the Southwest quarter; all in Section 6, Township 57 North, Range 1 East of the Boise Meridian, Bonner County, Idaho lying South of GOLDEN TEE ESTATES 5<sup>TH</sup> ADDITION, according to the plat thereof, recorded in Book 8 of Plats, page 81, records of Bonner County, Idaho, South of GOLDEN TEE ESTATES 7<sup>TH</sup> ADDITION, according to the plat thereof, recorded in Book 9 of Plats, page 13, records of Bonner County, Idaho and South of GOLDEN TEE ESTATES 6<sup>TH</sup> ADDITION, according to the plat thereof, recorded in Book 8 of Plats, page 82, records of Bonner County, Idaho.

# Parcel 72

Lot 2, Block 2 of GOLDEN TEE ESTATES 2<sup>nd</sup> ADDITION, according to the plat thereof, recorded in Book 8 of Plats, page 79, records of Bonner County, Idaho.

# Parcel 73

Lot 3, Block 2 of GOLDEN TEE ESTATES 2<sup>nd</sup> ADDITION, according to the plat thereof, recorded in Book 8 of Plats, page 79, records of Bonner County, Idaho.

Lot 5, Block 2 of GOLDEN TEE ESTATES 2<sup>nd</sup> ADDITION, according to the plat thereof, recorded in Book 8 of Plats, page 79, records of Bonner County, Idaho.

### Parcel 75

Lot 8, Block 2 of GOLDEN TEE ESTATES 2<sup>nd</sup> ADDITION, according to the plat thereof, recorded in Book 8 of Plats, page 79, records of Bonner County, Idaho.

# Parcel 76

Lot 8, Block 1 of GOLDEN TEE ESTATES 2<sup>nd</sup> ADDITION, according to the plat thereof, recorded in Book 8 of Plats, page 79, records of Bonner County, Idaho.

# Parcel 77

Lot 7, Block 1 of GOLDEN TEE ESTATES 2<sup>nd</sup> ADDITION, according to the plat thereof, recorded in Book 8 of Plats, page 79, records of Bonner County, Idaho.

### Parcel 78

Lot 6, Block 1 of GOLDEN TEE ESTATES 2<sup>nd</sup> ADDITION, according to the plat thereof, recorded in Book 8 of Plats, page 79, records of Bonner County, Idaho.

# Parcel 79

Lot 5, Block 1 of GOLDEN TEE ESTATES 2<sup>nd</sup> ADDITION, according to the plat thereof, recorded in Book 8 of Plats, page 79, records of Bonner County, Idaho.

### Parcel 80

Lot 4, Block 1 of GOLDEN TEE ESTATES 2<sup>nd</sup> ADDITION, according to the plat thereof, recorded in Book 8 of Plats, page 79, records of Bonner County, Idaho.

# Parcel 81

Lot 2, Block 1 of GOLDEN TEE ESTATES 2<sup>nd</sup> ADDITION, according to the plat thereof, recorded in Book 8 of Plats, page 79, records of Bonner County, Idaho.

### Parcel 82

Lot 1, Block 1 of GOLDEN TEE ESTATES 2<sup>nd</sup> ADDITION, according to the plat thereof, recorded in Book 8 of Plats, page 79, records of Bonner County, Idaho.

Lot 9, Block 1 of GOLDEN TEE ESTATES 2nd ADDITION, according to the plat thereof, recorded in Book 8 of Plats, page 79, records of Bonner County, Idaho.

# Parcel 84

Lot 9, Block 2 of GOLDEN TEE ESTATES 2<sup>nd</sup> ADDITION, according to the plat thereof, recorded in Book 8 of Plats, page 79, records of Bonner County, Idaho.

### Parcel 85

Lot 1, Block 2 of GOLDEN TEE ESTATES 3rd ADDITION, according to the plat thereof, recorded in Book 8 of Plats, page 78, records of Bonner County, Idaho.

# Parcel 86

Lot 5, Block t of GOLDEN TEE ESTATES 3<sup>rd</sup> ADDITION, according to the plat thereof, recorded in Book 8 of Plats, page 78, records of Bonner County, Idaho.

### Parcel 87

Lot 10, Block 7 of GOLDEN TEE ESTATES 3<sup>rd</sup> ADDITION, according to the plat thereof, recorded in Book 8 of Plats, page 78, records of Bonner County, Idaho.

# Parcel 88

Lot 1, Block 8 of GOLDEN TEE ESTATES 3rd ADDITION, according to the plat thereof, recorded in Book 8 of Plats, page 78, records of Bonner County, Idaho.

# Parcel 89

Lot 4, Block 8 of GOLDEN TEE ESTATES 3rd ADDITION, according to the plat thereof, recorded in Book 8 of Plats, page 78, records of Bonner County, Idaho.

### Parcel 90

Lot 2, Block 8 of GOLDEN TEE ESTATES 3<sup>rd</sup> ADDITION, according to the plat thereof, recorded in Book 8 of Plats, page 78, records of Bonner County, Idaho.

# Parcel 92

Lot 6, Block 8 of GOLDEN TEE ESTATES 3rd ADDITION, according to the plat thereof, recorded in Book 8 of Plats, page 78, records of Bonner County, Idaho.

Lot 6, Block 7 of GOLDEN TEE ESTATES 3<sup>rd</sup> ADDITION, according to the plat thereof, recorded in Book 8 of Plats, page 78, records of Bonner County, Idaho.

# Parcel 94

Lot 2, Block 5 of GOLDEN TEE ESTATES 3<sup>rd</sup> ADDITION, according to the plat thereof, recorded in Book 8 of Plats, page 78, records of Bonner County, Idaho.

# Parcel 95

Lot 1, Block 5 of GOLDEN TEE ESTATES 3<sup>rd</sup> ADDITION, according to the plat thereof, recorded in Book 8 of Plats, page 78, records of Bonner County, Idaho.

### Parcel 96

Lot 10, Block 4 of GOLDEN TEE ESTATES 3<sup>rd</sup> ADDITION, according to the plat thereof, recorded in Book 8 of Plats, page 78, records of Bonner County, Idaho.

### Parcel 97

Lot 17, Block I of GOLDEN TEE ESTATES 3<sup>rd</sup> ADDITION, according to the plat thereof, recorded in Book 8 of Plats, page 78, records of Bonner County, Idaho.

# Parcel 98

Lot 16, Block 1 of GOLDEN TEE ESTATES 3<sup>rd</sup> ADDITION, according to the plat thereof, recorded in Book 8 of Plats, page 78, records of Bonner County, Idaho.

### Parcel 99

Lot 4, Block 6 of GOLDEN TEE ESTATES 3rd ADDITION, according to the plat thereof, recorded in Book 8 of Plats, page 78, records of Bonner County, Idaho.

# Parcel 100

Lot 3, Block 6 of GOLDEN TEE ESTATES 3rd ADDITION, according to the plat thereof, recorded in Book 8 of Plats, page 78, records of Bonner County, Idaho.

### Parcel 101

Lot 15, Block 1 of GOLDEN TEE ESTATES 3<sup>rd</sup> ADDITION, according to the plat thereof, recorded in Book 8 of Plats, page 78, records of Bonner County, Idaho.

Lot 6, Block 10 of GOLDEN TEE ESTATES 3<sup>rd</sup> ADDITION, according to the plat thereof, recorded in Book 8 of Plats, page 78, records of Bonner County, Idaho.

### Parcel 103

Lot 10, Block 10 of GOLDEN TEE ESTATES 3<sup>rd</sup> ADDITION, according to the plat thereof, recorded in Book 8 of Plats, page 78, records of Bonner County, Idaho.

### Parcel 104

Lot 2, Block 11 of GOLDEN TEE ESTATES 3<sup>rd</sup> ADDITION, according to the plat thereof, recorded in Book 8 of Plats, page 78, records of Bonner County, Idaho.

### Parcel 105

Lot 3, Block 9 of GOLDEN TEE ESTATES 3rd ADDITION, according to the plat thereof, recorded in Book 8 of Plats, page 78, records of Bonner County, Idaho.

# Parcel 106

Lot 8, Block 5 of GOLDEN TEE ESTATES 3<sup>rd</sup> ADDITION, according to the plat thereof, recorded in Book 8 of Plats, page 78, records of Bonner County, Idaho.

# Parcel 107

Lot 6, Block 1 of GOLDEN TEE ESTATES 3rd ADDITION, according to the plat thereof, recorded in Book 8 of Plats, page 78, records of Bonner County, Idaho.

# Parcel 108

Lot 5, Block 9 of GOLDEN TEE ESTATES 3rd ADDITION, according to the plat thereof, recorded in Book 8 of Plats, page 78, records of Bonner County, Idaho.

# Parcel 109

Lot 10, Block 9 of GOLDEN TEE ESTATES 3<sup>rd</sup> ADDITION, according to the plat thereof, recorded in Book 8 of Plats, page 78, records of Bonner County, Idaho.

# Parcel 110

Lot 6, Block I of GOLDEN TEE ESTATES 4<sup>TH</sup> ADDITION, according to the plat thereof, recorded in Book 8 of Plats, page 80, records of Bonner County, Idaho.

Lot 1, Block 5 of GOLDEN TEE ESTATES 4<sup>TH</sup> ADDITION, according to the plat thereof, recorded in Book 8 of Plats, page 80, records of Bonner County, Idaho.

# Parcel 114

Lot 3, Block 4 of GOLDEN TEE ESTATES 4<sup>TH</sup> ADDITION, according to the plat thereof, recorded in Book 8 of Plats, page 80, records of Bonner County, Idaho.

### Parcel 115

Lot 6, Block 4 of GOLDEN TEE ESTATES 4<sup>TH</sup> ADDITION, according to the plat thereof, recorded in Book 8 of Plats, page 80, records of Bonner County, Idaho.

# Parcel 116

Lot 8, Block 4 of GOLDEN TEE ESTATES 4<sup>TH</sup> ADDITION, according to the plat thereof, recorded in Book 8 of Plats, page 80, records of Bonner County, Idaho.

# Parcel 117

Lot 9, Block 4 of GOLDEN TEE ESTATES 4<sup>TH</sup> ADDITION, according to the plat thereof, recorded in Book 8 of Plats, page 80, records of Bonner County, Idaho.

# Parcel 118

Lot 2, Block 4 of GOLDEN TEE ESTATES 4<sup>TH</sup> ADDITION, according to the plat thereof, recorded in Book 8 of Plats, page 80, records of Bonner County, Idaho.

### Parcel 119

Lot 1, Block 4 of GOLDEN TEE ESTATES 4<sup>TH</sup> ADDITION, according to the plat thereof, recorded in Book 8 of Plats, page 80, records of Bonner County, Idaho.

# Parcel 120

Lot 1, Block 3 of GOLDEN TEE ESTATES 4<sup>TH</sup> ADDITION, according to the plat thereof, recorded in Book 8 of Plats, page 80, records of Bonner County, Idaho.

# Parcel 122

Lot 1, Block 1 of GOLDEN TEE ESTATES 4<sup>TH</sup> ADDITION, according to the plat thereof, recorded in Book 8 of Plats, page 80, records of Bonner County, Idaho.

Lot 1, Block 1, GOLDEN TEE ESTATES 5<sup>TH</sup> ADDITION, according to the plat thereof, recorded in Book 8 of Plats, page 81, records of Bonner County, Idaho.

#### Parcel 124

Lot 5, Block 1, GOLDEN TEE ESTATES 5<sup>TH</sup> ADDITION, according to the plat thereof, recorded in Book 8 of Plats, page 81, records of Bonner County, Idaho.

# Parcel 125

Lot 7, Block 1, GOLDEN TEE ESTATES 5<sup>TH</sup> ADDITION, according to the plat thereof, recorded in Book 8 of Plats, page 81, records of Bonner County, Idaho.

### Parcel 126

Lot 9, Block 1, GOLDEN TEE ESTATES 5<sup>TH</sup> ADDITION, according to the plat thereof, recorded in Book 8 of Plats, page 81, records of Bonner County, Idaho.

### Parcel 127

Lot 11, Block 2, GOLDEN TEE ESTATES 5<sup>TH</sup> ADDITION, according to the plat thereof, recorded in Book 8 of Plats, page 81, records of Bonner County, Idaho.

# Parcel 128

Lot 9, Block 2, GOLDEN TEE ESTATES 5<sup>TH</sup> ADDITION, according to the plat thereof, recorded in Book 8 of Plats, page 81, records of Bonner County, Idaho.

# Parcel 129

Lot 8, Block 2, GOLDEN TEE ESTATES 5<sup>TH</sup> ADDITION, according to the plat thereof, recorded in Book 8 of Plats, page 81, records of Bonner County, Idaho.

# Parcel 130

Lot 5, Block 2, GOLDEN TEE ESTATES 5<sup>TH</sup> ADDITION, according to the plat thereof, recorded in Book 8 of Plats, page 81, records of Bonner County, Idaho.

# Parcel 131

Lot 1, Block 2, GOLDEN TEE ESTATES 5<sup>TH</sup> ADDITION, according to the plat thereof, recorded in Book 8 of Plats, page 81, records of Bonner County, Idaho.

Lot 6, Block 1, GOLDEN TEE ESTATES 5<sup>TH</sup> ADDITION, according to the plat thereof, recorded in Book 8 of Plats, page 81, records of Bonner County, Idaho.

### Parcel 133

Lot 3, Block 2, GOLDEN TEE ESTATES 5<sup>TH</sup> ADDITION, according to the plat thereof, recorded in Book 8 of Plats, page 81, records of Bonner County, Idaho.

# Parcel 134

Lot 4, Block 4 of GOLDEN TEE ESTATES 6<sup>TH</sup> ADDITION, according to the plat thereof, recorded in Book 8 of Plats, page 82, records of Bonner County, Idaho.

### Parcel 135

Lot 3, Block 4 of GOLDEN TEE ESTATES 6<sup>TH</sup> ADDITION, according to the plat thereof, recorded in Book 8 of Plats, page 82, records of Bonner County, Idaho.

# Parcel 136

Lot 2, Block 4 of GOLDEN TEE ESTATES 6<sup>TH</sup> ADDITION, according to the plat thereof, recorded in Book 8 of Plats, page 82, records of Bonner County, Idaho.

# Parcel 137

Lot 1, Block 3 of GOLDEN TEE ESTATES 6<sup>TH</sup> ADDITION, according to the plat thereof, recorded in Book 8 of Plats, page 82, records of Bonner County, Idaho.

# Parcel 138

Lot 4, Block 2 of GOLDEN TEE ESTATES 6<sup>TH</sup> ADDITION, according to the plat thereof, recorded in Book 8 of Plats, page 82, records of Bonner County, Idaho.

# Parcel 139

Lot 3, Block 2 of GOLDEN TEE ESTATES 6<sup>TH</sup> ADDITION, according to the plat thereof, recorded in Book 8 of Plats, page 82, records of Bonner County, Idaho.

### Parcel 140

Lot 2, Block 2 of GOLDEN TEE ESTATES 6<sup>TH</sup> ADDITION, according to the plat thereof, recorded in Book 8 of Plats, page 82, records of Bonner County, Idaho.

Lot 5, Block 4 of GOLDEN TEE ESTATES 6<sup>TH</sup> ADDITION, according to the plat thereof, recorded in Book 8 of Plats, page 82, records of Bonner County, Idaho.

### Parcel 142

Lot 1, Block 4 of GOLDEN TEE ESTATES 6<sup>TH</sup> ADDITION, according to the plat thereof, recorded in Book 8 of Plats, page 82, records of Bonner County, Idaho.

# Parcel 143

Lot 5, Block 2 of GOLDEN TEE ESTATES 6<sup>TH</sup> ADDITION, according to the plat thereof, recorded in Book 8 of Plats, page 82, records of Bonner County, Idaho.

# Parcel 144

Lot 8, Block 1 of GOLDEN TEE ESTATES 6<sup>TH</sup> ADDITION, according to the plat thereof, recorded in Book 8 of Plats, page 82, records of Bonner County, Idaho.

# Parcel 145

Lot 2, Block 1 of GOLDEN TEE ESTATES 6<sup>TH</sup> ADDITION, according to the plat thereof, recorded in Book 8 of Plats, page 82, records of Bonner County, Idaho.

# Parcel 146

Lot 1, Block 1 of GOLDEN TEE ESTATES 7<sup>TH</sup> ADDITION, according to the plat thereof, recorded in Book 9 of Plats, page 13, records of Bonner County, Idaho.

### Parcel 147

Lot 2, Block 1 of GOLDEN TEE ESTATES 7<sup>TH</sup> ADDITION, according to the plat thereof, recorded in Book 9 of Plats, page 13, records of Bonner County, Idaho.

# Parcel 148

Lot 1, Block 2 of GOLDEN TEE ESTATES 7<sup>TH</sup> ADDITION, according to the plat thereof, recorded in Book 9 of Plats, page 13, records of Bonner County, Idaho.

# Parcel 149

Lot 2, Block 2 of GOLDEN TEE ESTATES 7<sup>TH</sup> ADDITION, according to the plat thereof, recorded in Book 9 of Plats, page 13, records of Bonner County, Idaho.

Lot 4, Block 2 of GOLDEN TEE ESTATES 7<sup>TH</sup> ADDITION, according to the plat thereof, recorded in Book 9 of Plats, page 13, records of Bonner County, Idaho.

#### Parcel 151

Lot 6, Block 2 of GOLDEN TEE ESTATES 7<sup>TH</sup> ADDITION, according to the plat thereof, recorded in Book 9 of Plats, page 13, records of Bonner County, Idaho.

# Parcel 152

Lot 5, Block 2 of GOLDEN TEE ESTATES 7<sup>TH</sup> ADDITION, according to the plat thereof, recorded in Book 9 of Plats, page 13, records of Bonner County, Idaho.

### Parcel 153

Lot 8, Block 2 of GOLDEN TEE ESTATES 7<sup>TH</sup> ADDITION, according to the plat thereof, recorded in Book 9 of Plats, page 13, records of Bonner County, Idaho.

### Parcel 154

Lot 9, Block 2 of GOLDEN TEE ESTATES 7<sup>TH</sup> ADDITION, according to the plat thereof, recorded in Book 9 of Plats, page 13, records of Bonner County, Idaho.

# Parcel 155

Lot 7, Block 1 of GOLDEN TEE ESTATES 7<sup>TH</sup> ADDITION, according to the plat thereof, recorded in Book 9 of Plats, page 13, records of Bonner County, Idaho.

# Parcel 156

Lot 5, Block 1 of GOLDEN TEE ESTATES 7<sup>TH</sup> ADDITION, according to the plat thereof, recorded in Book 9 of Plats, page 13, records of Bonner County, Idaho.

### Parcel 157

Lot 6, Block 1 of GOLDEN TEE ESTATES 7<sup>TH</sup> ADDITION, according to the plat thereof, recorded in Book 9 of Plats, page 13, records of Bonner County, Idaho.

# Parcel 158

Lot 3, Block 1 of GOLDEN TEE ESTATES  $7^{TH}$  ADDITION, according to the plat thereof, recorded in Book 9 of Plats, page 13, records of Bonner County, Idaho.

#### Tract 1

Block 5A of REPLAT OF GOLDEN TEE ESTATES AND GOLDEN TEE ESTATES 1<sup>ST</sup> ADDITION AND UNPLATTED LAND, according to the plat thereof, recorded in Book 8 of Plats, page 77, records of Bonner County, Idaho.

#### Tract 2

Lot 3A, Block 12 of REPLAT OF GOLDEN TEE ESTATES AND GOLDEN TEE ESTATES 1<sup>ST</sup> ADDITION AND UNPLATTED LAND, according to the plat thereof, recorded in Book 8 of Plats, page 77, records of Bonner County, Idaho.

#### Tract 3

Lot 1A, Block 15 of A REPLAT OF BLOCKS 15 AND 16 OF THE REPLAT OF GOLDEN TEE ESTATES & GOLDEN TEE ESTATES 1<sup>ST</sup> ADDITION AND UNPLATTED LAND, according to the plat thereof, recorded in Book 9 of Plats, page 5, records of Bonner County, Idaho.

#### Tract 4

Block 16A of A REPLAT OF BLOCKS 15 AND 16 OF THE REPLAT OF GOLDEN TEE ESTATES & GOLDEN TEE ESTATES 1<sup>ST</sup> ADDITION AND UNPLATTED LAND, according to the plat thereof, recorded in Book 9 of Plats, page 5, records of Bonner County, Idaho.

#### Tract 5

Lot 1A, Block 12 of REPLAT OF GOLDEN TEE ESTATES AND GOLDEN TEE ESTATES 1st ADDITION AND UNPLATTED LAND, according to the plat thereof, recorded in Book 8 of Plats, page 77, records of Bonner County, Idaho.

#### Tract 6

Lot 1A, Block 11 of REPLAT OF GOLDEN TEE ESTATES AND GOLDEN TEE ESTATES 1<sup>ST</sup> ADDITION AND UNPLATTED LAND, according to the plat thereof, recorded in Book 8 of Plats, page 77, records of Bonner County, Idaho.

### Tract 7

Lot 2A, Block 12 of REPLAT OF GOLDEN TEE ESTATES AND GOLDEN TEE ESTATES 1<sup>ST</sup> ADDITION AND UNPLATTED LAND, according to the plat thereof, recorded in Book 8 of Plats, page 77, records of Bonner County, Idaho.

### Tract 8

Lot 2A, Block 15 of A REPLAT OF BLOCKS 15 AND 16 OF THE REPLAT OF GOLDEN TEE ESTATES & GOLDEN TEE ESTATES 1<sup>ST</sup> ADDITION AND UNPLATTED LAND, according to the plat thereof, recorded in Book 9 of Plats, page 5, records of Bonner County, Idaho.

### Tract 9

Lot 1, Block 14A of REPLAT OF GOLDEN TEE ESTATES AND GOLDEN TEE ESTATES 1<sup>ST</sup> ADDITION AND UNPLATTED LAND, according to the plat thereof, recorded in Book 8 of Plats, page 77, records of Bonner County, Idaho.

### Tract 10

Lot 1, Block 17 of REPLAT OF GOLDEN TEE ESTATES AND GOLDEN TEE ESTATES 1<sup>ST</sup> ADDITION AND UNPLATTED LAND, according to the plat thereof, recorded in Book 8 of Plats, page 77, records of Bonner County, Idaho.

### Tract 11

Block 18 of REPLAT OF GOLDEN TEE ESTATES AND GOLDEN TEE ESTATES 1<sup>ST</sup> ADDITION AND UNPLATTED LAND, according to the plat thereof, recorded in Book 8 of Plats, page 77, records of Bonner County, Idaho.

Judgment - EXHIBIT B | 20

I:\1547.201\PLD\Post-Trial\Undgment - Exhibit B 160610.docx

#### Tract 12

All that portion of the Southeast Quarter in Section 36, Township 58 North, Range 1 West, Boise Meridian, Bonner County, Idaho, lying South of State Highway 200 and lying Easterly of Lot 1, Block 17 of REPLAT OF GOLDEN TEE ESTATES AND GOLDEN TEE ESTATES 1<sup>ST</sup> ADDITION AND UNPLATTED LAND, according to the plat thereof, recorded in Book 8 of Plats, page 77, records of Bonner County, Idaho.

# LESS the following described property:

A tract of land in the Southeast quarter of Section 36, Township 58 North, Range 1 West of the Boise Meridian, Bonner County, Idaho, being that property described in Instrument No. 92981, records of Bonner County, Idaho and more particularly described as follows:

Commencing at the Southeast corner of said Section 36; Thence along the East line of Section 36, North 00° 08' 06" East, 460.00 feet; Thence perpendicular to the East line of the Section, North 89° 51' 54" West, 568.00 feet to the true point of beginning; Thence South 47° 08' 06" West, 250.00 feet; Thence South 42° 51' 54" East, 348.50 feet; Thence North 47°48' 06" East, 250.00 feet; Thence North 42° 51' 54" West, 348.50 feet to the true point of beginning.

### Parcel 177

# Tract 1

Alpenrose Lane and that portion of North Idaho Club Drive as shown on the plat of REPLAT OF GOLDEN TEE ESTATES AND GOLDEN TEE ESTATES 1<sup>ST</sup> ADDITION AND UNPLATTED LAND, according to the plat thereof, recorded in Book 8 of Plats, page 77, records of Bonner County, Idaho, lying within Section 36, Township 58 North Range 1 West of the Boise Meridian, Bonner County, Idaho and said North Idaho Club Drive as shown on GOLDEN TEE ESTATES 8TH ADDITION, according to the plat thereof, recorded in Book 9 of Plats, page 7, records of Bonner County, Idaho.

### Tract 2

Golden Tee Drive, now Gracie Lane, as shown on the plat of GOLDEN TEE ESTATES 1<sup>ST</sup> ADDITION PLANNED UNIT DEVELOPMENT (PHASE TWO), according to the plat thereof, recorded in Book 6 of Plats, Page 114, records of Bonner County, Idaho.

### Tract 3

That portion of Jim Brown Way as shown on the plat of REPLAT OF GOLDEN TEE ESTATES AND GOLDEN TEE ESTATES 1<sup>ST</sup> ADDITION AND UNPLATTED LAND, according to the plat thereof, recorded in Book 8 of Plats, page 77, records of Bonner County, Idaho, lying within Section 36, Township 58 North Range 1 West of the Boise Meridian, Bonner County, Idaho.

# Tract 4

That portion of Jim Brown Way as shown on the plat of GOLDEN TEE ESTATES 1<sup>ST</sup> ADDITION PLANNED UNIT DEVELOPMENT (PHASE TWO), according to the plat thereof, recorded in Book 6 of Plats, Page 114, records of Bonner County, Idaho, excepting any portion lying with REPLAT OF GOLDEN TEE ESTATES AND GOLDEN TEE ESTATES 1<sup>ST</sup> ADDITION AND UNPLATTED LAND, according to the plat thereof, recorded in Book 8 of Plats, page 77, records of Bonner County, Idaho, being between the Easterly extensions of the North boundary of Lot 2, Block 6 and the South boundary of Lot 3, Block 7 of said GOLDEN TEE ESTATES 1<sup>ST</sup> ADDITION PLANNED UNIT DEVELOPMENT (PHASE TWO).

### Tract 5

The parcel labelled Road Lot named South Idaho Club Drive lying between Lot 1, Block 17 and Block 18 of REPLAT OF GOLDEN TEE ESTATES AND GOLDEN TEE ESTATES 1<sup>ST</sup> ADDITION AND UNPLATTED LAND, according to the plat thereof, recorded in Book 8 of Plats, page 77, records of Bonner County, Idaho, lying South of State Highway 200.

#### Tract 6

The private roads named South Idaho Club Drive and Wildflower Way shown on GOLDEN TEE ESTATES 2<sup>nd</sup> ADDITION, according to the plat thereof, recorded in Book 8 of Plats, page 79, records of Bonner County, Idaho.

#### Tract 7

The private roads named South Idaho Club Drive, Whitecloud Drive, Nighthawk Lane, Trappers Loop, Pickeroon Lane, Timber Grove Lane and Green Monarch Lane as shown on GOLDEN TEE ESTATES 3<sup>rd</sup> ADDITION, according to the plat thereof, recorded in Book 8 of Plats, page 78, records of Bonner County, Idaho.

#### Tract 8

The private roads named Green Monarch Lane, Wildridge Way, Brightwater Lane and North Star Lane as shown on GOLDEN TEE ESTATES 4<sup>TH</sup> ADDITION, according to the plat thereof, recorded in Book 8 of Plats, page 80, records of Bonner County, Idaho and Forest Highland Drive as shown on GOLDEN TEE ESTATES 7<sup>TH</sup> ADDITION, according to the plat thereof, recorded in Book 9 of Plats, page 13, records of Bonner County, Idaho.

### Tract 9

The private roads named South Idaho Club Drive as shown on GOLDEN TEE ESTATES 5<sup>TH</sup> ADDITION, according to the plat thereof, recorded in Book 8 of Plats, page 81, records of Bonner County, Idaho.

# Tract 10

The private roads named South Idaho Club Drive, Greatwater Circle and Lunch Peak Lane as shown on GOLDEN TEE ESTATES 6<sup>TH</sup> ADDITION, according to the plat thereof, recorded in Book 8 of Plats, page 82, records of Bonner County, Idaho.

#### Tract 11

The private roads named Hidden Lakes Drive, Waterdance Way, Oxbow Road and Clubhouse Way as shown and described on REPLAT OF GOLDEN TEE ESTATES AND GOLDEN TEE ESTATES 1<sup>ST</sup> ADDITION AND UNPLATTED LAND, according to the plat thereof, recorded in Book 8 of Plats, page 77, records of Bonner County, Idaho, and including those portions of Clubhouse Way, which is named Hidden Lakes Drive, above, and Clubhouse Lane, which is named Clubhouse Way, first above, on GOLDEN TEE ESTATES 1<sup>ST</sup> ADDITION PLANNED UNIT DEVELOPMENT (PHASE TWO), according to the plat thereof, recorded in Book 6 of Plats, Page 114, records of Bonner County, Idaho, which may be or may not be described and included on REPLAT OF GOLDEN TEE ESTATES AND GOLDEN TEE ESTATES 1<sup>ST</sup> ADDITION AND UNPLATTED LAND, according to the plat thereof, recorded in Book 8 of Plats, page 77, records of Bonner County, Idaho.

# **EXHIBIT C TO JUDGMENT**

# PROPERTY SECURED BY THE MORTGAGE FUND '08 MORTGAGE

### Parcel 2

### Tract 1

Lot 10, Block 2 of GOLDEN TEE ESTATES 2nd ADDITION, according to the plat thereof, recorded in Book 8 of Plats, page 79, records of Bonner County, Idaho.

### Tract 2

Lot 1, Block 1 of GOLDEN TEE ESTATES 3rd ADDITION, according to the plat thereof, recorded in Book 8 of Plats, page 78, records of Bonner County, Idaho.

# Tract 3

Lot 7, Block 5 of GOLDEN TEE ESTATES 4TH ADDITION, according to the plat thereof, recorded in Book 8 of Plats, page 80, records of Bonner County, Idaho.

### Parcel 5

### Tract 1

A tract of land in the East half of the Northeast quarter of the Southwest quarter and the Northwest quarter of the Southeast quarter of Section 36, Township 58 North, Range 1 West of the Boise Meridian, Bonner County, Idaho, more particularly described as follows:

Beginning at the Southeast corner of the East half of the Northeast quarter of the Southwest quarter of said Section 36;

Thence along the South line of the East half of the Northeast quarter of the Southwest quarter, North 89° 36' 27" West, 661.51 feet (record = North 89° 37' 10" West, 661.57 feet to the Southwest corner of the East half of the Northeast quarter of the Southwest quarter;

Thence along the West line of the East half of the Northeast quarter of the Southwest quarter, North 00° 10' 22" East 856.45 feet (record = North 00° 09' 25" East, 856.45 feet); Thence North 89° 10' 53" East, 30.21 feet (record = East, 29.58 feet) to the Westerly right of way of Berry Drive (shown as Olympic Drive on the Second Addition Plat to Hidden Lakes);

Thence Southeasterly along said right of way the following six (6) courses:

- 1. On a non-tangential curve to the left (radial bearing = North 87° 39' 13" East) having a central angle of 36° 44' 06" and a radius of 131.00 feet for an arc distance of 83.99 feet (record = 84.54 feet) (chord = South 20° 42' 50" East, 82.56 feet record = South 20° 37' 27" East, 83.08 feet);
- 2. Thence South 39° 04' 53" East, 419.67 feet (record = South 39° 06' 45" East, 419.68 feet;
- 3. Thence on a curve to the left having a central angle of 11° 42' 45" and a radius of 530.00 feet for an arc distance of 108.34 feet (chord = South 44° 56' 16" East, 108.15 feet record = South 44° 58' 08" East, 108.16 feet);
- 4. Thence South 50° 47' 39" East, 69.68 feet (record = South 50° 49' 31" East, 69.68 feet):
- 5. Thence on a curve to the right having a central angle of 23° 42' 51" and a radius of 970.00 feet, for an arc distance of 401.47 feet (chord = South 38° 56' 14" East, 398.61 feet record = South 38° 58' 05" East 398.61 feet);
- 6. Thence South 27° 04' 48" East, 31.65 feet to the South line of the Northwest quarter of the Southeast quarter (record = South 27° 06' 40" East, 30.77 feet);

Thence leaving said right of way North 89° 36' 03" West, 60.37 feet (record = North 89° 37' 09" West, 59.55 feet) to the point of beginning.

#### Tract 2

That part of the Southeast quarter of the Northeast quarter lying North and West of Fairway View Drive of Section 36, Township 58 North, Range 1 West of the Boise Meridian, Bonner County, Idaho.

### Tract 3

A tract of land located in a portion of the Southwest quarter of the Southeast quarter of Section 36, Township 58 North, Range 1 West, Boise Meridian, Bonner County, Idaho, more particularly described as follows:

Beginning at the Northwest corner of said Southwest quarter of the Southeast quarter of Section 36; Thence South 89° 36' 03" East 60.37 feet (record = South 89° 37' 09" East,

59.55 feet) to the Westerly right of way of Berry Drive (shown as Olympic Drive on the Plat of the Second Addition to Hidden Lakes); thence along said right of way for the following four (4) courses;

- 1. South 27° 04' 48" East, 299.95 feet (record = South 27° 06' 40" east, 300.83 feet);
- 2. North 62° 55' 12" East, 60.00 feet (record = North 62° 53' 20" East, 60.00 feet);
- 3. North 27° 04' 48" West, 125.34 feet (record = North 27° 06' 40" West, 125.34 feet);
- 4. Thence on a curve to the right having a central angle of 79° 01'27" and a radius of 25.00 feet, for an arc distance of 34.48 feet (chord = North 12° 25' 55" East, 31.81 feet record = North 12° 24' 03" East, 31.81 feet) to a point on the Southerly right of way of Fairway View Drive, as shown on the Plat of First Addition to Hidden Lakes; Thence along said right of way for the following eight (8) courses:
- 1. North 51° 56' 39" East, 74.67 feet (record = North 51° 54' 47" East, 74.67 feet);
- 2. Thence on a curve to the right having a central angle of 99° 26' 33" and a radius of 70.00 feet, for an arc distance of 121.49 feet (chord = South 78° 20' 05" East, 106.81 feet record = South 78° 21' 57" East, 106.81 feet);
- 3. Thence South 28° 36' 48" East, 154.03 feet (record = South 28° 38' 40" East, 154.03 feet);
- 4. Thence on a curve to the right having a central angle of 55° 41′ 27" and a radius of 90.00 feet for an arc distance of 87.48 feet (chord = South 00° 46′ 05" East, 84.08 feet record = South 00° 47′ 56" East, 84.08 feet);
- 5. Thence South 27° 04' 39" West, 170.14 feet:
- 6. Thence on a curve to the right having a central angle of 71° 37' 11" and a radius of 60.0 feet, for an arc distance of 75.00 feet (chord = South 08° 43' 57" East, 70.21 feet);
- 7. Thence South 44° 32' 32" East, 50.94 feet;
- 8. Thence on a curve to the right having a central angle of 69° 10′ 16″ and a radius of 25.00 feet, for an arc distance of 30.18 feet (chord = South 09° 57′ 24″ East, 28.38 feet record = South 11° 23′ 51″ East, 30.18 feet) to a point on the West right of way of Lower Pack River Road;

Thence Southerly along said right of way for the following four (4) courses:

- 1. on a non-tangential curve to the right having a central angle of 04° 15' 19" and a radius of 1180.00 feet for an arc distance of 87.69 feet (chord = South 22° 30' 38" West, 87.67 feet);
- 2. Thence South 20° 22' 44" West, 114.57 feet;
- 3. Thence on a curve to the left having a central angle of 22° 29. 50" and a radius of 502.65 feet, for an arc distance of 197.36 feet (chord = South 09° 07' 49" West, 196.10 feet);
- 4. Thence South 02° 07' 06" East, 157.81 feet to the Northerly right of way of State Highway No. 200; Thence along the highway right of way, South 77° 42' 28" West, 72.14 feet (record = South 78° 15' 06" West, 71.11 feet);

Thence continuing along the Highway right of way, South 69° 44′ 57″ West, 262.22 feet (record = South 69° 43′ 16″ West, 261.65 feet) to the West line of the Southwest quarter of the Southeast quarter of said Section 36; Thence along the West line of the Southwest quarter of the Southeast quarter, North 00° 08′ 19″ East, 1223.36 feet (record = North 00° 07′ 13″ East, 1223.17 feet) to the point of beginning.

### Tract 4

A tract of land located in Section 36, Township 58 North, Range 1 West of the Boise Meridian, Bonner County, Idaho, more particularly described as follows:

That portion of said Section 36 lying East of Pack River Road, a county road, Idaho, North of State Highway No. 200, East of Hidden Lakes Subdivision as recorded in Book 4 of Plats, page 64, records of Bonner County, Idaho, West and South of Replat of Blocks 15 and 16 of the Replat of Golden Tee Estates and Golden Tee Estates 1st Addition and unplatted land, according to the plat thereof, recorded in Book 9 of Plats, page 5, records of Bonner County, Idaho, Southwest of Golden Tee Estates 8th Addition, recorded in Book 9 of Plats, page 7, records of Bonner County, and West of the land described as a tract of land in the Southcast Quarter of the Southeast quarter (SE1/4 SE1/4) of Section 36, Township 58 North, Range 1 West of the Boise Meridian, Bonner County, Idaho, more particularly described as follows:

Commencing at a point on the East line of said Section 36, which is N 00° 08' 06" E, 563.94 feet from the Southeast corner of the Section; thence, perpendicular to the East line of the Section, N 89° 51' 54" W, 1103.43 feet to the Southwest corner of Instrument Number 457973 on the Northerly right of way of Highway 200 and the True Point of Beginning; thence, along the Western boundary of Instrument No. 457973, N 01° 25' 02" E, 99.41 feet, to a 5/8 inch rebar and plastic cap stamped PLS 3628; thence S 32° 20' 51" W, 132.00 feet, to a 5/8 inch rebar and plastic cap stamped PLS 3628 on the Northerly right of way of Highway 200; thence, along said right of way, N 79° 54' 11" E, 69.24 feet, to the True Point of Beginning.

### Parcel 8

Lot 2, Block 3 in GOLDEN TEE ESTATES PLANNED UNIT DEVELOPMENT (PHASE ONE), according to the plat thereof, recorded in Book 6 of Plats, page 108, records of Bonner County, Idaho.

### Parcel 9

Lot 1, Block 1 of the FIRST ADDITION TO HIDDEN LAKES, according to the plat thereof, recorded in Book 4 of Plats, page 161, records of Bonner County, Idaho.

### Parcel 10

Lot 2, Block 2 of the SECOND ADDITION TO HIDDEN LAKES SUBDIVISION, according to the plat thereof, recorded in Book 5 of Plats, page 58, records of Bonner County, Idaho.

### Parcel 11

Lot 3, Block 2 of the SECOND ADDITION TO HIDDEN LAKES SUBDIVISION, according to the plat thereof, recorded in Book 5 of Plats, page 58, records of Bonner County, Idaho.

# Parcel 12

Lot 4, Block 2 of the SECOND ADDITION TO HIDDEN LAKES SUBDIVISION, according to the plat thereof, recorded in Book 5 of Plats, page 58, records of Bonner County, Idaho.

# Parcel 13

Lot 5, Block 2 of the SECOND ADDITION TO HIDDEN LAKES SUBDIVISION, according to the plat thereof, recorded in Book 5 of Plats, page 58, records of Bonner County, Idaho.

Judgment - EXHIBIT C | 3 t:\1547.201\PLD\Post-Trial\Judgment - Exhibit C 160610.deex

Lot 14, Block 2 of REPLAT OF GOLDENTEE ESTATES AND GOLDENTEE ESTATES IST ADDITION AND UNPLATTED LAND, according to the plat thereof, recorded in Book 8 of Plats, page 77, records of Bonner County, Idaho.

### Parcel 15

Lot 15, Block 2 of REPLAT OF GOLDEN TEE ESTATES AND GOLDEN TEE ESTATES 1ST ADDITION AND UNPLATTED LAND, according to the plat thereof, recorded in Book 8 of Plats, page 77, records of Bonner County, Idaho.

#### Parcel 16

Lot 4, Block 7 of REPLAT OF GOLDEN TEE ESTATES AND GOLDEN TEE ESTATES 1<sup>ST</sup> ADDITION AND UNPLATTED LAND, according to the plat thereof, recorded in Book 8 of Plats, page 77, records of Bonner County, Idaho.

### Parcel 17

Lot 5, Block 4 of GOLDEN TEE ESTATES 4<sup>TH</sup> ADDITION, according to the plat thereof, recorded in Book 8 of Plats, page 80, records of Bonner County, Idaho.

# Parcel 19

A tract of land located in Section 36, Township 58 North, Range I West of the Boise Meridian, Bonner County, Idaho, more particularly described as follows:

That portion of said Section 36 lying East of Golden Tee Estates 8th Addition, recorded in Book 9 of Plats, page 7, records of Bonner County, North of Lot 1A, Block 15, Replat of Blocks 15 and 16 of the Replat of Golden Tee Estates and Golden Tee Estates 1st Addition and unplatted land, according to the plat thereof, recorded in Book 9 of Plats, page 5, records of Bonner County, Idaho, and South and West of Lot 1A, Block 10, all of Block 20 and the road between said Lot 1A, Block 10 and Lot 1, Block 20, REPLAT OF GOLDEN TEE ESTATES AND GOLDEN TEE ESTATES 1ST ADDITION AND UNPLATTED LAND,

according to the plat thereof, recorded in Book 8 of Plats, page 77, records of Bonner County, Idaho.

# Parcel 20

Lot 1, Block 20; of REPLAT OF GOLDEN TEE ESTATES AND GOLDEN TEE ESTATES 1ST ADDITION AND UNPLATTED LAND, according to the plat thereof, recorded in Book 8 of Plats, page 77, records of Bonner County, Idaho.

# Parcel 21

Lot 2, Block 20; of REPLAT OF GOLDEN TEE ESTATES AND GOLDEN TEE ESTATES 1ST ADDITION AND UNPLATTED LAND, according to the plat thereof, recorded in Book 8 of Plats, page 77, records of Bonner County, Idaho.

Lot 3, Block 20; of REPLAT OF GOLDEN TEE ESTATES AND GOLDEN TEE ESTATES 1ST ADDITION AND UNPLATTED LAND, according to the plat thereof, recorded in Book 8 of Plats, page 77, records of Bonner County, Idaho.

### Parcel 23

Lot 11, Block 20; of REPLAT OF GOLDEN TEE ESTATES AND GOLDEN TEE ESTATES 1ST ADDITION AND UNPLATTED LAND, according to the plat thereof, recorded in Book 8 of Plats, page 77, records of Bonner County, Idaho.

#### Parcel 24

Lot 12, Block 20; of REPLAT OF GOLDEN TEE ESTATES AND GOLDEN TEE ESTATES 1ST ADDITION AND UNPLATTED LAND, according to the plat thereof, recorded in Book 8 of Plats, page 77, records of Bonner County, Idaho.

### Parcel 25

Lot 13, Block 20; of REPLAT OF GOLDEN TEE ESTATES AND GOLDEN TEE ESTATES 1ST ADDITION AND UNPLATTED LAND, according to the plat thereof, recorded in Book 8 of Plats, page 77, records of Bonner County, Idaho.

### Parcel 26

Lot 14, Block 20; of REPLAT OF GOLDEN TEE ESTATES AND GOLDEN TEE ESTATES 1ST ADDITION AND UNPLATTED LAND, according to the plat thereof, recorded in Book 8 of Plats, page 77, records of Bonner County, Idaho.

# Parcel 27

Lot 16, Block 20; of REPLAT OF GOLDEN TEE ESTATES AND GOLDEN TEE ESTATES 1<sup>ST</sup> ADDITION AND UNPLATTED LAND, according to the plat thereof, recorded in Book 8 of Plats, page 77, records of Bonner County, Idaho.

### Parcel 28

Lot 20A, Block 20, A REPLAT OF LOTS 5 & 6, BLOCK 22 AND LOT 20, BLOCK 20, REPLAT OF GOLDEN TEE ESTATES & GOLDEN TEE ESTATES 1ST ADDITION AND UNPLATTED LAND, according to the plat thereof, recorded in Book 9 of Plats, page 6, records of Bonner County, Idaho.

# Parcel 29

Lot 6A, Block 22, A REPLAT OF LOTS 5 & 6, BLOCK 22 AND LOT 20, BLOCK 20, REPLAT OF GOLDEN TEE ESTATES & GOLDEN TEE ESTATES 1ST ADDITION AND UNPLATTED LAND, according to the plat thereof, recorded in Book 9 of Plats, page 6, records of Bonner County, Idaho.

Lots 5A, Block 22, A REPLAT OF LOTS 5 & 6, BLOCK 22 AND LOT 20, BLOCK 20, REPLAT OF GOLDEN TEE ESTATES & GOLDEN TEE ESTATES 1ST ADDITION AND UNPLATTED LAND, according to the plat thereof, recorded in Book 9 of Plats, page 6, records of Bonner County, Idaho.

### Parcel 31

Lot 4, Block 22; of REPLAT OF GOLDEN TEE ESTATES AND GOLDEN TEE ESTATES 1<sup>ST</sup> ADDITION AND UNPLATTED LAND, according to the plat thereof, recorded in Book 8 of Plats, page 77, records of Bonner County, Idaho.

### Parcel 32

Lot 1, Block 2, GOLDEN TEE ESTATES 8TH ADDITION, according to the plat thereof, recorded in Book 9 of Plats, page 7, records of Bonner County, Idaho.

### Parcel 33

Lot 2, Block 2, GOLDEN TEE ESTATES 8TH ADDITION, according to the plat thereof, recorded in Book 9 of Plats, page 7, records of Bonner County, Idaho.

### Parcel 34

Lots 1A, Block 1, REPLAT OF LOTS 1 THROUGH 4, BLOCK 1 AND BLOCK 16A, REPLAT OF BLOCKS 15 & 16 OF THE REPLAT OF GOLDEN TEE ESTATES & GOLDEN TEE ESTATES 1ST ADDITION, according to the plat thereof, recorded in Book 9 of Plats, page 82, records of Bonner County, Idaho.

# Parcel 35

Lots 2A, Block 1, REPLAT OF LOTS 1 THROUGH 4, BLOCK 1 AND BLOCK 16A, REPLAT OF BLOCKS 15 & 16 OF THE REPLAT OF GOLDEN TEE ESTATES & GOLDEN TEE ESTATES 1ST ADDITION, according to the plat thereof, recorded in Book 9 of Plats, page 82, records of Bonner County, Idaho.

### Parcel 36

Lots 4A, Block 1, REPLAT OF LOTS 1 THROUGH 4, BLOCK 1 AND BLOCK 16A, REPLAT OF BLOCKS 15 & 16 OF THE REPLAT OF GOLDEN TEE ESTATES & GOLDEN TEE ESTATES 1ST ADDITION, according to the plat thereof, recorded in Book 9 of Plats, page 82, records of Bonner County, Idaho.

# Parcel 37

Lot 5, Block 1, GOLDEN TEE ESTATES 8TH ADDITION, according to the plat thereof, recorded in Book 9 of Plats, page 7, records of Bonner County, Idaho.

Lot 6, Block 1, GOLDEN TEE ESTATES 8TH ADDITION, according to the plat thereof, recorded in Book 9 of Plats, page 7, records of Bonner County, Idaho.

### Parcel 39

Lot 7, Block 1, GOLDEN TEE ESTATES 8TH ADDITION, according to the plat thereof, recorded in Book 9 of Plats, page 7, records of Bonner County, Idaho.

### Parcel 40

Lot 8, Block 1, GOLDEN TEE ESTATES 8TH ADDITION, according to the plat thereof, recorded in Book 9 of Plats, page 7, records of Bonner County, Idaho.

### Parcel 41

Lot 12, Block 4 of GOLDEN TEE ESTATES 3rd ADDITION, according to the plat thereof, recorded in Book 8 of Plats, page 78, records of Bonner County, Idaho.

# Parcel 42

Lot 11, Block 4 of GOLDEN TEE ESTATES 3rd ADDITION, according to the plat thereof, recorded in Book 8 of Plats, page 78, records of Bonner County, Idaho.

# Parcel 43

Lot 9, Block 4 of GOLDEN TEE ESTATES 3rd ADDITION, according to the plat thereof, recorded in Book 8 of Plats, page 78, records of Bonner County, Idaho.

# Parcel 44

Lot 8, Block 4 of GOLDEN TEE ESTATES 3rd ADDITION, according to the plat thereof, recorded in Book 8 of Plats, page 78, records of Bonner County, Idaho.

# Parcel 45

Lot 7, Block 4 of GOLDEN TEE ESTATES 3rd ADDITION, according to the plat thereof, recorded in Book 8 of Plats, page 78, records of Bonner County, Idaho.

# Parcel 46

Lot 6, Block 4 of GOLDEN TEE ESTATES 3rd ADDITION, according to the plat thereof, recorded in Book 8 of Plats, page 78, records of Bonner County, Idaho.

Lot 5, Block 4 of GOLDEN TEE ESTATES 3rd ADDITION, according to the plat thereof, recorded in Book 8 of Plats, page 78, records of Bonner County, Idaho.

# Parcel 48

Lot 4, Block 4 of GOLDEN TEE ESTATES 3rd ADDITION, according to the plat thereof, recorded in Book 8 of Plats, page 78, records of Bonner County, Idaho.

# Parcel 49

Lot 3, Block 4 of GOLDEN TEE ESTATES 3rd ADDITION, according to the plat thereof, recorded in Book 8 of Plats, page 78, records of Bonner County, Idaho.

# Parcel 50

Lot 2, Block 4 of GOLDEN TEE ESTATES 3rd ADDITION, according to the plat thereof, recorded in Book 8 of Plats, page 78, records of Bonner County, Idaho.

### Parcel 51

Lot 1, Block 4 of GOLDEN TEE ESTATES 3rd ADDITION, according to the plat thereof, recorded in Book 8 of Plats, page 78, records of Bonner County, Idaho.

# Parcel 52

Lot 14, Block 1 of GOLDEN TEE ESTATES 3rd ADDITION, according to the plat thereof, recorded in Book 8 of Plats, page 78, records of Bonner County, Idaho.

### Parcel 53

Lot 13, Block 1 of GOLDEN TEE ESTATES 3rd ADDITION, according to the plat thereof, recorded in Book 8 of Plats, page 78, records of Bonner County, Idaho.

# Parcel 54

Lot 12, Block 1 of GOLDEN TEE ESTATES 3rd ADDITION, according to the plat thereof, recorded in Book 8 of Plats, page 78, records of Bonner County, Idaho.

### Parcel 55

Lot 11, Block 1 of GOLDEN TEE ESTATES 3rd ADDITION, according to the plat thereof, recorded in Book 8 of Plats, page 78, records of Bonner County, Idaho.

Lot 10, Block 1 of GOLDEN TEE ESTATES 3rd ADDITION, according to the plat thereof, recorded in Book 8 of Plats, page 78, records of Bonner County, Idaho.

# Parcel 57

Lot 9, Block 1 of GOLDEN TEE ESTATES 3rd ADDITION, according to the plat thereof, recorded in Book 8 of Plats, page 78, records of Bonner County, Idaho.

# Parcel 58

Lot 8, Block 1 of GOLDEN TEE ESTATES 3rd ADDITION, according to the plat thereof, recorded in Book 8 of Plats, page 78, records of Bonner County, Idaho.

#### Parcel 60

Lot 8, Block 3 of GOLDEN TEE ESTATES 3rd ADDITION, according to the plat thereof, recorded in Book 8 of Plats, page 78, records of Bonner County, Idaho.

# Parcel 61

Lot 7, Block 3 of GOLDEN TEE ESTATES 3rd ADDITION, according to the plat thereof, recorded in Book 8 of Plats, page 78, records of Bonner County, Idaho.

# Parcel 63

Lot 5, Block 3 of GOLDEN TEE ESTATES 3rd ADDITION, according to the plat thereof, recorded in Book 8 of Plats, page 78, records of Bonner County, Idaho.

# Parcel 64

Lot 4, Block 3 of GOLDEN TEE ESTATES 3rd ADDITION, according to the plat thereof, recorded in Book 8 of Plats, page 78, records of Bonner County, Idaho.

# Parcel 65

Lot 3, Block 3 of GOLDEN TEE ESTATES 3rd ADDITION, according to the plat thereof, recorded in Book 8 of Plats, page 78, records of Bonner County, Idaho.

# Parcel 66

Lot 2, Block 3 of GOLDEN TEE ESTATES 3rd ADDITION, according to the plat thereof, recorded in Book 8 of Plats, page 78, records of Bonner County, Idaho.

Judgment - EXHIBIT C | 9 1:\1547.201\PLD\Post-Trial\Uudgment - Exhibit C 160610.docx

All that portion of Government Lots 2, 3, 4, 5, 6, 7 8 and 9; the Southwest Quarter of the Northeast Quarter; and the South half of the Northwest quarter of Section 2, Township 57 North, Range 1 West of the Boise Meridian, Bonner County, Idaho, lying South of State Highway No. 200 and lying North and East of the Northern Pacific Railroad (now Montana Rail Link) right of way.

LESS that portion of Section 2, Township 57 North, Range 1 West of the Boise Meridian, Bonner County, Idaho, being that property described in Instrument No. 592059 and more particularly described as follows:

Beginning at a right of way monument on the South right of way of State Highway No. 200, from which the Northwest corner of said Section 2 bears North 25° 54' 43" West, 798.00 feet (record = North 26° 28' 08" West, 798.11 feet; Thence along the South right of way of the Highway, North 68° 35' 39" East, 266.10 feet; Thence continuing along the Highway right of way, on a curve to the left (radial bearing = North 14° 03' 28" West) having a central angle of 00° 08' 55" and a radius of 5799.58 feet for an arc distance of 15.03 feet (chord = North 75° 52' 05" East, 15.03 feet - total distance along right of way from point of beginning

281.13 feet - record = 281.13 feet); Thence leaving said right of way South 00° 04' 10" West, 725.53 feet; Thence North 89° 14' 40" West, 330.00 feet; Thence North 00° 03' 26" West 607.20 feet, to the Southerly right of way of State Highway No. 200; Thence along said right of way North 79° 11' 55" East, 70.38 feet to the true point of beginning.

EXCEPTING therefrom all of the above described properties, any portion lying within the bounds of the following plats:

Replat of Golden Tee Estates and Golden Tee Estates 1st Addition and Unplatted land, recorded in Book 8 of Plats, Page 77,

Golden Tee Estates 2nd Addition, recorded in Book 8 of Plats, Page 79,

Golden Tee Estates 3rd Addition, recorded in Book 8 of Plats, Page 78,

Golden Tee Estates 4th Addition, recorded in Book 8 of Plats, Page 80,

Golden Tee Estates 5th Addition, recorded in Book 8 of Plats, Page 81, and

Golden Tee Estates 7th Addition, recorded in Book 9 of Plats, Page 13, all in the records of

Bonner County, Idaho.

# Parcel 69

All that portion of Government Lot 4 in Section 31, Township 58 North, Range 1 East, Boise Meridian, Bonner County, Idaho, lying South of State Highway 200.

# Parcel 70

That portion of Government Lots 5, 6, 9, and 10; the Southeast quarter of the Northwest quarter; and the East half of the Southwest quarter; all in Section 6, Township 57 North, Range I East of the Boise Meridian, Bonner County, Idaho lying East GOLDEN TEE ESTATES 4<sup>TH</sup> ADDITION, according to the plat thereof, recorded in Book 8 of Plats, page 80, records of Bonner County, Idaho, East of GOLDEN TEE ESTATES 5<sup>TH</sup> ADDITION, according to the plat thereof, recorded in Book 8 of Plats, page 81, records of Bonner County, Idaho, North of GOLDEN TEE ESTATES 7<sup>TH</sup> ADDITION, according to the plat thereof, recorded in Book 9 of Plats, page 13, records of Bonner County, Idaho and North of GOLDEN TEE ESTATES 6<sup>TH</sup> ADDITION, according to the plat thereof, recorded in Book 8 of Plats, page 82, records of Bonner County, Idaho.

LESS that property described in Instrument No. 22533, records of Bonner County, Idaho, and described as follows: Beginning at the North quarter corner of said Section 6, Township 57 North, Range 1 East of the Boise Meridian, Bonner County, Idaho; Thence South 1669.70 feet to Pack River and the True Point of Beginning; Thence South 66° 47' West, 203 feet; Thence South 69° 54' West 165.3 feet; Thence South 79° 56' West, 242.5 feet; Thence South 01° 11' East, 146 feet; Thence South 25° 18' East, 118.20 feet; Thence South 54° 29' East, 137.2 feet; Thence South 68° 10' East, 267.1 feet; Thence North 535.6 feet to a point 1669.7 feet South of the North quarter corner of Section 6.

Judgment - EXHIBIT | 10 (\*\)1547.20\\PLD\\Post-Trie\\Undgment - Exhibit C 160610.docx

LESS a tract of land in Government Lot 6 and the Southeast quarter of the Northwest quarter of Section 6, Township 57 North, Range 1 East of the Boise Meridian, Bonner County, Idaho, being that property identified as Tract No. Q-1755-2 in Instrument No. 42975 and more particularly described as follows:

Beginning at a point on the Southerly right of way of State Highway No. 200 which is South 55° 03' 21" East, 2460.29 feet from the Northwest corner of said Section 6 (record South 55° 14° East, 2451.3); Thence South 14° 53°00" East, 223.22 feet (record); Thence South 04° 43' 00" East, 640.00 feet (record); Thence South 30° 48' 00" East, 430.00 feet (record); Thence South 30° 28' 00" East, 387.49 feet (record = 500 feet plus or minus) to the East line of the Southeast quarter of the Northwest quarter of said Section 6.

TOGETHER WITH any portion of the Old Highway right of way abandonment described in that certain Quitclaim Deed, executed by the State of Idaho. As Instrument No.696025 and recorded on January 11, 2006, lying within the bounds of the above described property.

### Parcel 71

That portion of Government Lots 10 and 11; and the East half of the Southwest quarter; all in Section 6, Township 57 North, Range 1 East of the Boise Meridian, Bonner County, Idaho lying South of GOLDEN TEE ESTATES 5<sup>TH</sup> ADDITION, according to the plat thereof, recorded in Book 8 of Plats, page 81, records of Bonner County, Idaho, South of GOLDEN TEE ESTATES 7<sup>TH</sup> ADDITION, according to the plat thereof, recorded in Book 9 of Plats, page 13, records of Bonner County, Idaho and South of GOLDEN TEE ESTATES 6<sup>TH</sup> ADDITION, according to the plat thereof, recorded in Book 8 of Plats, page 82, records of Bonner County, Idaho.

### Parcel 72

Lot 2, Block 2 of GOLDEN TEE ESTATES 2<sup>nd</sup> ADDITION, according to the plat thereof, recorded in Book 8 of Plats, page 79, records of Bonner County, Idaho.

# Parcel 73

Lot 3, Block 2 of GOLDEN TEE ESTATES 2<sup>nd</sup> ADDITION, according to the plat thereof, recorded in Book 8 of Plats, page 79, records of Bonner County, Idaho.

### Parcel 74

Lot 5, Block 2 of GOLDEN TEE ESTATES 2<sup>nd</sup> ADDITION, according to the plat thereof, recorded in Book 8 of Plats, page 79, records of Bonner County, Idaho.

### Parcel 75

Lot 8, Block 2 of GOLDEN TEE ESTATES 2<sup>nd</sup> ADDITION, according to the plat thereof, recorded in Book 8 of Plats, page 79, records of Bonner County, Idaho.

### Parcel 76

Lot 8, Block 1 of GOLDEN TEE ESTATES 2<sup>nd</sup> ADDITION, according to the plat thereof, recorded in Book 8 of Plats, page 79, records of Bonner County, Idano.

Lot 7, Block 1 of GOLDEN TEE ESTATES 2<sup>nd</sup> ADDITION, according to the plat thereof, recorded in Book 8 of Plats, page 79, records of Bonner County, Idaho.

### Parcel 78

Lot 6, Block 1 of GOLDEN TEE ESTATES 2<sup>nd</sup> ADDITION, according to the plat thereof, recorded in Book 8 of Plats, page 79, records of Bonner County, Idaho.

# Parcel 79

Lot 5, Block 1 of GOLDEN TEE ESTATES 2<sup>nd</sup> ADDITION, according to the plat thereof, recorded in Book 8 of Plats, page 79, records of Bonner County, Idaho.

# Parcel 80

Lot 4, Block 1 of GOLDEN TEE ESTATES 2<sup>nd</sup> ADDITION, according to the plat thereof, recorded in Book 8 of Plats, page 79, records of Bonner County, Idaho.

#### Parcel 81

Lot 2, Block 1 of GOLDEN TEE ESTATES 2<sup>nd</sup> ADDITION, according to the plat thereof, recorded in Book 8 of Plats, page 79, records of Bonner County, Idaho.

### Parcel 82

Lot 1, Block 1 of GOLDEN TEE ESTATES 2<sup>nd</sup> ADDITION, according to the plat thereof, recorded in Book 8 of Plats, page 79, records of Bonner County, Idaho.

### Parcel 83

Lot 9, Block 1 of GOLDEN TEE ESTATES 2<sup>nd</sup> ADDITION, according to the plat thereof, recorded in Book 8 of Plats, page 79, records of Bonner County, Idaho.

### Parcel 84

Lot 9, Block 2 of GOLDEN TEE ESTATES 2<sup>nd</sup> ADDITION, according to the plat thereof, recorded in Book 8 of Plats, page 79, records of Bonner County, Idaho.

### Parcel 85

Lot 1, Block 2 of GOLDEN TEE ESTATES 3<sup>rd</sup> ADDITION, according to the plat thereof, recorded in Book 8 of Plats, page 78, records of Bonner County, Idaho.

Lot 5, Block 1 of GOLDEN TEE ESTATES 3<sup>rd</sup> ADDITION, according to the plat thereof, recorded in Book 8 of Plats, page 78, records of Bonner County, Idaho.

#### Parcel 87

Lot 10, Block 7 of GOLDEN TEE ESTATES 3<sup>rd</sup> ADDITION, according to the plat thereof, recorded in Book 8 of Plats, page 78, records of Bonner County, Idaho.

# Parcel 88

Lot 1, Block 8 of GOLDEN TEE ESTATES 3<sup>rd</sup> ADDITION, according to the plat thereof, recorded in Book 8 of Plats, page 78, records of Bonner County, Idaho.

### Parcel 89

Lot 4, Block 8 of GOLDEN TEE ESTATES 3<sup>rd</sup> ADDITION, according to the plat thereof, recorded in Book 8 of Plats, page 78, records of Bonner County, Idaho.

### Parcel 90

Lot 2, Block 8 of GOLDEN TEE ESTATES 3rd ADDITION, according to the plat thereof, recorded in Book 8 of Plats, page 78, records of Bonner County, Idaho.

# Parcel 92

Lot 6, Block 8 of GOLDEN TEE ESTATES 3<sup>rd</sup> ADDITION, according to the plat thereof, recorded in Book 8 of Plats, page 78, records of Bonner County, Idaho.

### Parcel 93

Lot 6, Block 7 of GOLDEN TEE ESTATES 3<sup>rd</sup> ADDITION, according to the plat thereof, recorded in Book 8 of Plats, page 78, records of Bonner County, Idaho.

# Parcel 94

Lot 2, Block 5 of GOLDEN TEE ESTATES 3<sup>rd</sup> ADDITION, according to the plat thereof, recorded in Book 8 of Plats, page 78, records of Bonner County, Idaho.

### Parcel 95

Lot 1, Block 5 of GOLDEN TEE ESTATES 3<sup>rd</sup> ADDITION, according to the plat thereof, recorded in Book 8 of Plats, page 78, records of Bonner County, Idaho.

Judgment - <u>EXHIBIT C</u> | 13 E\[547,201\PLD\Post-Trial\Undgment - Exhibit C \[160610\].doex

Lot 10, Block 4 of GOLDEN TEE ESTATES 3<sup>rd</sup> ADDITION, according to the plat thereof, recorded in Book 8 of Plats, page 78, records of Bonner County, Idaho.

# Parcel 97

Lot 17, Block 1 of GOLDEN TEE ESTATES 3<sup>rd</sup> ADDITION, according to the plat thereof, recorded in Book 8 of Plats, page 78, records of Bonner County, Idaho.

#### Parcel 98

Lot 16, Block 1 of GOLDEN TEE ESTATES 3<sup>rd</sup> ADDITION, according to the plat thereof, recorded in Book 8 of Plats, page 78, records of Bonner County, Idaho.

# Parcel 99

Lot 4, Block 6 of GOLDEN TEE ESTATES 3rd ADDITION, according to the plat thereof, recorded in Book 8 of Plats, page 78, records of Bonner County, Idaho.

### Parcel 100

Lot 3, Block 6 of GOLDEN TEE ESTATES 3<sup>rd</sup> ADDITION, according to the plat thereof, recorded in Book 8 of Plats, page 78, records of Bonner County, Idaho.

# Parcel 101

Lot 15, Block 1 of GOLDEN TEE ESTATES 3<sup>rd</sup> ADDITION, according to the plat thereof, recorded in Book 8 of Plats, page 78, records of Bonner County, Idaho.

# Parcel 102

Lot 6, Block 10 of GOLDEN TEE ESTATES 3rd ADDITION, according to the plat thereof, recorded in Book 8 of Plats, page 78, records of Bonner County, Idaho.

### Parcel 103

Lot 10, Block 10 of GOLDEN TEE ESTATES 3<sup>rd</sup> ADDITION, according to the plat thereof, recorded in Book 8 of Plats, page 78, records of Bonner County, Idaho.

# Parcel 104

Lot 2, Block 11 of GOLDEN TEE ESTATES 3<sup>rd</sup> ADDITION, according to the plat thereof, recorded in Book 8 of Plats, page 78, records of Bonner County, Idaho.

Lot 3, Block 9 of GOLDEN TEE ESTATES 3rd ADDITION, according to the plat thereof, recorded in Book 8 of Plats, page 78, records of Bonner County, Idaho.

### Parcel 106

Lot 8, Block 5 of GOLDEN TEE ESTATES 3<sup>rd</sup> ADDITION, according to the plat thereof, recorded in Book 8 of Plats, page 78, records of Bonner County, Idaho.

# Parcel 107

Lot 6, Block 1 of GOLDEN TEE ESTATES 3rd ADDITION, according to the plat thereof, recorded in Book 8 of Plats, page 78, records of Bonner County, Idaho.

### Parcel 108

Lot 5, Block 9 of GOLDEN TEE ESTATES 3rd ADDITION, according to the plat thereof, recorded in Book 8 of Plats, page 78, records of Bonner County, Idaho.

# Parcel 109

Lot 10, Block 9 of GOLDEN TEE ESTATES 3<sup>rd</sup> ADDITION, according to the plat thereof, recorded in Book 8 of Plats, page 78, records of Bonner County, Idaho.

# Parcel 110

Lot 6, Block 1 of GOLDEN TEE ESTATES 4<sup>TH</sup> ADDITION, according to the plat thereof, recorded in Book 8 of Plats, page 80, records of Bonner County, Idaho.

# Parcel 111

Lot 1, Block 5 of GOLDEN TEE ESTATES 4<sup>TH</sup> ADDITION, according to the plat thereof, recorded in Book 8 of Plats, page 80, records of Bonner County, Idaho.

# Parcel 114

Lot 3, Block 4 of GOLDEN TEE ESTATES 4<sup>TH</sup> ADDITION, according to the plat thereof, recorded in Book 8 of Plats, page 80, records of Bonner County, Idaho.

# Parcel 115

Lot 6, Block 4 of GOLDEN TEE ESTATES 4<sup>TR</sup> ADDITION, according to the plat thereof, recorded in Book 8 of Plats, page 80, records of Bonner County, Idaho.

Lot 8, Block 4 of GOLDEN TEE ESTATES 4<sup>TH</sup> ADDITION, according to the plat thereof, recorded in Book 8 of Plats, page 80, records of Bonner County, Idaho.

### Parcel 117

Lot 9, Block 4 of GOLDEN TEE ESTATES 4<sup>TH</sup> ADDITION, according to the plat thereof, recorded in Book 8 of Plats, page 80, records of Bonner County, Idaho.

# Parcel 118

Lot 2, Block 4 of GOLDEN TEE ESTATES 4<sup>TH</sup> ADDITION, according to the plat thereof, recorded in Book 8 of Plats, page 80, records of Bonner County, Idaho.

### Parcel 119

Lot 1, Block 4 of GOLDEN TEE ESTATES 4<sup>TH</sup> ADDITION, according to the plat thereof, recorded in Book 8 of Plats, page 80, records of Bonner County, Idaho.

# Parcel 120

Lot 1, Block 3 of GOLDEN TEE ESTATES 4<sup>TH</sup> ADDITION, according to the plat thereof, recorded in Book 8 of Plats, page 80, records of Bonner County, Idaho.

# Parcel 122

Lot 1, Block 1 of GOLDEN TEE ESTATES 4<sup>TH</sup> ADDITION, according to the plat thereof, recorded in Book 8 of Plats, page 80, records of Bonner County, Idaho.

# Parcel 123

Lot 1, Block 1, GOLDEN TEE ESTATES 5<sup>TH</sup> ADDITION, according to the plat thereof, recorded in Book 8 of Plats, page 81, records of Bonner County, Idaho.

# Parcel 124

Lot 5, Block 1, GOLDEN TEE ESTATES 5<sup>TH</sup> ADDITION, according to the plat thereof, recorded in Book 8 of Plats, page 81, records of Bonner County, Idaho.

# Parcel 125

Lot 7, Block 1, GOLDEN TEE ESTATES 5TH ADDITION, according to the plat thereof, recorded in Book 8 of Plats, page 81, records of Bonner County, Idaho.

Lot 9, Block 1, GOLDEN TEE ESTATES 5<sup>TH</sup> ADDITION, according to the plat thereof, recorded in Book 8 of Plats, page 81, records of Bonner County, Idaho.

# Parcel 127

Lot 11, Block 2, GOLDEN TEE ESTATES 5<sup>TH</sup> ADDITION, according to the plat thereof, recorded in Book 8 of Plats, page 81, records of Bonner County, Idaho.

### Parcel 128

Lot 9, Block 2, GOLDEN TEE ESTATES 5<sup>TH</sup> ADDITION, according to the plat thereof, recorded in Book 8 of Plats, page 81, records of Bonner County, Idaho.

# Parcel 129

Lot 8, Block 2, GOLDEN TEE ESTATES 5<sup>TH</sup> ADDITION, according to the plat thereof, recorded in Book 8 of Plats, page 81, records of Bonner County, Idaho.

# Parcel 130

Lot 5, Block 2, GOLDEN TEE ESTATES 5<sup>TH</sup> ADDITION, according to the plat thereof, recorded in Book 8 of Plats, page 81, records of Bonner County, Idaho.

### Parcel 131

Lot 1, Block 2, GOLDEN TEE ESTATES 5<sup>TH</sup> ADDITION, according to the plat thereof, recorded in Book 8 of Plats, page 81, records of Bonner County, Idaho.

# Parcel 132

Lot 6, Block 1, GOLDEN TEE ESTATES 5<sup>TH</sup> ADDITION, according to the plat thereof, recorded in Book 8 of Plats, page 81, records of Bonner County, Idaho.

# Parcel 133

Lot 3, Block 2, GOLDEN TEE ESTATES 5<sup>TH</sup> ADDITION, according to the plat thereof, recorded in Book 8 of Plats, page 81, records of Bonner County, Idaho.

# Parcel 134

Lot 4, Block 4 of GOLDEN TEE ESTATES 6<sup>TH</sup> ADDITION, according to the plat thereof, recorded in Book 8 of Plats, page 82, records of Bonner County, Idaho.

Lot 3, Block 4 of GOLDEN TEE ESTATES 6<sup>TH</sup> ADDITION, according to the plat thereof, recorded in Book 8 of Plats, page 82, records of Bonner County, Idaho.

# Parcel 136

Lot 2, Block 4 of GOLDEN TEE ESTATES 6<sup>TH</sup> ADDITION, according to the plat thereof, recorded in Book 8 of Plats, page 82, records of Bonner County, Idaho.

# Parcel 137

Lot 1, Block 3 of GOLDEN TEE ESTATES 6<sup>TH</sup> ADDITION, according to the plat thereof, recorded in Book 8 of Plats, page 82, records of Bonner County, Idaho.

# Parcel 138

Lot 4, Block 2 of GOLDEN TEE ESTATES 6<sup>TH</sup> ADDITION, according to the plat thereof, recorded in Book 8 of Plats, page 82, records of Bonner County, Idaho.

### Parcel 139

Lot 3, Block 2 of GOLDEN TEE ESTATES 6<sup>TR</sup> ADDITION, according to the plat thereof, recorded in Book 8 of Plats, page 82, records of Bonner County, Idaho.

# Parcel 140

Lot 2, Block 2 of GOLDEN TEE ESTATES 6<sup>TR</sup> ADDITION, according to the plat thereof, recorded in Book 8 of Plats, page 82, records of Bonner County, Idaho.

# Parcel 141

Lot 5, Block 4 of GOLDEN TEE ESTATES 6<sup>TH</sup> ADDITION, according to the plat thereof, recorded in Book 8 of Plats, page 82, records of Bonner County, Idaho.

### Parcel 142

Lot 1, Block 4 of GOLDEN TEE ESTATES 6<sup>TH</sup> ADDITION, according to the plat thereof, recorded in Book 8 of Plats, page 82, records of Bonner County, Idaho.

# Parcel 143

Lot 5, Block 2 of GOLDEN TEE ESTATES 6<sup>TH</sup> ADDITION, according to the plat thereof, recorded in Book 8 of Plats, page 82, records of Bonner County, Idaho.

Lot 8, Block 1 of GOLDEN TEE ESTATES 6<sup>TH</sup> ADDITION, according to the plat thereof, recorded in Book 8 of Plats, page 82, records of Bonner County, Idaho.

# Parcel 145

Lot 2, Block 1 of GOLDEN TEE ESTATES 6<sup>TH</sup> ADDITION, according to the plat thereof, recorded in Book 8 of Plats, page 82, records of Bonner County, Idaho.

# Parcel 146

Lot 1, Block 1 of GOLDEN TEE ESTATES 7<sup>TH</sup> ADDITION, according to the plat thereof, recorded in Book 9 of Plats, page 13, records of Bonner County, Idaho.

# Parcel 147

Lot 2, Block 1 of GOLDEN TEE ESTATES 7<sup>TH</sup> ADDITION, according to the plat thereof, recorded in Book 9 of Plats, page 13, records of Bonner County, Idaho.

### Parcel 148

Lot 1, Block 2 of GOLDEN TEE ESTATES 7<sup>TH</sup> ADDITION, according to the plat thereof, recorded in Book 9 of Plats, page 13, records of Bonner County, Idaho.

### Parcel 149

Lot 2, Block 2 of GOLDEN TEE ESTATES 7<sup>TH</sup> ADDITION, according to the plat thereof, recorded in Book 9 of Plats, page 13, records of Bonner County, Idaho.

# Parcel 150

Lot 4, Block 2 of GOLDEN TEE ESTATES 7<sup>TH</sup> ADDITION, according to the plat thereof, recorded in Book 9 of Plats, page 13, records of Bonner County, Idaho.

# Parcel 151

Lot 6, Block 2 of GOLDEN TEE ESTATES  $7^{TH}$  ADDITION, according to the plat thereof, recorded in Book 9 of Plats, page 13, records of Bonner County, Idaho.

# Parcel 152

Lot 5, Block 2 of GOLDEN TEE ESTATES 7<sup>TH</sup> ADDITION, according to the plat thereof, recorded in Book 9 of Plats, page 13, records of Bonner County, Idaho.

Lot 8, Block 2 of GOLDEN TEE ESTATES 7<sup>TH</sup> ADDITION, according to the plat thereof, recorded in Book 9 of Plats, page 13, records of Bonner County, Idaho.

# Parcel 154

Lot 9, Block 2 of GOLDEN TEE ESTATES 7<sup>TH</sup> ADDITION, according to the plat thereof, recorded in Book 9 of Plats, page 13, records of Bonner County, Idaho.

### Parcel 155

Lot 7, Block 1 of GOLDEN TEE ESTATES 7<sup>TH</sup> ADDITION, according to the plat thereof, recorded in Book 9 of Plats, page 13, records of Bonner County, Idaho.

# Parcel 156

Lot 5, Block 1 of GOLDEN TEE ESTATES 7<sup>TH</sup> ADDITION, according to the plat thereof, recorded in Book 9 of Plats, page 13, records of Bonner County, Idaho.

# Parcel 157

Lot 6, Block 1 of GOLDEN TEE ESTATES 7<sup>TH</sup> ADDITION, according to the plat thereof, recorded in Book 9 of Plats, page 13, records of Bonner County, Idaho.

# Parcel 158

Lot 3, Block 1 of GOLDEN TEE ESTATES 7<sup>TH</sup> ADDITION, according to the plat thereof, recorded in Book 9 of Plats, page 13, records of Bonner County, Idaho.

# Parcel 159

### Tract 1

Block 5A of REPLAT OF GOLDEN TEE ESTATES AND GOLDEN TEE ESTATES 1<sup>ST</sup> ADDITION AND UNPLATTED LAND, according to the plat thereof, recorded in Book 8 of Plats, page 77, records of Bonner County, Idaho.

# Tract 2

Lot 3A, Block 12 of REPLAT OF GOLDEN TEE ESTATES AND GOLDEN TEE ESTATES 1<sup>ST</sup> ADDITION AND UNPLATTED LAND, according to the plat thereof, recorded in Book 8 of Plats, page 77, records of Bonner County, Idaho.

# Tract 3

Lot 1A, Block 15 of A REPLAT OF BLOCKS 15 AND 16 OF THE REPLAT OF GOLDEN TEE ESTATES & GOLDEN TEE ESTATES 1<sup>ST</sup> ADDITION AND UNPLATTED LAND, according to the plat thereof, recorded in Book 9 of Plats, page 5, records of Bonner County, Idaho.

### Tract 4

Block 16A of A REPLAT OF BLOCKS 15 AND 16 OF THE REPLAT OF GOLDEN TEE ESTATES & GOLDEN TEE ESTATES 1<sup>ST</sup> ADDITION AND UNPLATTED LAND, according to the plat thereof, recorded in Book 9 of Plats, page 5, records of Bonner County, Idaho.

#### Tract 5

Lot 1A, Block 12 of REPLAT OF GOLDEN TEE ESTATES AND GOLDEN TEE ESTATES 1st ADDITION AND UNPLATTED LAND, according to the plat thereof, recorded in Book 8 of Plats, page 77, records of Bonner County, Idaho.

# Tract 6

Lot 1A, Block 11 of REPLAT OF GOLDEN TEE ESTATES AND GOLDEN TEE ESTATES 1<sup>ST</sup> ADDITION AND UNPLATTED LAND, according to the plat thereof, recorded in Book 8 of Plats, page 77, records of Bonner County, Idaho.

#### Tract 7

Lot 2A, Block 12 of REPLAT OF GOLDEN TEE ESTATES AND GOLDEN TEE ESTATES 1<sup>ST</sup> ADDITION AND UNPLATTED LAND, according to the plat thereof, recorded in Book 8 of Plats, page 77, records of Bonner County, Idaho.

### Tract 8

Lot 2A, Block 15 of A REPLAT OF BLOCKS 15 AND 16 OF THE REPLAT OF GOLDEN TEE ESTATES & GOLDEN TEE ESTATES 1<sup>ST</sup> ADDITION AND UNPLATTED LAND, according to the plat thereof, recorded in Book 9 of Plats, page 5, records of Bonner County, Idaho.

### Tract 9

Lot 1, Block 14A of REPLAT OF GOLDEN TEE ESTATES AND GOLDEN TEE ESTATES 1<sup>ST</sup> ADDITION AND UNPLATTED LAND, according to the plat thereof, recorded in Book 8 of Plats, page 77, records of Bonner County, Idaho.

# Tract 10

Lot 1, Block 17 of REPLAT OF GOLDEN TEE ESTATES AND GOLDEN TEE ESTATES 1<sup>ST</sup> ADDITION AND UNPLATTED LAND, according to the plat thereof, recorded in Book 8 of Plats, page 77, records of Bonner County, Idaho.

# Tract 11

Block 18 of REPLAT OF GOLDEN TEE ESTATES AND GOLDEN TEE ESTATES 1<sup>ST</sup> ADDITION AND UNPLATTED LAND, according to the plat thereof, recorded in Book 8 of Plats, page 77, records of Bonner County, Idaho.

# Tract 12

All that portion of the Southeast Quarter in Section 36, Township 58 North, Range 1 West, Boise Meridian, Bonner County, Idaho, lying South of State Highway 200 and lying Easterly of Lot 1, Block 17 of REPLAT OF GOLDEN TEE ESTATES AND GOLDEN TEE ESTATES 1<sup>ST</sup> ADDITION AND UNPLATTED LAND, according to the plat thereof, recorded in Book 8 of Plats, page 77, records of Bonner County, Idaho.

# LESS the following described property:

A tract of land in the Southeast quarter of Section 36, Township 58 North, Range 1 West of the Boise Meridian, Bonner County, Idaho, being that property described in Instrument No. 92981, records of Bonner County, Idaho and more particularly described as follows:

Commencing at the Southeast corner of said Section 36; Thence along the East line of Section 36, North 00° 08' 06" East, 460.00 feet; Thence perpendicular to the East line of the Section, North 89° 51' 54" West, 568.00 feet to the true point of beginning; Thence South 47° 08' 06" West, 250.00 feet; Thence South 42° 51' 54" East, 348.50 feet; Thence North 47° 48' 06" East, 250.00 feet; Thence North 42° 51' 54" West, 348.50 feet to the true point of beginning.

Judgment - EXHIBIT C | 21 I/1547,201/PLDAPost-TrialVudgment - Exhibit C 160610.doex

#### Tract i

Alpenrose Lane and that portion of North Idaho Club Drive as shown on the plat of REPLAT OF GOLDEN TEE ESTATES AND GOLDEN TEE ESTATES 1<sup>ST</sup> ADDITION AND UNPLATTED LAND, according to the plat thereof, recorded in Book 8 of Plats, page 77, records of Bonner County, Idaho, lying within Section 36, Township 58 North Range 1 West of the Boise Meridian, Bonner County, Idaho and said North Idaho Club Drive as shown on GOLDEN TEE ESTATES 8TH ADDITION, according to the plat thereof, recorded in Book 9 of Plats, page 7, records of Bonner County, Idaho.

#### Tract 2

Golden Tee Drive, now Gracie Lane, as shown on the plat of GOLDEN TEE ESTATES 1<sup>ST</sup> ADDITION PLANNED UNIT DEVELOPMENT (PHASE TWO), according to the plat thereof, recorded in Book 6 of Plats, Page 114, records of Bonner County, Idaho.

#### Tract 3

That portion of Jim Brown Way as shown on the plat of REPLAT OF GOLDEN TEE ESTATES AND GOLDEN TEE ESTATES 1<sup>ST</sup> ADDITION AND UNPLATTED LAND, according to the plat thereof, recorded in Book 8 of Plats, page 77, records of Bonner County, Idaho, lying within Section 36, Township 58 North Range 1 West of the Boise Meridian, Bonner County, Idaho.

### Tract 4

That portion of Jim Brown Way as shown on the plat of GOLDEN TEE ESTATES 1<sup>ST</sup> ADDITION PLANNED UNIT DEVELOPMENT (PHASE TWO), according to the plat thereof, recorded in Book 6 of Plats, Page 114, records of Bonner County, Idaho, excepting any portion lying with REPLAT OF GOLDEN TEE ESTATES AND GOLDEN TEE ESTATES 1<sup>ST</sup> ADDITION AND UNPLATTED LAND, according to the plat thereof, recorded in Book 8 of Plats, page 77, records of Bonner County, Idaho, being between the Easterly extensions of the North boundary of Lot 2, Block 6 and the South boundary of Lot 3, Block 7 of said GOLDEN TEE ESTATES 1<sup>ST</sup> ADDITION PLANNED UNIT DEVELOPMENT (PHASE TWO).

### Tract 5

The parcel labelled Road Lot named South Idaho Club Drive lying between Lot 1, Block 17 and Block 18 of REPLAT OF GOLDEN TEE ESTATES AND GOLDEN TEE ESTATES 1<sup>ST</sup> ADDITION AND UNPLATTED LAND, according to the plat thereof, recorded in Book 8 of Plats, page 77, records of Bonner County, Idaho, lying South of State Highway 200.

### Tract 6

The private roads named South Idaho Club Drive and Wildflower Way shown on GOLDEN TEE ESTATES 2<sup>nd</sup> ADDITION, according to the plat thereof, recorded in Book 8 of Plats, page 79, records of Bonner County, Idaho.

### Tract 7

The private roads named South Idaho Club Drive, Whitecloud Drive, Nighthawk Lane, Trappers Loop, Pickeroon Lane, Timber Grove Lane and Green Monarch Lane as shown on GOLDEN TEE ESTATES 3<sup>rd</sup> ADDITION, according to the plat thereof, recorded in Book 8 of Plats, page 78, records of Bonner County, Idaho.

### Tract 8

The private roads named Green Monarch Lane, Wildridge Way, Brightwater Lane and North Star Lane as shown on GOLDEN TEE ESTATES 4<sup>TH</sup> ADDITION, according to the plat thereof, recorded in Book 8 of Plats, page 80, records of Bonner County, Idaho and Forest Highland Drive as shown on GOLDEN TEE ESTATES 7<sup>TH</sup> ADDITION, according to the plat thereof, recorded in Book 9 of Plats, page 13, records of Bonner County, Idaho.

# Tract 9

The private roads named South Idaho Club Drive as shown on GOLDEN TEE ESTATES 5<sup>TB</sup> ADDITION, according to the plat thereof, recorded in Book 8 of Plats, page 81, records of Bonner County, Idaho.

Judgment - EXHIBIT C | 22 I:\1547.201\PLD\Post-TrialVudgment - Exhibit C 160610.docx

# Tract 10

The private roads named South Idaho Club Drive, Greatwater Circle and Lunch Peak Lane as shown on GOLDEN TEE ESTATES 6<sup>TH</sup> ADDITION, according to the plat thereof, recorded in Book 8 of Plats, page 82, records of Bonner County, Idaho.

### Tract 11

The private roads named Hidden Lakes Drive, Waterdance Way, Oxbow Road and Clubhouse Way as shown and described on REPLAT OF GOLDEN TEE ESTATES AND GOLDEN TEE ESTATES 1<sup>ST</sup> ADDITION AND UNPLATTED LAND, according to the plat thereof, recorded in Book 8 of Plats, page 77, records of Bonner County, Idaho, and including those portions of Clubhouse Way, which is named Hidden Lakes Drive, above, and Clubhouse Lane, which is named Clubhouse Way, first above, on GOLDEN TEE ESTATES 1<sup>ST</sup> ADDITION PLANNED UNIT DEVELOPMENT (PHASE TWO), according to the plat thereof, recorded in Book 6 of Plats, Page 114, records of Bonner County, Idaho, which may be or may not be described and included on REPLAT OF GOLDEN TEE ESTATES AND GOLDEN TEE ESTATES 1<sup>ST</sup> ADDITION AND UNPLATTED LAND, according to the plat thereof, recorded in Book 8 of Plats, page 77, records of Bonner County, Idaho.

# EXHIBIT D TO JUDGMENT

# PROPERTY SECURED BY THE JV, L.L.C. MORTGAGE

# Parcel 1

Lot 2, Block 17 of REPLAT OF GOLDEN TEE ESTATES AND GOLDEN TEE ESTATES 1<sup>ST</sup> ADDITION AND UNPLATTED LAND, according to the plat thereof, recorded in Book 8 of Plats, page 77, records of Bonner County, Idaho.

# Parcel 2

## Tract 1

Lot 10, Block 2 of GOLDEN TEE ESTATES 2nd ADDITION, according to the plat thereof, recorded in Book 8 of Plats, page 79, records of Bonner County, Idaho.

## Tract 2

Lot 1, Block 1 of GOLDEN TEE ESTATES 3rd ADDITION, according to the plat thereof, recorded in Book 8 of Plats, page 78, records of Bonner County, Idaho.

## Tract 3

Lot 7, Block 5 of GOLDEN TEE ESTATES 4TH ADDITION, according to the plat thereof, recorded in Book 8 of Plats, page 80, records of Bonner County, Idaho.

# Parcel 41

Lot 12, Block 4 of GOLDEN TEE ESTATES 3rd ADDITION, according to the plat thereof, recorded in Book 8 of Plats, page 78, records of Bonner County, Idaho.

# Parcel 42

Lot 11, Block 4 of GOLDEN TEE ESTATES 3rd ADDITION, according to the plat thereof, recorded in Book 8 of Plats, page 78, records of Bonner County, Idaho.

# Parcel 43

Lot 9, Block 4 of GOLDEN TEE ESTATES 3rd ADDITION, according to the plat thereof, recorded in Book 8 of Plats, page 78, records of Bonner County, Idaho.

# Parcel 44

Lot 8, Block 4 of GOLDEN TEE ESTATES 3rd ADDITION, according to the plat thereof, recorded in Book 8 of Plats, page 78, records of Bonner County, Idaho.

## Parcel 45

Lot 7, Block 4 of GOLDEN TEE ESTATES 3rd ADDITION, according to the plat thereof, recorded in Book 8 of Plats, page 78, records of Bonner County, Idaho.

Judgment - EXHIBIT D | 1 E\LS47 201\PLD\Past-Trial\Judgment - Exhibit D 160712.doex

Lot 6, Block 4 of GOLDEN TEE ESTATES 3rd ADDITION, according to the plat thereof, recorded in Book 8 of Plats, page 78, records of Bonner County, Idaho.

## Parcel 47

Lot 5, Block 4 of GOLDEN TEE ESTATES 3rd ADDITION, according to the plat thereof, recorded in Book 8 of Plats, page 78, records of Bonner County, Idaho.

## Parcel 48

Lot 4, Block 4 of GOLDEN TEE ESTATES 3rd ADDITION, according to the plat thereof, recorded in Book 8 of Plats, page 78, records of Bonner County, Idaho.

# Parcel 49

Lot 3, Block 4 of GOLDEN TEE ESTATES 3rd ADDITION, according to the plat thereof, recorded in Book 8 of Plats, page 78, records of Bonner County, Idaho.

#### Parcel 50

Lot 2, Block 4 of GOLDEN TEE ESTATES 3rd ADDITION, according to the plat thereof, recorded in Book 8 of Plats, page 78, records of Bonner County, Idaho.

# Parcel 51

Lot 1, Block 4 of GOLDEN TEE ESTATES 3rd ADDITION, according to the plat thereof, recorded in Book 8 of Plats, page 78, records of Bonner County, (daho.

## Parcel 52

Lot 14, Block 1 of GOLDEN TEE ESTATES 3rd ADDITION, according to the plat thereof, recorded in Book 8 of Plats, page 78, records of Bonner County, Idaho.

# Parcel 53

Lot 13, Block 1 of GOLDEN TEE ESTATES 3rd ADDITION, according to the plat thereof, recorded in Book 8 of Plats, page 78, records of Bonner County, Idaho.

# Parcel 54

Lot 12, Block 1 of GOLDEN TEE ESTATES 3rd ADDITION, according to the plat thereof, recorded in Book 8 of Plats, page 78, records of Bonner County, Idaho.

# Parcel 55

Lot 11, Block 1 of GOLDEN TEE ESTATES 3rd ADDITION, according to the plat thereof, recorded in Book 8 of Plats, page 78, records of Bonner County, Idaho.

Judgment - EXHIBIT D | 2 [\1547.201\PLD\Post-Trial\Judgment - Exhibit D 160712.doox

Lot 10, Block 1 of GOLDEN TEE ESTATES 3rd ADDITION, according to the plat thereof, recorded in Book 8 of Plats, page 78, records of Bonner County, Idaho.

# Parcel 57

Lot 9, Block 1 of GOLDEN TEE ESTATES 3rd ADDITION, according to the plat thereof, recorded in Book 8 of Plats, page 78, records of Bonner County, Idaho.

## Parcel 58

Lot 8, Block 1 of GOLDEN TEE ESTATES 3rd ADDITION, according to the plat thereof, recorded in Book 8 of Plats, page 78, records of Bonner County, Idaho.

# Parcel 59

Lot 7, Block 1 of GOLDEN TEE ESTATES 3rd ADDITION, according to the plat thereof, recorded in Book 8 of Plats, page 78, records of Bonner County, Idaho.

## Parcel 60

Lot 8, Block 3 of GOLDEN TEE ESTATES 3rd ADDITION, according to the plat thereof, recorded in Book 8 of Plats, page 78, records of Bonner County, Idaho.

## Parcel 61

Lot 7, Block 3 of GOLDEN TEE ESTATES 3rd ADDITION, according to the plat thereof, recorded in Book 8 of Plats, page 78, records of Bonner County, Idaho.

## Parcel 62

Lot 6, Block 3 of GOLDEN TEE ESTATES 3rd ADDITION, according to the plat thereof, recorded in Book 8 of Plats, page 78, records of Bonner County, Idaho.

# Parcel 63

Lot 5, Block 3 of GOLDEN TEE ESTATES 3rd ADDITION, according to the plat thereof, recorded in Book 8 of Plats, page 78, records of Bonner County, Idaho.

# Parcel 64

Lot 4, Block 3 of GOLDEN TEE ESTATES 3rd ADDITION, according to the plat thereof, recorded in Book 8 of Plats, page 78, records of Bonner County, Idaho.

## Parcel 65

Lot 3, Block 3 of GOLDEN THE ESTATES 3rd ADDITION, according to the plat thereof, recorded in Book 8 of Plats, page 78, records of Bonner County, Idaho.

Lot 2, Block 3 of GOLDEN TEE ESTATES 3rd ADDITION, according to the plat thereof, recorded in Book 8 of Plats, page 78, records of Bonner County, Idaho.

## Parcel 67

Lot 1, Block 3 of GOLDEN TEE ESTATES 3rd ADDITION, according to the plat thereof, recorded in Book 8 of Plats, page 78, records of Bonner County, Idaho.

## Parcel 68

All that portion of Government Lots 2, 3, 4, 5, 6, 7 8 and 9; the Southwest Quarter of the Northeast Quarter; and the South half of the Northwest quarter of Section 2, Township 57 North, Range 1 West of the Boise Meridian, Bonner County, Idaho, lying South of State Highway No. 200 and lying North and East of the Northern Pacific Railroad (now Montana Rail Link) right of way.

LESS that portion of Section 2, Township 57 North, Range 1 West of the Boise Meridian, Bonner County, Idaho, being that property described in Instrument No. 592059 and more particularly described as follows:

Beginning at a right of way monument on the South right of way of State Highway No. 200, from which the Northwest corner of said Section 2 bears North 25° 54' 43" West, 798.00 feet (record = North 26° 28' 08" West, 798.11 feet; Thence along the South right of way of the Highway, North 68° 35' 39" East, 266.10 feet; Thence continuing along the Highway right of way, on a curve to the left (radial bearing = North 14° 03' 28" West) having a central angle of 00° 08' 55" and a radius of 5799.58 feet for an arc distance of 15.03 feet (chord = North 75° 52' 05" East, 15.03 feet - total distance along right of way from point of beginning

281.13 feet - record = 281.13 feet); Thence leaving said right of way South 00° 04' 10" West, 725.53 feet; Thence North 89° 14' 40" West, 330.00 feet; Thence North 00° 03' 26" West 607.20 feet, to the Southerly right of way of State Highway No. 200; Thence along said right of way North 79° 11' 55" East, 70.38 feet to the true point of beginning.

EXCEPTING therefrom all of the above described properties, any portion lying within the bounds of the following plats:

Replat of Golden Tee Estates and Golden Tee Estates 1st Addition and Unplatted land, recorded in Book 8 of Plats, Page 77.

Golden Tee Estates 2nd Addition, recorded in Book 8 of Plats, Page 79,

Golden Tee Estates 3rd Addition, recorded in Book 8 of Plats, Page 78,

Golden Tee Estates 4th Addition, recorded in Book 8 of Plats, Page 80,

Golden Tee Estates 5th Addition, recorded in Book 8 of Plats, Page 81, and

Golden Tee Estates 7th Addition, recorded in Book 9 of Plats, Page 13, all in the records of

Bonner County, Idaho.

# Parcel 69

All that portion of Government Lot 4 in Section 31, Township 58 North, Range 1 East, Boise Meridian, Bonner County, Idaho, lying South of State Highway 200.

That portion of Government Lots 5, 6, 9, and 10; the Southeast quarter of the Northwest quarter; and the East half of the Southwest quarter; all in Section 6, Township 57 North, Range 1 East of the Boise Meridian, Bonner County, Idaho lying East GOLDEN TEE ESTATES 4<sup>TH</sup> ADDITION, according to the plat thereof, recorded in Book 8 of Plats, page 80, records of Bonner County, Idaho, East of GOLDEN TEE ESTATES 5<sup>TH</sup> ADDITION, according to the plat thereof, recorded in Book 8 of Plats, page 81, records of Bonner County, Idaho, North of GOLDEN TEE ESTATES 7<sup>TH</sup> ADDITION, according to the plat thereof, recorded in Book 9 of Plats, page 13, records of Bonner County, Idaho and North of GOLDEN TEE ESTATES 6<sup>TH</sup> ADDITION, according to the plat thereof, recorded in Book 8 of Plats, page 82, records of Bonner County, Idaho.

LESS that property described in Instrument No. 22533, records of Bonner County, Idaho, and described as follows: Beginning at the North quarter corner of said Section 6, Township 57 North, Range 1 East of the Boise Meridian, Bonner County, Idaho; Thence South 1669.70 feet to Pack River and the True Point of Beginning; Thence South 66° 47° West, 203 feet; Thence South 69° 54' West 165.3 feet; Thence South 79° 56' West, 242.5 feet; Thence South 01° 11' East, 146 feet; Thence South 25° 18' East, 118.20 feet; Thence South 54° 29' East, 137.2 feet; Thence South 68° 10' East, 267.1 feet; Thence North 535.6 feet to a point 1669.7 feet South of the North quarter corner of Section 6.

LESS a tract of land in Government Lot 6 and the Southeast quarter of the Northwest quarter of Section 6, Township 57 North, Range 1 East of the Boise Meridian, Bonner County, Idaho, being that property identified as Tract No. Q-1755-2 in Instrument No. 42975 and more particularly described as follows:

Beginning at a point on the Southerly right of way of State Highway No. 200 which is South 55° 03' 21" East, 2460.29 feet from the Northwest corner of said Section 6 (record South 55° 14° East, 2451.3); Thence South 14° 53°00" East, 223.22 feet (record); Thence South 04° 43' 00" East, 640.00 feet (record); Thence South 30° 48' 00" East, 430.00 feet (record); Thence South 30° 28' 00" East, 387.49 feet (record = 500 feet plus or minus) to the East line of the Southeast quarter of the Northwest quarter of said Section 6.

TOGETHER WITH any portion of the Old Highway right of way abandonment described in that certain Quitclaim Deed, executed by the State of Idaho. As Instrument No.696025 and recorded on January 11, 2006, lying within the bounds of the above described property.

## Parcel 71

That portion of Government Lots 10 and 11; and the East half of the Southwest quarter; all in Section 6, Township 57 North, Range 1 East of the Boise Meridian, Bonner County, Idaho lying South of GOLDEN TEE ESTATES 5<sup>TH</sup> ADDITION, according to the plat thereof, recorded in Book 8 of Plats, page 81, records of Bonner County, Idaho, South of GOLDEN TEE ESTATES 7<sup>TH</sup> ADDITION, according to the plat thereof, recorded in Book 9 of Plats, page 13, records of Bonner County, Idaho and South of GOLDEN TEE ESTATES 6<sup>TH</sup> ADDITION, according to the plat thereof, recorded in Book 8 of Plats, page 82, records of Bonner County, Idaho.

## Parcel 72

Lot 2, Block 2 of GOLDEN TEE ESTATES 2<sup>nd</sup> ADDITION, according to the plat thereof, recorded in Book 8 of Plats, page 79, records of Bonner County, Idaho.

# Parcel 73

Lot 3, Block 2 of GOLDEN TEE ESTATES 2<sup>nd</sup> ADDITION, according to the plat thereof, recorded in Book 8 of Plats, page 79, records of Bonner County, Idaho.

Judgment - EXHIBIT D | 5 INS47.201\PLD\Post-Trial\undgment - Exhibit D 160712 docx

١

Lot 5, Block 2 of GOLDEN TEE ESTATES 2<sup>nd</sup> ADDITION, according to the plat thereof, recorded in Book 8 of Plats, page 79, records of Bonner County, Idaho.

## Parcel 75

Lot 8, Block 2 of GOLDEN TEE ESTATES 2<sup>nd</sup> ADDITION, according to the plat thereof, recorded in Book 8 of Plats, page 79, records of Bonner County, Idaho.

## Parcel 76

Lot 8, Block 1 of GOLDEN TEE ESTATES 2<sup>nd</sup> ADDITION, according to the plat thereof, recorded in Book 8 of Plats, page 79, records of Bonner County, Idaho.

# Parcel 77

Lot 7, Block 1 of GOLDEN TEE ESTATES 2<sup>nd</sup> ADDITION, according to the plat thereof, recorded in Book 8 of Plats, page 79, records of Bonner County, Idaho.

#### Parcel 78

Lot 6, Block 1 of GOLDEN TEE ESTATES 2<sup>nd</sup> ADDITION, according to the plat thereof, recorded in Book 8 of Plats, page 79, records of Bonner County, Idaho.

## Parcel 79

Lot 5, Block 1 of GOLDEN TEE ESTATES 2<sup>nd</sup> ADDITION, according to the plat thereof, recorded in Book 8 of Plats, page 79, records of Bonner County, Idaho.

# Parcel 80

Lot 4, Block 1 of GOLDEN TEE ESTATES 2<sup>nd</sup> ADDITION, according to the plat thereof, recorded in Book 8 of Plats, page 79, records of Bonner County, Idaho.

# Parcel 81

Lot 2, Block 1 of GOLDEN TEE ESTATES 2<sup>nd</sup> ADDITION, according to the plat thereof, recorded in Book 8 of Plats, page 79, records of Bonner County, Idaho.

## Parcel 82

Lot 1, Block 1 of GOLDEN TEE ESTATES 2<sup>nd</sup> ADDITION, according to the plat thereof, recorded in Book 8 of Plats, page 79, records of Bonner County, Idaho.

# Parcel 83

Lot 9, Block 1 of GOLDEN TEE ESTATES 2<sup>nd</sup> ADDITION, according to the plat thereof, recorded in Book 8 of Plats, page 79, records of Bonner County, Idaho.

Lot 9, Block 2 of GOLDEN TEE ESTATES 2<sup>nd</sup> ADDITION, according to the plat thereof, recorded in Book 8 of Plats, page 79, records of Bonner County, Idaho.

# Parcel 85

Lot 1, Block 2 of GOLDEN TEE ESTATES 3<sup>rd</sup> ADDITION, according to the plat thereof, recorded in Book 8 of Plats, page 78, records of Bonner County, Idaho.

# Parcel 86

Lot 5, Block 1 of GOLDEN TEE ESTATES 3<sup>rd</sup> ADDITION, according to the plat thereof, recorded in Book 8 of Plats, page 78, records of Bonner County, Idaho.

## Parcel 87

Lot 10, Block 7 of GOLDEN TEE ESTATES 3rd ADDITION, according to the plat thereof, recorded in Book 8 of Plats, page 78, records of Bonner County, Idaho.

## Parcel 88

Lot 1, Block 8 of GOLDEN TEE ESTATES 3<sup>rd</sup> ADDITION, according to the plat thereof, recorded in Book 8 of Plats, page 78, records of Bonner County, Idaho.

# Parcel 89

Lot 4, Block 8 of GOLDEN TEE ESTATES 3rd ADDITION, according to the plat thereof, recorded in Book 8 of Plats, page 78, records of Bonner County, Idaho.

## Parcel 90

Lot 2, Block 8 of GOLDEN TEE ESTATES 3<sup>rd</sup> ADDITION, according to the plat thereof, recorded in Book 8 of Plats, page 78, records of Bonner County, Idaho.

# Parcel 91

Lot 5, Block 8 of GOLDEN TEE ESTATES 3<sup>rd</sup> ADDITION, according to the plat thereof, recorded in Book 8 of Plats, page 78, records of Bonner County, Idaho.

# Parcel 92

Lot 6, Block 8 of GOLDEN TEE ESTATES 3<sup>rd</sup> ADDITION, according to the plat thereof, recorded in Book 8 of Plats, page 78, records of Bonner County, Idaho.

# Parcel 93

Lot 6, Block 7 of GOLDEN TEE ESTATES 3rd ADDITION, according to the plat thereof, recorded in Book 8 of Plats, page 78, records of Bonner County, Idaho.

Lot 2, Block 5 of GOLDEN TEE ESTATES 3<sup>rd</sup> ADDITION, according to the plat thereof, recorded in Book 8 of Plats, page 78, records of Bonner County, Idaho.

## Parcel 95

Lot 1, Block 5 of GOLDEN TEE ESTATES 3rd ADDITION, according to the plat thereof, recorded in Book 8 of Plats, page 78, records of Bonner County, Idaho.

# Parcel 96

Lot 10, Block 4 of GOLDEN TEE ESTATES 3<sup>rd</sup> ADDITION, according to the plat thereof, recorded in Book 8 of Plats, page 78, records of Bonner County, Idaho.

## Parcel 97

Lot 17, Block 1 of GOLDEN TEE ESTATES 3<sup>rd</sup> ADDITION, according to the plat thereof, recorded in Book 8 of Plats, page 78, records of Bonner County, Idaho.

## Parcel 98

Lot 16, Block 1 of GOLDEN TEE ESTATES 3<sup>rd</sup> ADDITION, according to the plat thereof, recorded in Book 8 of Plats, page 78, records of Bonner County, Idaho.

# Parcel 99

Lot 4, Block 6 of GOLDEN TEE ESTATES 3<sup>rd</sup> ADDITION, according to the plat thereof, recorded in Book 8 of Plats, page 78, records of Bonner County, Idaho.

# Parcel 100

Lot 3, Block 6 of GOLDEN TEE ESTATES 3<sup>rd</sup> ADDITION, according to the plat thereof, recorded in Book 8 of Plats, page 78, records of Bonner County, Idaho.

# Parcel 101

Lot 15, Block 1 of GOLDEN TEE ESTATES 3<sup>rd</sup> ADDITION, according to the plat thereof, recorded in Book 8 of Plats, page 78, records of Bonner County, Idaho.

# Parcel 102

Lot 6, Block 10 of GOLDEN TEE ESTATES 3<sup>rd</sup> ADDITION, according to the plat thereof, recorded in Book 8 of Plats, page 78, records of Bonner County, Idaho.

# Parcel 103

Lot 10, Block 10 of GOLDEN TEE ESTATES 3rd ADDITION, according to the plat thereof, recorded in Book 8 of Plats, page 78, records of Bonner County, Idaho.

Lot 2, Block 11 of GOLDEN TEE ESTATES 3<sup>rd</sup> ADDITION, according to the plat thereof, recorded in Book 8 of Plats, page 78, records of Bonner County, Idaho.

## Parcel 105

Lot 3, Block 9 of GOLDEN TEE ESTATES 3<sup>rd</sup> ADDITION, according to the plat thereof, recorded in Book 8 of Plats, page 78, records of Bonner County, Idaho.

# Parcel 106

Lot 8, Block 5 of GOLDEN TEE ESTATES 3rd ADDITION, according to the plat thereof, recorded in Book 8 of Plats, page 78, records of Bonner County, Idaho.

#### Parcel 107

Lot 6, Block 1 of GOLDEN TEE ESTATES 3<sup>rd</sup> ADDITION, according to the plat thereof, recorded in Book 8 of Plats, page 78, records of Bonner County, Idaho.

## Parcel 108

Lot 5, Block 9 of GOLDEN TEE ESTATES 3rd ADDITION, according to the plat thereof, recorded in Book 8 of Plats, page 78, records of Bonner County, Idaho.

## Parcel 109

Lot 10, Block 9 of GOLDEN TEE ESTATES 3<sup>rd</sup> ADDITION, according to the plat thereof, recorded in Book 8 of Plats, page 78, records of Bonner County, Idaho.

# Parcel 110

Lot 6, Block 1 of GOLDEN TEE ESTATES 4<sup>TH</sup> ADDITION, according to the plat thereof, recorded in Book 8 of Plats, page 80, records of Bonner County, Idaho.

# Parcel 111

Lot 1, Block 5 of GOLDEN TEE ESTATES 4<sup>TH</sup> ADDITION, according to the plat thereof, recorded in Book 8 of Plats, page 80, records of Bonner County, Idaho.

# Parcel 112

Lot 5, Block 5 of GOLDEN TEE ESTATES 4<sup>TH</sup> ADDITION, according to the plat thereof, recorded in Book 8 of Plats, page 80, records of Bonner County, Idaho.

# Parcel 113

Lot 4, Block 4 of GOLDEN TEE ESTATES 4<sup>TH</sup> ADDITION, according to the plat thereof, recorded in Book 8 of Plats, page 80, records of Bonner County, Idaho.

Judgment - EXHIBIT D | 9 1:\1547.201\PLD\Post-TrialVudgment - Exhibit D 160712.docx

Lot 3, Block 4 of GOLDEN TEE ESTATES 4<sup>TH</sup> ADDITION, according to the plat thereof, recorded in Book 8 of Plats, page 80, records of Bonner County, Idaho.

## Parcel 115

Lot 6, Block 4 of GOLDEN TEE ESTATES 4<sup>TH</sup> ADDITION, according to the plat thereof, recorded in Book 8 of Plats, page 80, records of Bonner County, Idaho.

# Parcel 116

Lot 8, Block 4 of GOLDEN TEE ESTATES 4<sup>TH</sup> ADDITION, according to the plat thereof, recorded in Book 8 of Plats, page 80, records of Bonner County, Idaho.

## Parcel 117

Lot 9, Block 4 of GOLDEN TEE ESTATES 4<sup>TH</sup> ADDITION, according to the plat thereof, recorded in Book 8 of Plats, page 80, records of Bonner County, Idaho.

## Parcel 118

Lot 2, Block 4 of GOLDEN TEE ESTATES 4<sup>TH</sup> ADDITION, according to the plat thereof, recorded in Book 8 of Plats, page 80, records of Bonner County, Idaho.

#### Parcel 119

Lot 1, Block 4 of GOLDEN TEE ESTATES 4<sup>TH</sup> ADDITION, according to the plat thereof, recorded in Book 8 of Plats, page 80, records of Bonner County, Idaho.

# Parcel 120

Lot 1, Block 3 of GOLDEN TEE ESTATES 4<sup>TH</sup> ADDITION, according to the plat thereof, recorded in Book 8 of Plats, page 80, records of Bonner County, Idaho.

# Parcel 121

Lot 5, Block 2 of GOLDEN TEE ESTATES 4<sup>TH</sup> ADDITION, according to the plat thereof, recorded in Book 8 of Plats, page 80, records of Bonner County, Idaho.

# Parcel 122

Lot 1, Block 1 of GOLDEN TEE ESTATES 4<sup>TH</sup> ADDITION, according to the plat thereof, recorded in Book 8 of Plats, page 80, records of Bonner County, Idaho.

# Parcel 123

Lot 1, Block 1, GOLDEN TEE ESTATES 5<sup>TH</sup> ADDITION, according to the plat thereof, recorded in Book 8 of Plats, page 81, records of Bonner County, Idaho.

Lot 5, Block 1, GOLDEN TEE ESTATES 5<sup>TH</sup> ADDITION, according to the plat thereof, recorded in Book 8 of Plats, page 81, records of Bonner County, Idaho.

## Parcel 125

Lot 7, Block 1, GOLDEN TEE ESTATES 5<sup>TH</sup> ADDITION, according to the plat thereof, recorded in Book 8 of Plats, page 81, records of Bonner County, Idaho.

## Parcel 126

Lot 9, Block 1, GOLDEN TEE ESTATES 5TH ADDITION, according to the plat thereof, recorded in Book 8 of Plats, page 81, records of Bonner County, Idaho.

## Parcel 127

Lot 11, Block 2, GOLDEN TEE ESTATES 5<sup>TH</sup> ADDITION, according to the plat thereof, recorded in Book 8 of Plats, page 81, records of Bonner County, Idaho.

## Parcel 128

Lot 9, Block 2, GOLDEN TEE ESTATES 5<sup>TR</sup> ADDITION, according to the plat thereof, recorded in Book 8 of Plats, page 81, records of Bonner County, Idaho.

# Parcel 129

Lot 8, Block 2, GOLDEN TEE ESTATES 5<sup>TH</sup> ADDITION, according to the plat thereof, recorded in Book 8 of Plats, page 81, records of Bonner County, Idaho.

# Parcel 130

Lot 5, Block 2, GOLDEN TEE ESTATES 5<sup>TH</sup> ADDITION, according to the plat thereof, recorded in Book 8 of Plats, page 81, records of Bonner County, Idaho.

# Parcel 131

Lot 1, Block 2, GOLDEN TEE ESTATES 5<sup>TH</sup> ADDITION, according to the plat thereof, recorded in Book 8 of Plats, page 81, records of Bonner County, Idaho.

# Parcel 132

Lot 6, Block 1, GOLDEN TEE ESTATES 5<sup>TH</sup> ADDITION, according to the plat thereof, recorded in Book 8 of Plats, page 81, records of Bonner County, Idaho.

# Parcel 133

Lot 3, Block 2, GOLDEN TEE ESTATES 5<sup>TH</sup> ADDITION, according to the plat thereof, recorded in Book 8 of Plats, page 81, records of Bonner County, Idaho.

Judgment - EXHIBIT 0 | 11 (4.1347.201\PLD\Post-TrialVudgment - Exhibit D 1607(2.decx

Lot 4, Block 4 of GOLDEN TEE ESTATES 6<sup>TH</sup> ADDITION, according to the plat thereof, recorded in Book 8 of Plats, page 82, records of Bonner County, Idaho.

## Parcel 135

Lot 3, Block 4 of GOLDEN TEE ESTATES 6<sup>TH</sup> ADDITION, according to the plat thereof, recorded in Book 8 of Plats, page 82, records of Bonner County, Idaho.

## Parcel 136

Lot 2, Block 4 of GOLDEN TEE ESTATES 6<sup>TH</sup> ADDITION, according to the plat thereof, recorded in Book 8 of Plats, page 82, records of Bonner County, Idaho.

## Parcel 137

Lot 1, Block 3 of GOLDEN TEE ESTATES 6<sup>TH</sup> ADDITION, according to the plat thereof, recorded in Book 8 of Plats, page 82, records of Bonner County, Idaho.

#### Parcel 138

Lot 4, Block 2 of GOLDEN TEE ESTATES 6<sup>TH</sup> ADDITION, according to the plat thereof, recorded in Book 8 of Plats, page 82, records of Bonner County, Idaho.

# Parcel 139

Lot 3, Block 2 of GOLDEN TEE ESTATES 6<sup>TH</sup> ADDITION, according to the plat thereof, recorded in Book 8 of Plats, page 82, records of Bonner County, Idaho.

# Parcel 140

Lot 2, Block 2 of GOLDEN TEE ESTATES 6<sup>TH</sup> ADDITION, according to the plat thereof, recorded in Book 8 of Plats, page 82, records of Bonner County, Idaho.

# Parcel 141

Lot 5, Block 4 of GOLDEN TEE ESTATES 6<sup>TH</sup> ADDITION, according to the plat thereof, recorded in Book 8 of Plats, page 82, records of Bonner County, Idaho.

# Parcel 142

Lot 1, Block 4 of GOLDEN TEE ESTATES 6<sup>TH</sup> ADDITION, according to the plat thereof, recorded in Book 8 of Plats, page 82, records of Bonner County, Idaho.

# Parcel 143

Lot 5, Block 2 of GOLDEN TEE ESTATES 6<sup>TH</sup> ADDITION, according to the plat thereof, recorded in Book 8 of Plats, page 82, records of Bonner County, Idaho.

Lot 8, Block 1 of GOLDEN TEE ESTATES 6<sup>TH</sup> ADDITION, according to the plat thereof, recorded in Book 8 of Plats, page 82, records of Bonner County, Idaho.

# Parcel 145

Lot 2, Block 1 of GOLDEN TEE ESTATES 6<sup>TH</sup> ADDITION, according to the plat thereof, recorded in Book 8 of Plats, page 82, records of Bonner County, Idaho.

## Parcel 146

Lot 1, Block 1 of GOLDEN TEE ESTATES 7<sup>TH</sup> ADDITION, according to the plat thereof, recorded in Book 9 of Plats, page 13, records of Bonner County, Idaho.

# Parcel 147

Lot 2, Block 1 of GOLDEN TEE ESTATES 7<sup>TR</sup> ADDITION, according to the plat thereof, recorded in Book 9 of Plats, page 13, records of Bonner County, Idaho.

## Parcel 148

Lot 1, Block 2 of GOLDEN TEE ESTATES 7<sup>TH</sup> ADDITION, according to the plat thereof, recorded in Book 9 of Plats, page 13, records of Bonner County, Idaho.

## Parcel 149

Lot 2, Block 2 of GOLDEN TEE ESTATES 7<sup>TH</sup> ADDITION, according to the plat thereof, recorded in Book 9 of Plats, page 13, records of Bonner County, Idaho.

# Parcel 150

Lot 4, Block 2 of GOLDEN TEE ESTATES 7<sup>TH</sup> ADDITION, according to the plat thereof, recorded in Book 9 of Plats, page 13, records of Bonner County, Idaho.

# Parcel 151

Lot 6, Block 2 of GOLDEN TEE ESTATES 7<sup>TH</sup> ADDITION, according to the plat thereof, recorded in Book 9 of Plats, page 13, records of Bonner County, Idaho.

## Parcel 152

Lot 5, Block 2 of GOLDEN TEE ESTATES 7<sup>TH</sup> ADDITION, according to the plat thereof, recorded in Book 9 of Plats, page 13, records of Bonner County, Idaho.

# Parcel 153

Lot 8, Block 2 of GOLDEN TEE ESTATES 7<sup>TH</sup> ADDITION, according to the plat thereof, recorded in Book 9 of Plats, page 13, records of Bonner County, Idaho.

Judgment - EXHIBIT D | 13 Int 547 201 PLD Post-Trial Vudgment - Exhibit D 160712, docx

Lot 9, Block 2 of GOLDEN TEE ESTATES 7<sup>TH</sup> ADDITION, according to the plat thereof, recorded in Book 9 of Plats, page 13, records of Bonner County, Idaho.

## Parcel 155

Lot 7, Block 1 of GOLDEN TEE ESTATES 7<sup>TH</sup> ADDITION, according to the plat thereof, recorded in Book 9 of Plats, page 13, records of Bonner County, Idaho.

## Parcel 156

Lot 5, Block 1 of GOLDEN TEE ESTATES 7<sup>TH</sup> ADDITION, according to the plat thereof, recorded in Book 9 of Plats, page 13, records of Bonner County, Idaho.

## Parcel 157

Lot 6, Block 1 of GOLDEN TEE ESTATES 7<sup>TH</sup> ADDITION, according to the plat thereof, recorded in Book 9 of Plats, page 13, records of Bonner County, Idaho.

## Parcel 158

Lot 3, Block 1 of GOLDEN TEE ESTATES 7<sup>TH</sup> ADDITION, according to the plat thereof, recorded in Book 9 of Plats, page 13, records of Bonner County, Idaho.

## Parcel 159

## Tract 10

Lot 1, Block 17 of REPLAT OF GOLDEN TEE ESTATES AND GOLDEN TEE ESTATES 1<sup>ST</sup> ADDITION AND UNPLATTED LAND, according to the plat thereof, recorded in Book 8 of Plats, page 77, records of Bonner County, Idaho.

## Tract 11

Block 18 of REPLAT OF GOLDEN TEE ESTATES AND GOLDEN TEE ESTATES 1<sup>ST</sup> ADDITION AND UNPLATTED LAND, according to the plat thereof, recorded in Book 8 of Plats, page 77, records of Bonner County, Idaho.

# Tract 12

All that portion of the Southeast Quarter in Section 36, Township 58 North, Range 1 West, Boise Meridian, Bonner County, Idaho, lying South of State Highway 200 and lying Easterly of Lot 1, Block 17 of REPLAT OF GOLDEN TEE ESTATES AND GOLDEN TEE ESTATES 1<sup>ST</sup> ADDITION AND UNPLATTED LAND, according to the plat thereof, recorded in Book 8 of Plats, page 77, records of Bonner County, Idaho.

# LESS the following described property:

A tract of land in the Southeast quarter of Section 36, Township 58 North, Range 1 West of the Boise Meridian, Bonner County, Idaho, heing that property described in Instrument No. 92981, records of Bonner County, Idaho and more particularly described as follows:

Commencing at the Southeast corner of said Section 36; Thence along the East line of Section 36, North 00° 08' 06" East, 460.00 feet; Thence perpendicular to the East line of the Section, North 89° 51' 54" West, 568.00 feet to the true point of beginning; Thence South 47° 08' 06" West, 250.00 feet; Thence South 42° 51' 54" East, 348.50 feet; Thence North 47°48' 06" East, 250.00 feet; Thence North 42° 51' 54" West, 348.50 feet to the true point of beginning.

Judgment - EXHIBIT D | 14 L:\1547.201\PLD\Post-Trial\Uudgment - Exhibit D 160712.doex

## Tract 6

Lot 1, Block 2 of GOLDEN TEE ESTATES 2<sup>nd</sup> ADDITION, according to the plat thereof, recorded in Book 8 of Plats, page 79, records of Bonner County, Idaho.

#### Parcel 177

## Tract 5

The parcel labelled Road Lot named South Idaho Club Drive lying between Lot 1, Block 17 and Block 18 of REPLAT OF GOLDEN TEE ESTATES AND GOLDEN TEE ESTATES 1<sup>ST</sup> ADDITION AND UNPLATTED LAND, according to the plat thereof, recorded in Book 8 of Plats, page 77, records of Bonner County, Idaho, lying South of State Highway 200.

#### Tract 6

The private roads named South Idaho Club Drive and Wildflower Way shown on GOLDEN TEE ESTATES 2<sup>nd</sup> ADDITION, according to the plat thereof, recorded in Book 8 of Plats, page 79, records of Bonner County, Idaho.

#### Tract 7

The private roads named South Idaho Club Drive, Whitecloud Drive, Nighthawk Lane, Trappers Loop, Pickeroon Lane, Timber Grove Lane and Green Monarch Lane as shown on GOLDEN TEE ESTATES 3<sup>rd</sup> ADDITION, according to the plat thereof, recorded in Book 8 of Plats, page 78, records of Bonner County, Idaho.

## Tract 8

The private roads named Green Monarch Lane, Wildridge Way, Brightwater Lane and North Star Lane as shown on GOLDEN TEE ESTATES 4<sup>TH</sup> ADDITION, according to the plat thereof, recorded in Book 8 of Plats, page 80, records of Bonner County, Idaho and Forest Highland Drive as shown on GOLDEN TEE ESTATES 7<sup>TH</sup> ADDITION, according to the plat thereof, recorded in Book 9 of Plats, page 13, records of Bonner County, Idaho.

## Tract 9

The private roads named South Idaho Club Drive as shown on GOLDEN TEE ESTATES 5<sup>TH</sup> ADDITION, according to the plat thereof, recorded in Book 8 of Plats, page 81, records of Bonner County, Idaho.

# Tract 10

The private roads named South Idaho Club Drive, Greatwater Circle and Lunch Peak Lane as shown on GOLDEN TEE ESTATES 6<sup>TH</sup> ADDITION, according to the plat thereof, recorded in Book 8 of Plats, page 82, records of Bonner County, Idaho.

# Tract 11

The private roads named Hidden Lakes Drive, Waterdance Way, Oxbow Road and Clubhouse Way as shown and described on REPLAT OF GOLDEN TEE ESTATES AND GOLDEN TEE ESTATES 1<sup>ST</sup> ADDITION AND UNPLATTED LAND, according to the plat thereof, recorded in Book 8 of Plats, page 77, records of Bonner County, Idaho, and including those portions of Clubhouse Way, which is named Hidden Lakes Drive, above, and Clubhouse Lane, which is named Clubhouse Way, first above, on GOLDEN TEE ESTATES 1<sup>ST</sup> ADDITION PLANNED UNIT DEVELOPMENT (PHASE TWO), according to the plat thereof, recorded in Book 6 of Plats, Page 114, records of Bonner County, Idaho, which may be or may not be described and included on REPLAT OF GOLDEN TEE ESTATES AND GOLDEN TEE ESTATES 1<sup>ST</sup> ADDITION AND UNPLATTED LAND, according to the plat thereof, recorded in Book 8 of Plats, page 77, records of Bonner County, Idaho.

STATE OF IDAHO

BONNERCOUNT

County of Bonner

I, Michael W. Rosedale, Clerk of the District Court of the First Judicial District of the State of Idaho, in and for the County of Bonner, do hereby certify that the foregoing instrument is a true and correct copy of the original thereof new on file in this office, except as

reducted by law Witnessimy hand and seal of said Court on this

Judgment - EXHIBIT D | 15 1:\1547.201\PLD\Post-Trial\Undgment - Exhibit D 160712.doex